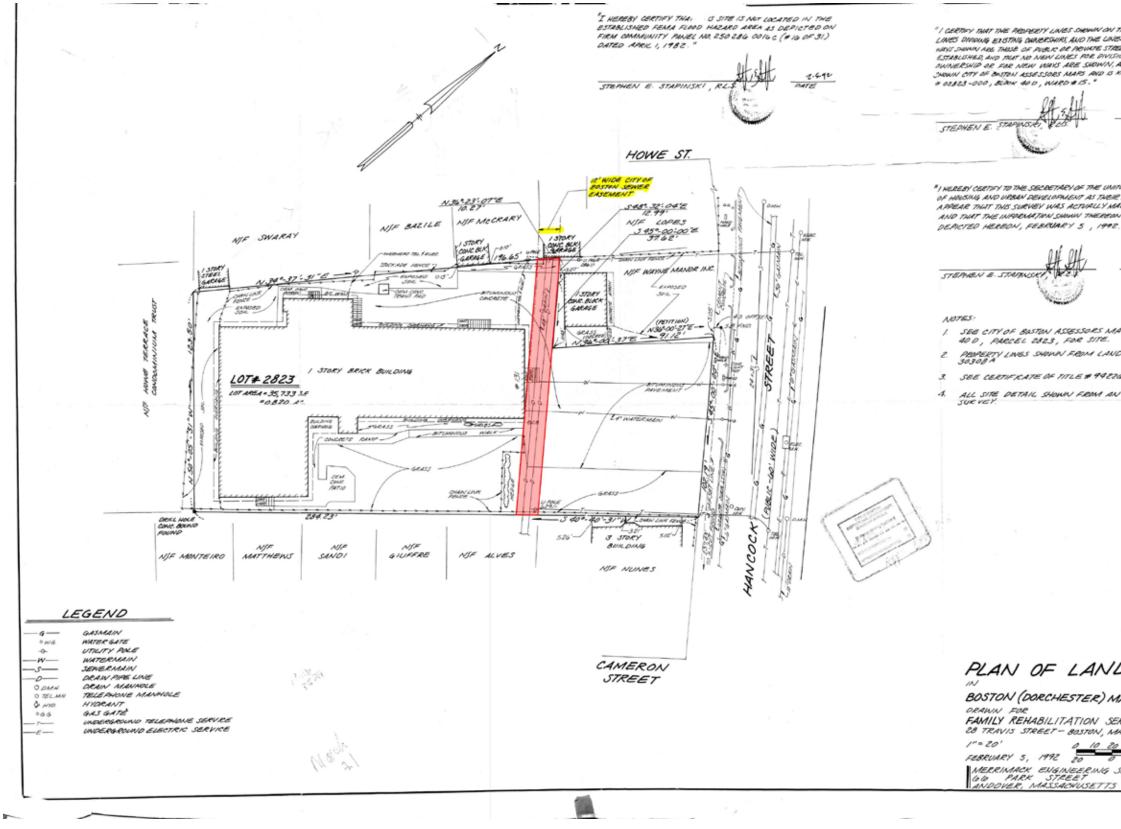
LOWER SCHOOL - 133 HANCOCK STREET

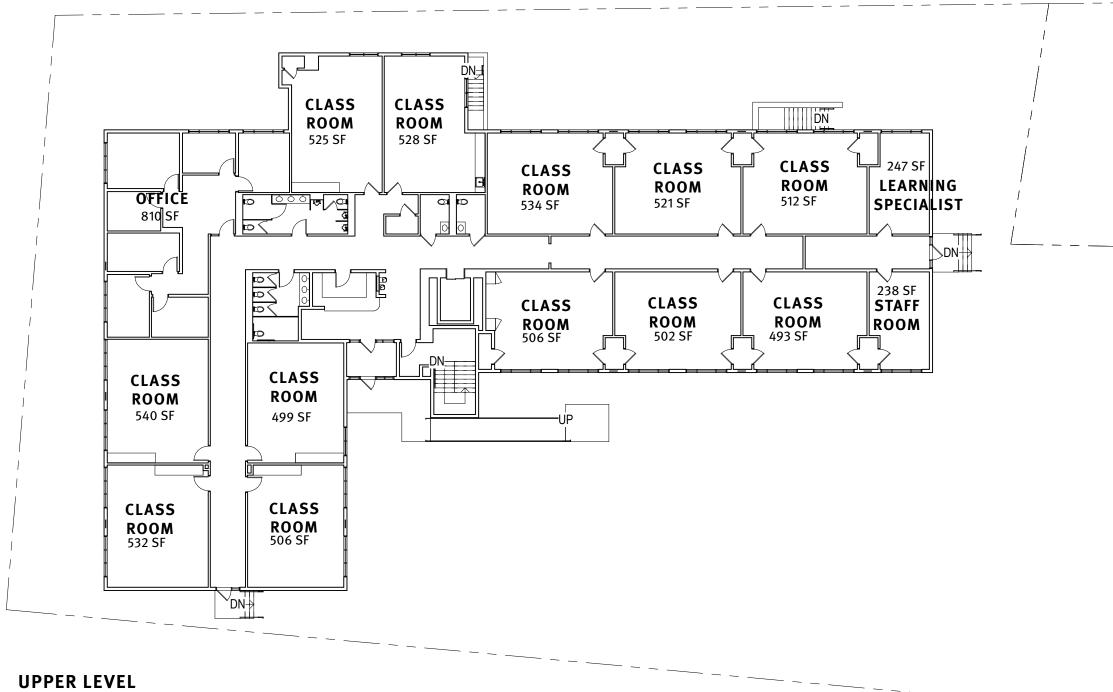


LOWER SCHOOL - 133 HANCOCK STREET EXISTING BWSC SEWER EASEMENT

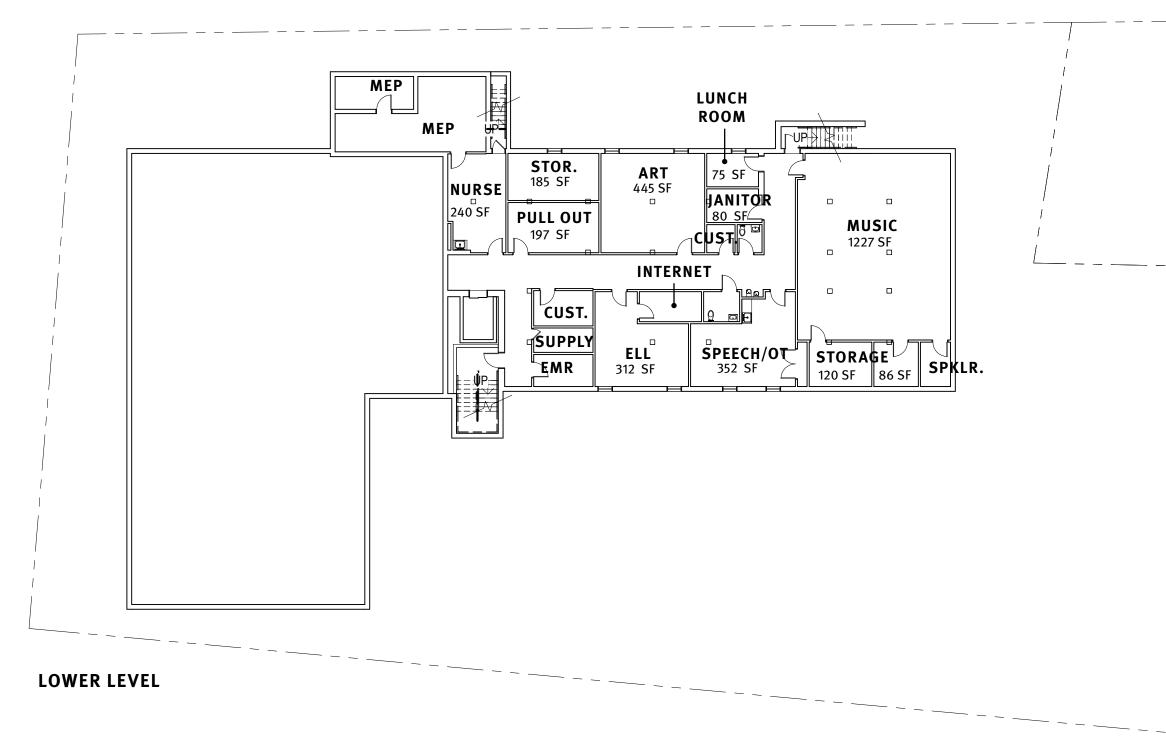


" I CEETINY THAT THE PROPERTY LINES SHOWIN ON THIS PLAN ARE THE LINES ONDOWE EXSTING DEALERSHIPS, AND THE LINES OF THE STREETS AND LINED UNITARE ELISTING CHARLENNIN, AND THE UNITE STREETS BE WAS ALBERADY HAVIS JHHMAN REE THOSE OF PUBLIC DE POURTE STREETS DE WAS ALBERADY ESTRECTHED, AND THAT NO NAMN LINES POE DIVISION OF EXISTING DWINERSHIP DE FOR NEW WASS ARE SHOWN, AND THIS PRACEL IS HOUR OF AF ASTA ASTE SAN AND S MAD IN MANN AS MACEL 3 40 2323-000, BLACK 400, WARD \$ 15.* NO. C. VEST 2/5/92 DATE * I HEREBY CERTIFY TO THE SECRETARY OF THE UNITED STATES DEPARTMENT OF HOUSING AND URSAN DEVELOPMENT AS THERE INTERESTS MAY APPEAR THAT THIS SURVEY WAS ACTUALLY MADE UPON THE GROUND AND THAT THE INFORMATION SHOWN THEREAN IS CORRECT AS 2/5/92 DATE SEE CITY OF BOSTON ASSESSORS MAR WARD 15, BLOCK 400 , PARCEL 2823, FOR SITE. PERBETY LINES SHOWN FROM LAND COURT PLANA 30308 A 3. SEE CERTIFICATE OF TITLE # 99220 FOR SITE. ALL SITE DETAIL SHOWIN FROM AN ACTUAL FIELD PLAN OF LAND BOSTON (DORCHESTER) MASSACHUSETTS FAMILY REHABILITATION SERVICES INC. 28 TRAVIS STREET - BOSTON, MASS. 02134 20 20 MERRIMACK ENGINEERING SERVICES INC. 66 PARK STREET ANDOVER, MASSACHUSETTS DIBID

EXISTING LOWER SCHOOL EXISTING GROUND FLOOR



EXISTING LOWER SCHOOL EXISTING LOWER LEVEL



LOWER SCHOOL RENOVATION & ADDITION GROUND LEVEL



