


# **Amory Park Walkway Entrance**



DCR Public Information Meeting
Thursday, February 24, 2022 -- 6:00 - 7:30pm
Virtual Meeting



### Commonwealth of Massachusetts

Governor

Charles D. Baker

Lieutenant Governor

Karyn E. Polito

**Energy and Environmental Secretary** 

Kathleen A. Theoharides

Dept. of Conservation and Recreation Acting Commissioner

Stephanie Cooper



#### **DCR Mission Statement**

To protect, promote and enhance our commonwealth of natural, cultural and recreational resources for the well-being of all.



### **Meeting Logistics**

- All participants should remain muted during the presentation
  - The Moderator will unmute participants during the Question & Answer Period
- There are two ways to ask questions:
  - 1. Raise your hand
  - 2. Enter your question into the Meeting chat

Please note that this meeting will be recorded; the recording will be a public record



### **Purpose of the Meeting**

- Provide an overview of the existing conditions at Amory Park
- Present the schedule for play equipment removal
- Discuss potential plans for Amory Park
- Question & Answer Period


















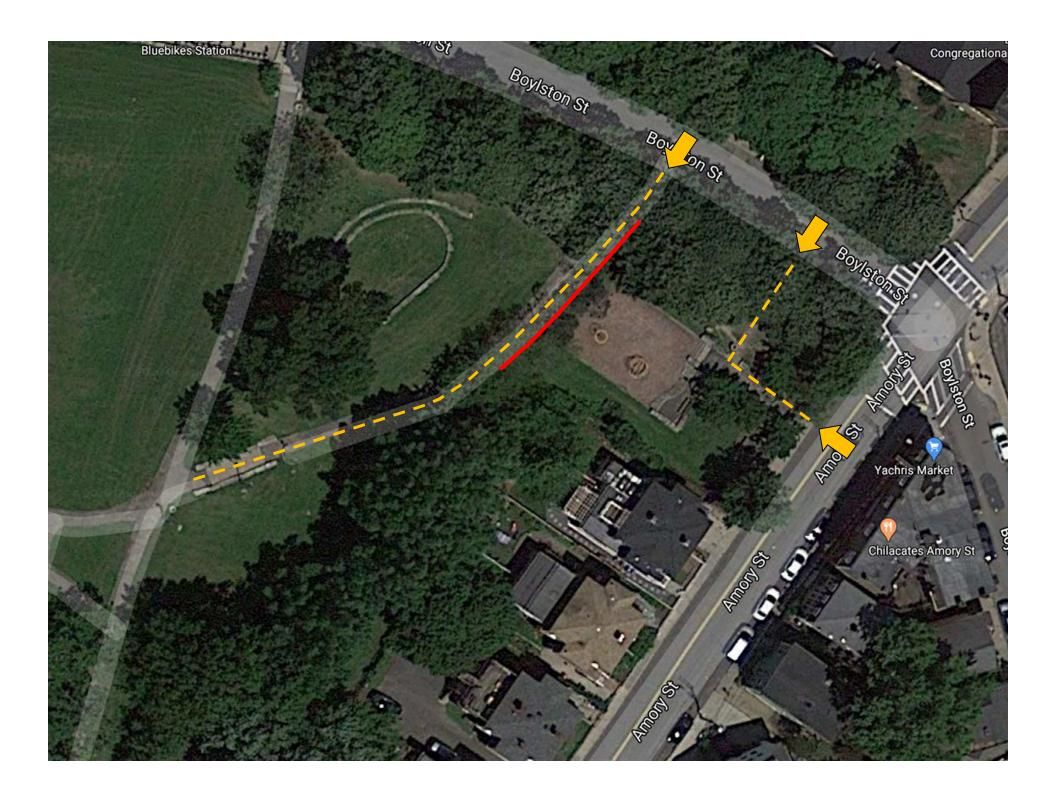
### **Existing Conditions**

- Pathways
  - Site is not universally accessible
  - Site needs better circulation and connectivity
- Visibility and Connectivity
  - Vegetation/tree work is needed to open sight lines
- Play Equipment
  - Manufacturer has gone out of business
  - Play equipment can no longer be repaired
  - Playgrounds within 100ft of traffic must have perimeter fencing





### **Existing Conditions**


- Pathways
  - Site is not universally accessible
  - Site needs better circulation and connectivity
- Visibility and Connectivity
  - Vegetation/tree work is needed to open sight lines
- Play Equipment
  - Manufacturer has gone out of business
  - Play equipment can no longer be repaired
  - Playgrounds within 100ft of traffic must have perimeter fencing















### **Existing Conditions**

- Pathways
  - Site is not universally accessible
  - Site needs better circulation and connectivity
- Visibility and Connectivity
  - Vegetation/tree work is needed to open sight lines
- Play Equipment
  - Manufacturer has gone out of business
  - Play equipment can no longer be repaired
  - Playgrounds within 100ft of traffic must have perimeter fencing







### **Project Considerations**

- Visitor experience
- Universal Access
- Enhanced safety
- Landscape restoration/native plantings
- Existing grades and site constraints
- Maintenance
- Character (site/neighborhood)
- History (site/neighborhood)



### **Design Goals**

- Create an improved entrance to Southwest Corridor Park
- Evaluate and formalize desire line paths
- Install universally accessible pathways connecting city sidewalks and existing park pathways
- Implement landscape improvements (e.g. native plantings)
- Update site furnishings (e.g. seating)




# **Anticipated Project Schedule**

Date	Activity
February 24, 2022	Public Information Meeting
Spring 2022	DCR Begins Design & Permitting
Spring 2022	Remove Play Equipment
May 2022	Public Meeting
June 2022	DCR Completes Design & Permitting
TBD	Construction Start



# **Question & Answer Period**





#### **Additional Information**

#### Meeting Recording and Slide Deck will be available at:

www.mass.gov/dcr/past-public-meetings

To subscribe to a DCR general information or project-related listserv please contact:

DCR Office of Community Relations 617-626-4973

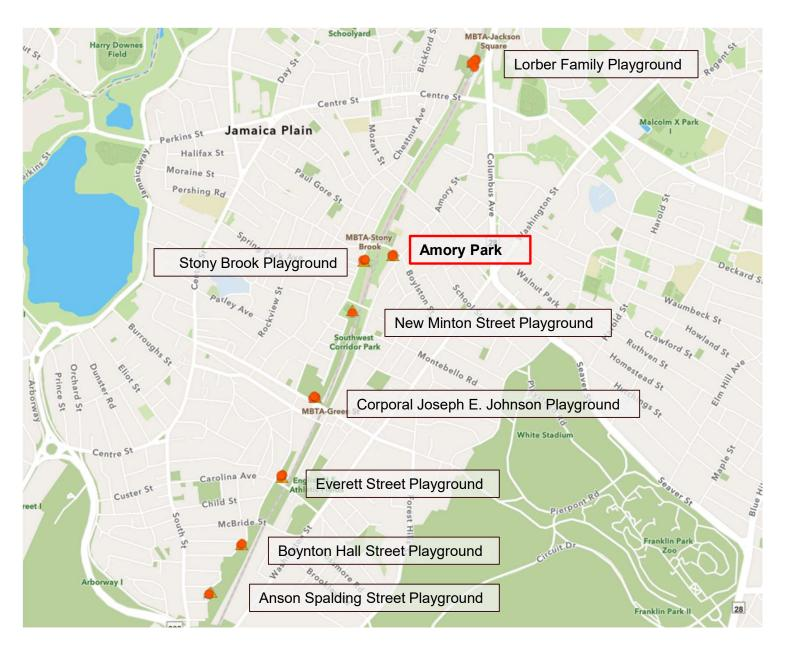
Mass.Parks@mass.gov



# **Thank You!**

### **Nearby Playgrounds**







### DCR Projects in the Area

### Ongoing

- Stony Brook Playground Repairs
- Stony Brook Hardcourt Repair
- Southwest Corridor Community Garden Master Plan/Renovation

#### Planned

- Pavement Repairs at Intersections (pedestrian & bike paths)
- Anson Street Floor Hockey Rink Renovation
- Mission Hill Playground/Hardcourt Improvements
- New Path Connection at Amory St. and New Minton St.
- Southwest Corridor Park Master Plan