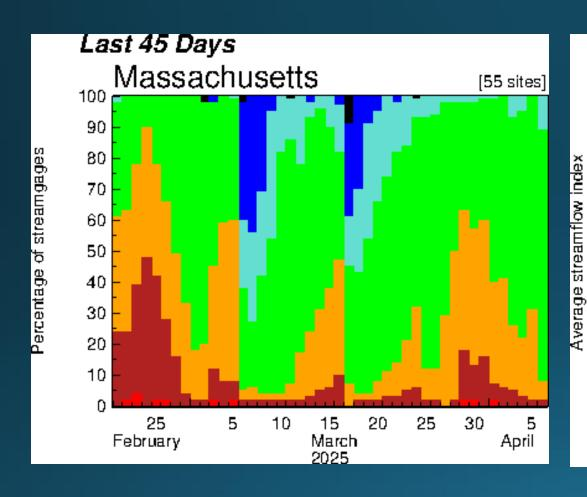
Streamflow and Groundwater Conditions in Massachusetts

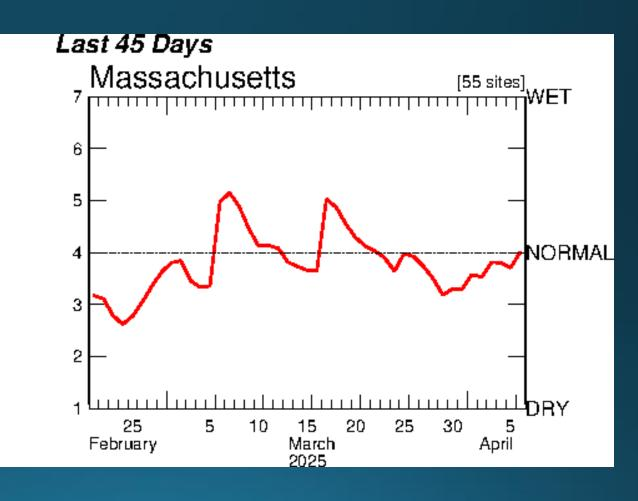
Massachusetts Drought Task Force Meeting April 8, 2025

U.S. Geological Survey
New England Water Science Center
Brian Loving



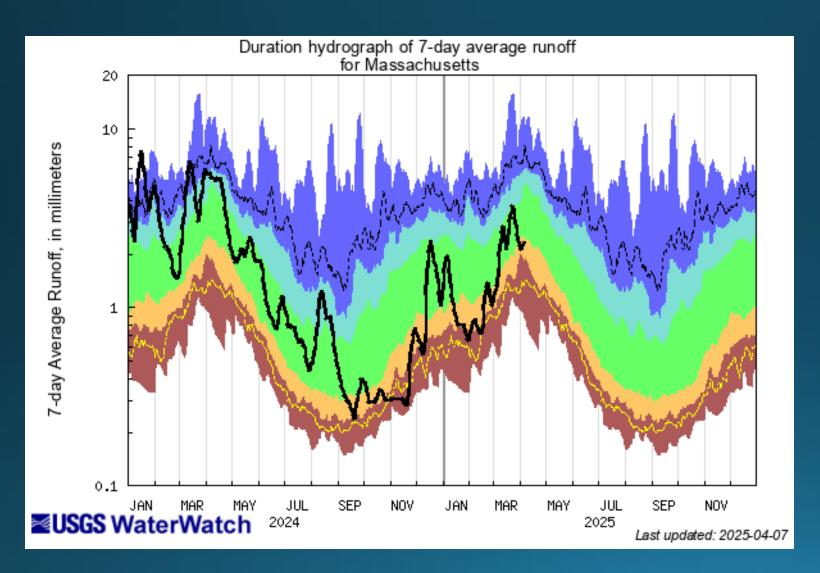
Streamflow Conditions – last 45 days





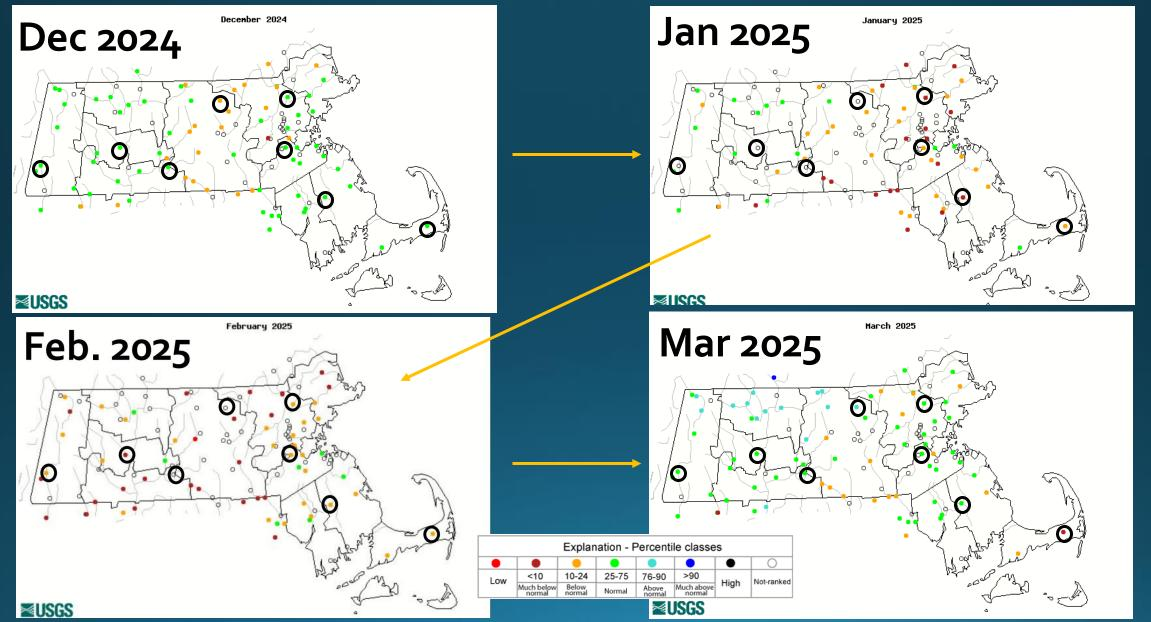
| | Explanation - Percentile classes | | | | | | | | | | | | | |
|---|----------------------------------|----------------------|-----------------|--------|-----------------|----------------------|------|---------|--|--|--|--|--|--|
| | | | | | | | | | | | | | | |
| Г | Low | <10 | 10-24 | 25-75 | 76-90 | >90 | High | No Data | | | | | | |
| | | Much below normal | Below normal | Normal | Above normal | Much above normal | | | | | | | | |

Streamflow Conditions 7-Day Moving Average

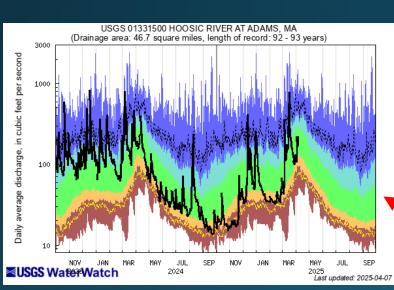


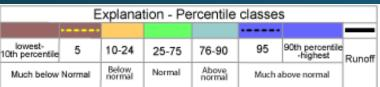
| Explanation - Percentile classes | | | | | | | | | | | |
|----------------------------------|--------|-----------------|--------|------------------|-------------------|-----------------------------|--------|--|--|--|--|
| | | | | | | | | | | | |
| lowest- 10th percentile | 5 | 10-24 | 25-75 | 76-90 | 95 | 90th percentile -highest | Runoff | | | | |
| Much below | Normal | Below normal | Normal | Albove normal | Much above normal | | | | | | |

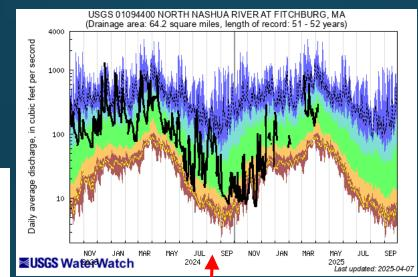
Streamflow Conditions – Monthly Average

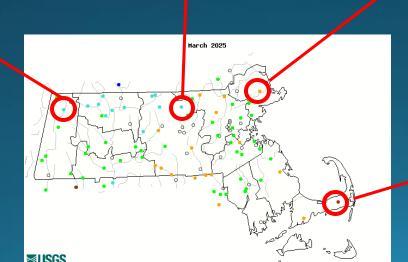


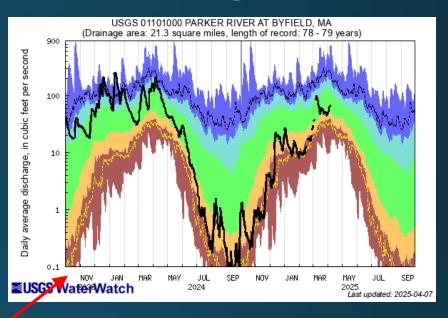
SW Conditions 7-Day Average

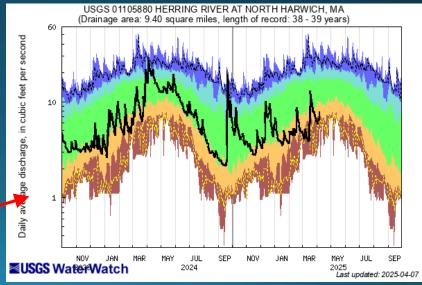




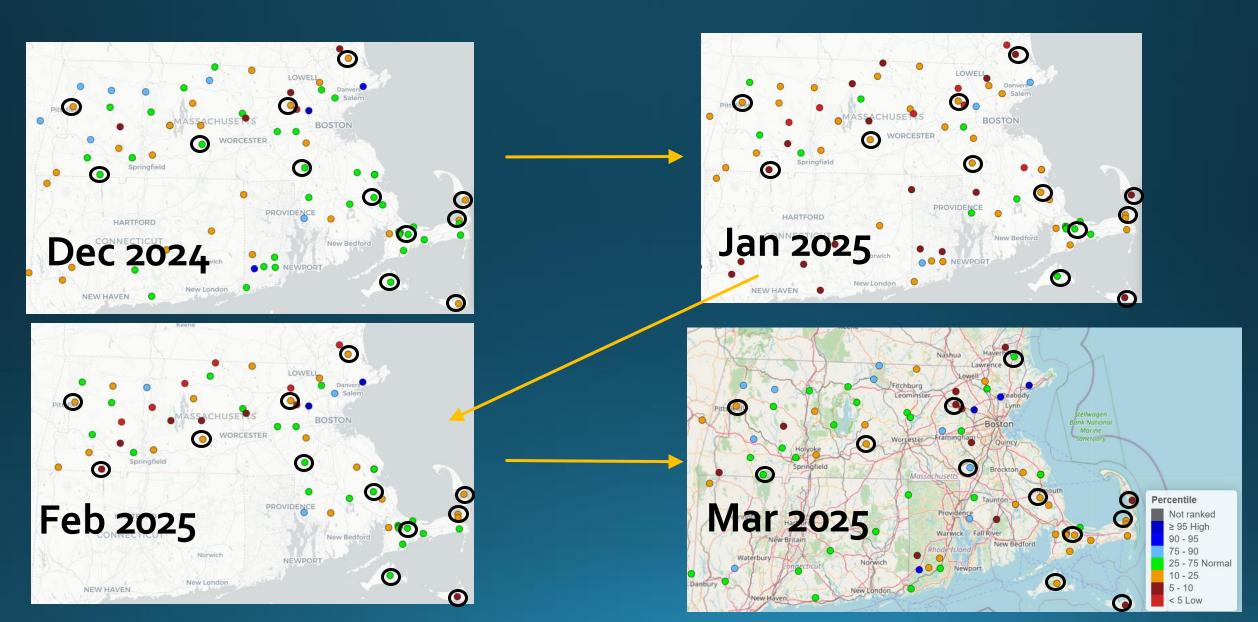




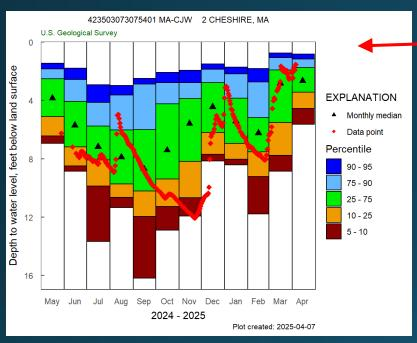




Groundwater Conditions –End of Month

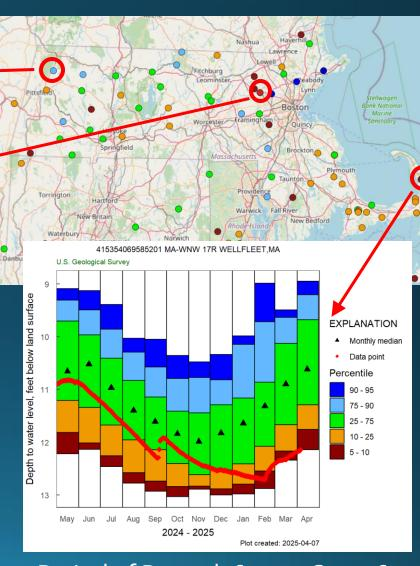


Groundwater Conditions – Specific Wells



Period of Record: 70 yrs; Cont. o.6 yrs

Period of Record: 58 yrs; Cont. 2 yrs



Period of Record: 62 yrs; Cont. 6 yrs

Summary of Conditions

- Rainfall and snowmelt events in March generally improved streamflow conditions compared to February. "Base-flow" conditions (streamflow when there isn't runoff) were still below normal at most sites, but improved during March relative to daily normal flows. Flows still below normal on the Cape and at several streams downstream of filling reservoirs.
- Groundwater-level conditions in March varied greatly from site to site, but were generally normal to above normal in the western half of Massachusetts and normal to below normal in the eastern half. They also generally improved from February in the west and deteriorated in the east.