


## **Arborway Parkway Improvements Project**

Public Workshop January 2022





# **Notice of Recording**



To keep an accurate record and transcript of today's meeting, this video, audio, and chat transcript will be recorded by the Department of Conservation and Recreation (DCR).

By continuing with this virtual meeting, you are consenting to participate in a recorded event. The recordings and chat transcript will be considered a public record.

If you do not feel comfortable being recorded, please leave the meeting or turn off your camera and mute your microphone.



# **Workshop Agenda**



- 1. Introduction
- 2. Project Goals
- 3. Engagement & Alternatives Development
- 4. Workshop Format
- 5. Breakout Rooms
- 6. Next Steps



## Commonwealth of Massachusetts

Governor

**Charles D. Baker** 

Lieutenant Governor

**Karyn E. Polito** 

Energy and Environmental Secretary

Kathleen A. Theoharides

Acting Department of Conservation and Recreation Commissioner

Stephanie Cooper

## **DCR Mission Statement**



"To protect, promote, and enhance our Commonwealth of natural, cultural, and recreational resources for the well-being of all."

# **Project Team**



### **DCR**

**Jeffrey R. Parenti**, PE, PTOE, PTP, ENV SP Deputy Chief Engineer (Program Manager)

**Jason Santos**, PE
Director of Transportation (Technical Advisor)

## **Jennifer Norwood**

Director of External Affairs and Partnerships

## **Daniel Cushing**

Director of Public Engagement

### **Carolyn Assa**

Director of Communications

### **Howard Stein Hudson (HSH)**

Matthew Jasmin, PE, ENV SP

Project Manager | Senior Civil Engineer

**Erin Reed** 

Public Involvement Specialist | Safe Routes Leader

**Bob Stathopoulos, PE, PTOE** 

Traffic Engineering Technical Leader

Jessica Lizza, PE

Manager of Traffic Engineering

Richard Houghton, ASLA (Halvorson)

Senior Landscape Architect

# **Project Stakeholder Shared Goals**





Improve safety for all users and modes of travel.



Improve accessibility and connectivity for all users along Arborway.



**Support Olmsted's vision** for the parkway as a green, recreational space.



**Embrace opportunities** to make improvements as they arise if possible.



Build Resilience Implement a Low-impact and Climate Resilient Design.



Balance the project goals and needs of different users.

# **Project Area**





## **Engagement & Public Outreach**



### Spring 2020

- Met with elected officials
- Met with community stakeholders

#### **Summer 2020**

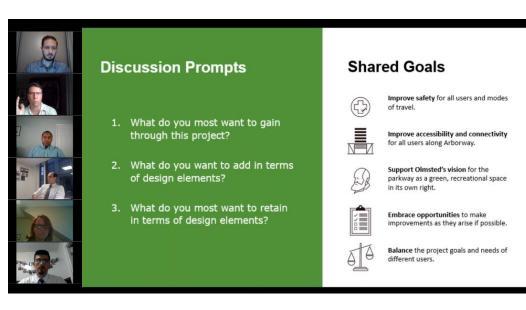
- Virtual public meeting
- Collected public comments
- Site walks with community stakeholders
- Met with National Grid Gas

#### Fall 2020

- Virtual public meeting
- Collected public comments

### Winter/Spring 2020-2021

- Met with Arnold Arboretum staff
- Met with City of Boston officials with Site visit





# Elected Officials & Community Stakeholder Engagement



### **Elected Officials**

Representative Liz Malia
Representative Russell Holmes
Former Representative Jeffrey Sanchez
Representative Nika Elugardo
Senator Sonia Chang-Diaz

### **Community Stakeholder Organizations**

Allandale Coalition

**Arborway Coalition** 

Arnold Arboretum

Asticou/Martinwood/South St Neighborhood Assoc. (AMSNA)

Boston Cyclists Union

Boston Transportation Department

Boston Parks and Recreation Department

**Emerald Necklace Conservancy** 

Faulkner Hospital

Franklin Park Coalition

Jamaica Hills Association

Jamaica Plain Historical Society

Jamaica Pond Association

**Livable Streets** 

Longfellow Area Neighborhood Coalition

Massachusetts State Police

Walk Boston

West Selden St. Neighborhood Assoc.

# **Public Comments Received – Existing Conditions**



## **515**

Public comments received in June and July 2020

398	Interactive online map
69	DCR's online comment portal
42	Online survey
3	Email
3	Postal mail



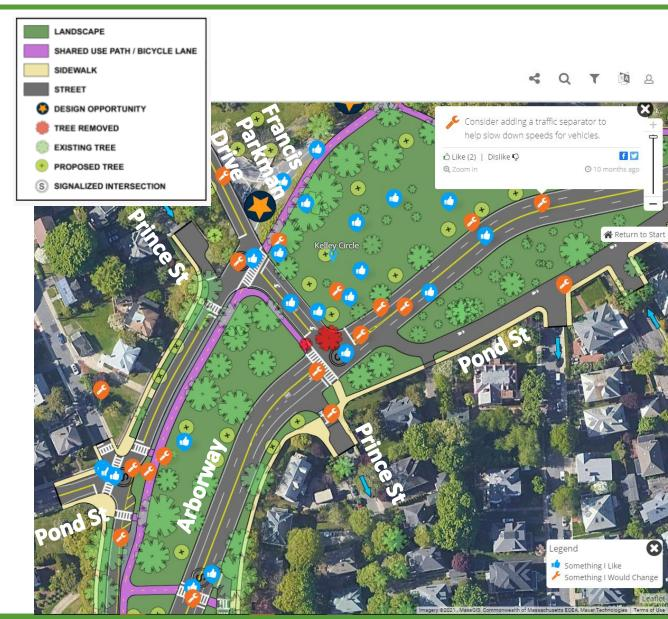
# **Public Comments Received – Alternative Development**



**651** 

Public comments received in October 2020

522	Interactive online map
60	DCR's online comment portal
45	Online survey
20	Email
4	Postal mail



# **Design Alternatives**



**Alternative 1(A)** 

**Alternative 2(B)** 

**Alternative 3(C)** 

**Alternative 4** 



**Improve safety** 



Improve accessibility and connectivity



**Support Olmsted's vision** 



**Embrace opportunities** 



**Build Resilience** 

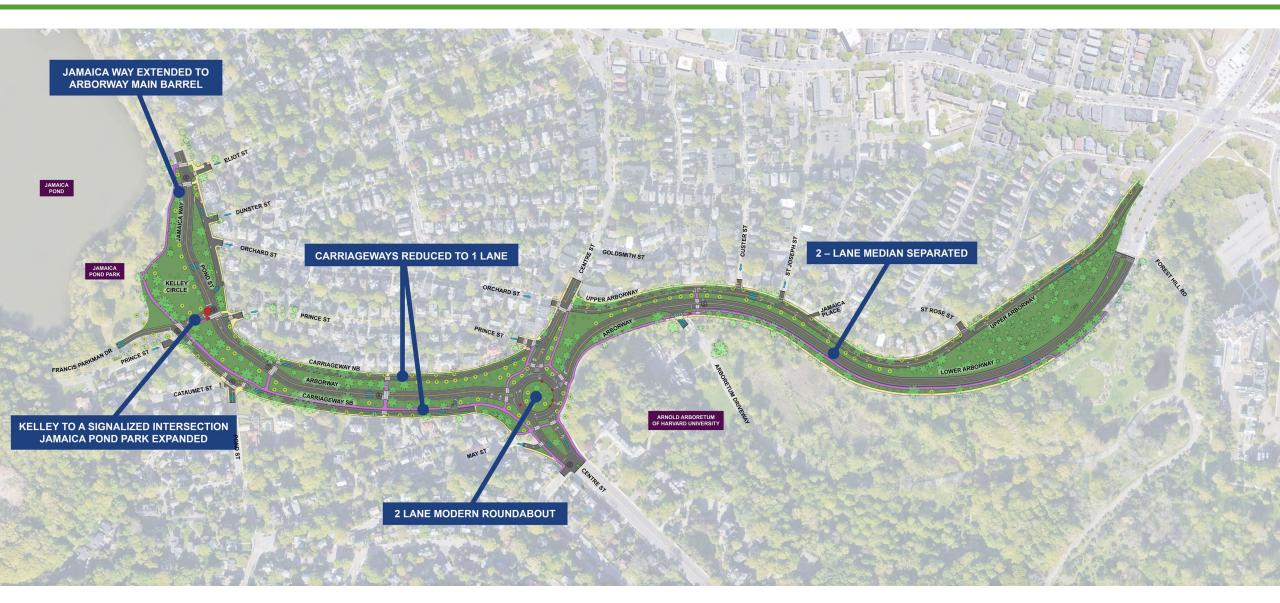


**Balance** 





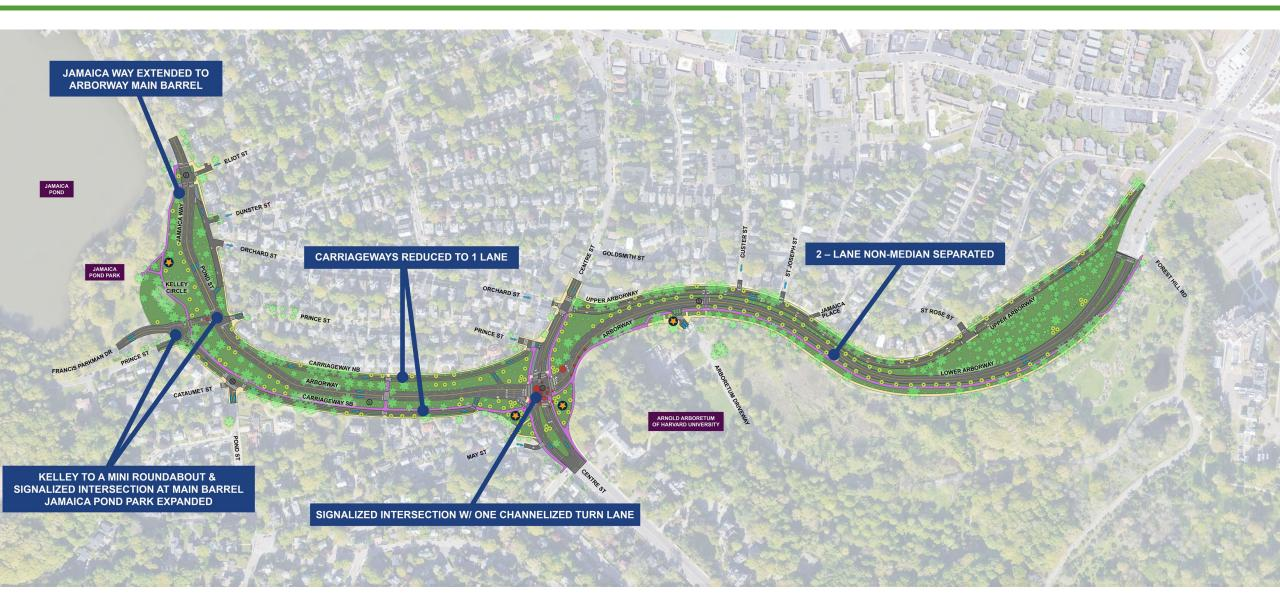












## **Zoom Controls**



- Raise hand feature is under Reactions
- Closed Captions are enabled
- Chat available for questions and comments

4

Chat

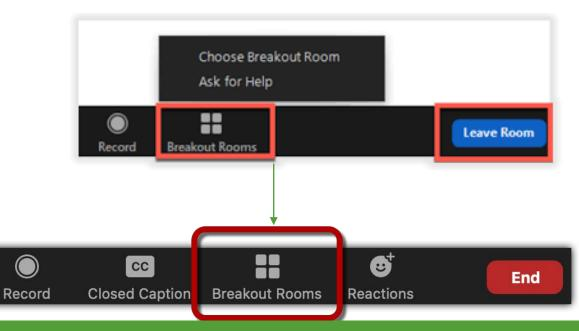
Share Screen

**Participants** 

Able to share camera when you speak

Security

· Only co-hosts may record



Stop Video

Mute

# **Virtual Breakout Room Tips**

- 1. Please be patient. We will try our best to call on attendees with 'raised hands' and alternate between reading out questions from the chat box.
- 2. Please be efficient. We have limited time and would like to hear from as many people as possible.
- 3. When you are called on, make sure your microphone is unmuted. Your mic needs to be unmuted on your end and our end.
- 4. Having technical difficulties or didn't get called on? Don't worry! You can share your feedback after the meeting.

## **Breakout Rooms**

- Three- 25-minute sessions
- Able to join and leave breakout rooms on your own
- Notification when it's time to change
- Main room will remain open for late arrivals
  - 1. Kelley Circle
  - 2. Main Barrel and Carriageways
  - 3. Murray Circle
  - 4. Arborway and Upper Arborway
  - 5. Traffic and Public Realm

# **Next Steps**



Thank you for joining us!

We invite you and all members of the public to share feedback using our survey. Survey will close **February 10, 2022.** 

- https://virtualmeeting.link/Arborway-Parkways-Improvements-Survey
- Submit a written comment online
  - <u>www.mass.gov/dcr/public-comment</u>
- Submit a written comment by mail:
  - Arborway Parkway Improvements c/o Howard Stein Hudson 11 Beacon Street, Suite 1010 Boston, MA 02108

