Massachusetts Department of Conservation and Recreation Division of Water Supply Protection, Office of Watershed Management Forest Management Project Summary

Project Title: Reuben Walker

DWSP Harvest Permit Number: WR 4383
DCR Forest Cutting Plan File Number: 257-7012-14

Site Information

Watershed: Ware River	Town(s): Rutland
Acres: 23.5	Nearest Road: Ruben Walker Rd.
Natural Heritage Atlas overlap?: No	Public Drinking Water Supply Watershed?: Yes
Forest Types: Red pine plantation, white pine and white	ACEC?: No
pine & oak.	
Soils: Most of the lot is on soil 927C Montauk-Scituate-Can	nton association, 3-15% slope, extremely stony. The red
pine section had been cleared in the past as evidenced by th	e stone wall which runs partway up the center of the lot.
Wetland Resources: None on lot, adjacent to wooded wetl	ands.
Vernal Pools: 1	

Harvest Information

Harvest Start Date: 6/1/15	Harvest End Date: 5/29/15
Number of Wetland Crossings: None.	Number of Stream Crossings: None.

Best Management Practices Applied

Stream Crossings	There are no stream crossings.
Filter Strips	Buffers applied as required to 200' from vernal pool.
Wetland Crossings	There are no wetland crossings.
Harvesting in Wetlands	There is no harvesting in wetlands.

DWSP Forester supervising this harvest
Name: Kenneth W. Canfield
Forester License #: 431
Phone #: 508-882-3789 ext.1603

NARRATIVE

General Description/Forest Composition/History:

This area contains 3 different forest types. A good quality, healthy 2 aged red/white pine stand which originally was a red pine plantation that has been cut in several times now and has regenerated to mainly white pine. The white pine is well formed and ranges from seedling to saw log size (at least 2 distinct age classes present). This section also contains some hardwoods, mainly red maple and oak. This type is in the western corner of the lot.

To the southeast the plantation ended and type changes from a small section of white pine of variable form and vigor to a dry pine-oak type of poorly formed stems with a fair amount of past storm damage. Overstory is white pine, mixed oak, red maple and some black cherry with some pitch pine in the northeastern portion. The understory is a mix depending on slope location; mostly white pine with oak and red maple and picking up some hemlock near the wetlands. There are more shrubs in this section, mainly sheep laurel and blueberry.

The third type is in the northern section and is mainly white pine that is in decline and diseased. The understory here has, and still is being heavily impacted by deer and moose but is covered with white pine and white oak which the herbivores seem to be avoiding. Hemlock and red maple are heavily browsed.

The only invasive seen was some glossy buckthorn.

The soil is a well-drained sandy loam and is rocky. The red pine section was probably a pasture in the past as evidenced by the stone walls in this area.

Site Selection:

The primary goal of the watershed forest management program is to create and maintain a forest that provides high quality drinking water to current users and future generations. In order to achieve this, DWSP has determined that the forest should contain a diversity of species in various stages of development (seedlings through large mature trees). In addition, the forest should be vigorous; actively growing and regenerating. Forest in this condition is suited to be resilient to and quickly recover from small and large scale disturbances such as disease, insect infestation, ice storms and hurricanes.

This site was chosen for treatment due to the red pine not being native and being susceptible to a prevalent non-native insect, the red pine scale, which can quickly kill red pines. The unthinned white pine section was also a concern due to its declining condition caused in part by overcrowding which probably also increased its susceptibility to disease.

Silvicultural Objectives:

The 3 separate types will each be treated differently. The red/white pine type will have most of the remaining red pine cut along with some of the remaining unacceptable growing stock (UGS) of the other species. Intent is to cut the red pine before it is infested with scale and finish converting the stand to native species. Most of the cutting will release previously established white pine and scattered hardwoods but a few new small openings (max. .3 acres) may be created where there is currently a lack of acceptable growing stock (AGS). Vernal pool regulations will be followed around the small vernal pool.

The pine/oak type will have a group selection cut with groups of .1-.33 acres removed in irregular shaped patches with additional thinning of UGS throughout. Better formed vigorous stems of mixed species will be left outside of the groups. Pitch pine and hemlock, where healthy, will be retained within the patches. Intent is to regenerate as close to 1/3 of this section as possible.

The last type, the declining white pine stand, will be treated with a seed cut in the shelterwood system retaining mainly AGS white pine with a few white and red oak and some hemlock near the wetlands. Due to the current irregular condition of the stand there will be some openings created of up to .2 acre. In all areas a 50' (non regulatory) buffer strip of at least 50% stocking will be maintained along the wooded wetlands. No logging is planned in wetland areas.

These treatments should increase the diversity of species and will increase the age and structural diversity of the forest as a whole.

Cultural Resources:

This land has been determined to not be culturally or archeologically sensitive based on a review by the DCR Archaeologist. Standard practice dictates that every effort is made to avoid disturbing stone walls. There are multiple walls on this lot but they are mainly along the road or short in length and won't need to be crossed.

Wildlife/Rare or Endangered Species:

There is one small vernal pool where fairy shrimp and wood frogs were found. No other critical habitats, or rare or endangered plants or wildlife have been found on this lot. Current DWSP recommendations and BMP's will be used around the vernal pool. A variety of wildlife such as deer, turkey, coyote and moose are known to frequent the lot and beaver and otter are in the adjoining river and wetlands.

FIGURES

Figure 1. Final Forest Cutting Plan

Figure 2 A-C Pre-Harvest photographs from marked points taken 8/29/14

Figure 3 A-C Post-Harvest photographs from marked points taken 7/29/15

- Figure 4 A-C After one growing season photographs from marked points taken 7/27/16
- Figure 5 A-C After two growing seasons photographs from marked points taken 7/12/17

Figure 1: Final Forest Cutting Plan

Town Rutland, Io Road Ruben Wal	handred					Landowner			
Band Bob Mill			-				-	-	-
KORG KIDEN WR		-			_	Name _DCR, Div	ision of Wa	ter Supp	ly Protec
A	Acres 23.5 Proposed Start Date 7/1/14						Ware Rd.		
Vol. MBF 86.2 V					-	-			J
YOL MDE 40.2	roi. Cas.	00	vel lo	15 40/	-	Town, State, Zip Bel			07
and a state of							3) 323-4441		
Road Riden was Acres 23.5 Vol. MBF 86.2 V Plan Preparer Name Steven J Address DCR, DR	_			(*) ·			Stew	1 *G	ase #
Name Steven J.	Wood					Est. Stumpage Value	7500.00	-	
Address DCR, Di	vision of V	Vater C.	ab Bert	antica -		Licensed Timbe	er Hanve	ster*	*
	Tumpike R		ply Prote	ction			1111170	arear .	
Town, State, Zip Oal			-			Name	-	-	_
	8)882-378		1			Address Town, State, Zip	_	-	_
Type of Preparer Ma						Phone			
*Mass. Forester Licens		A.I. 014-314	4			Mass. Lic. Harvester		-	_
*Required for land und		161 A	Forair P			**This information may be		ifor alma 1	
Stream Crossin	-		1 of ode D	ecwardshij	p	work begins.	-	_	and high careful
Stream Crossin	gs		1 of oak D	cwardshij	p	Work begins Harvesting in	-	_	and a second
Stream Crossing	-	SC-2	SC-3	SC-4	P	work begins.	-	_	HW-3
Stream Crossing	gs		_		p	Harvesting in	Wetlan	ds	
Stream Crossing Intilate location on map Type of Crossing Existing Structure	gs		_		p	Harvesting in Indicate location on map Forest Type (see pg 2) Acres to be Harvested	Wetlan	ds	
Stream Crossing Indicate location on map Type of Crossing Existing Structure Type of Bottom	gs		_		p.	Harvesting in Indicate location on map Forest Type (see pg 2) Acres to be Harvested Resid, Basal Area	Wetlan	ds	
Stream Crossing Indicate location on map Type of Crossing Existing Structure Type of Bottom Bank Height (ft)	gs		_		P	Harvesting in Indicate location on map Forest Type (see pg 2) Acres to be Harvested	Wetlan	ds	
Stream Crossing Indicate location on map Type of Crossing Existing Structure Type of Bottom Bank Height (ft) Stabilization	gs		_		p	Harvesting in Indicate location on map Forest Type (see pg 2) Acres to be Harvested Resid, Basal Area	Wetlan	ds	
Stream Crossing Indicate location on map Type of Crossing Existing Structure Type of Bottom Bank Height (ft)	gs		_		p	Harvesting in Indicate location on map Forest Type (see pg 2) Acres to be Harvested Resid, Basal Area	Wetlan BW-I	BW-2	HW-3
Stream Crossing Indicate location on map Type of Crossing Existing Structure Type of Bottom Bank Height (ft) Stabilization	gs		_		p.	Harvesting in Indicate location on map Forest Type (see pg 2) Acres to be Harvested Resid, Basal Area (>50%2)	Wetlan BW-I	BW-2	HW-3
Stream Crossing Intileate location on map Type of Crossing Existing Structure Type of Bottom Bank Height (ft) Stubilization Wetland Crossing	gs SC-1	SC-2	SC-3	SC-4	p.	Harvesting in Indicate location on map Forest Type (see pg 2) Acres to be Harvested Resid, Basal Area (>50%2)	Wetlan BW-I	BW-2	HW-3
Stream Crossing Intileate location on map Type of Crossing Existing Structure Type of Bottom Bank Height (ft) Stabilization Wetland Crossing Indicate location on map	gs SC-1	SC-2	SC-3	SC-4	p.	Harvesting in Indicate location on map Forest Type (see pg 2) Acres to be Harvested Resid, Basal Area (>50%2)	Wetlan BW-I	BW-2	HW-3
Stream Crossing Indicate location on map Type of Crossing Existing Structure Type of Bottom Bank Height (ft) Stabilization Wetland Crossing Indicate location on map Length of Crossing	gs SC-1	SC-2	SC-3	SC-4	p.	Harvesting in Indicate location on map Forest Type (see pg 2) Acres to be Harvested Resid, Basal Area (>50%2)	Wetlan BW-I	BW-2	HW-3
Stream Crossing Indicate location on map Type of Crossing Existing Structure Type of Bottom Bank Height (ft) Stabilization Wetland Crossing Indicate location on map Length of Crossing Mitigation	gs SC-1	SC-2	SC-3	SC-4	p.	Harvesting in Indicate location on map Forest Type (see pg 2) Acres to be Harvested Resid, Basal Area (>50%2)	Wetlan BW-I	BW-2	HW-3
Stream Crossing Indicate location on map Type of Crossing Existing Structure Type of Bottom Bank Height (ft) Stabilization Wetland Crossing Indicate location on map Length of Crossing Mitigation Stabilization Filter Strips	gs	SC-2	SC-3	SC-4	p.	Harvesting in Indicate location on map Forest Type (see pg 2) Acres to be Harvested Resid, Basal Area (>50%2)	Wetlan BW-I	BW-2	HW-3
Stream Crossing Intileate location on map Type of Crossing Existing Structure Type of Bottom Bank Height (ft) Stabilization Wetland Crossing Indicate location on map Length of Crossing Mitigation Stabilization	gs SC-1	SC-2	SC-3	SC-4	p.	Harvesting in Indicate location on map Forest Type (see pg 2) Acres to be Harvested Resid, Basal Area (>50%2)	Wetlan BW-I	BW-2	HW-3

Products to be Harvested*

Species	Mbf/Cds	1000	Mbf/Cds
White Pine	36.1 M	Red Maple	0.4 M
Red Pine	48 M	Sugar Maple	1
Pitch Pine		Red Oak	0.6 M
Hemlöck	0.2 M	Black Oak	1
Spruce	1000	White Oak	0.9 M
Other Sflwd.		Other Hdwd.	
White Ash		Total Mbf	86.2 M
Beech		Cordwood (Cds)	66
White Birch		SW Puip (Tons)	467
B & Y Birch		HW Pulp (Tons)	
Black Cherry		Chips (Tous)	

*Note: Volumes and values indicated in the Plan are as reported by the plan preparer and have not been independently verified by the service forester upon approval. Mbf = thousand board feet.

Cutting Standards Treatmen Indicate location on man ST-1 ST-2 ST-3 ST-4 Porest Type RP4 WO4 WP4 Acres 7.03 9.34 7.16 Landowner Objective LT LT LT Stand Designation of Trees CT CT CT Type of Cut SH SH SE. Source of Regeneration AD/SE AD/SF AD/SE

Landowner Signature

The most important information on a cutting plan is the Landowner's objective, as this will determine which trees will be harvested and which will remain; this decision will also determine the future condition of the forest for decades to come. After having read the Massachusetts Forest Cutting Plan Information Sheet on page one, indicate your objective by checking the appropriate box below.

LT - Long-term Forest Management

Planned management of the forest to achieve one or more of the following objectives: produce immediate and maximize long-term income, enhance wildlife habitat, improve recreational opportunities, protect soil and water quality, or produce forest specialty products.

ST - Short-term Harvest

Harvest of trees with the main intention of producing short-term income with minimal consideration given to improving the future forest condition, which often results in a forest dominated by poor quality and low value specie

I (we) have read the Massachusetts Cutting Plan Information Sheet, and am aware of my (our) management options.

I (we) hereby certify that I (we) have the legal authority to carry out the operation described above.

I (we) certify that I (we) have notified the Conservation Commission in the town in which the operation is to take place and the abutters of record within two hundred feet of the area to be harvested.

I (we) understand that the volumes and values (Ch61 only) in this plan have not been independently verified by the service forester upon approval and will report final values and volumes to the Director or his/her agent if the final figures differ from those reported.

Signature of landowner(s)

Determin	ation and	d Status		Final Report and Comments	-
Cutting Plan	Approved	Disapproved	Expires 5120/16	I hereby certify that the afore described Forest Cutting Plan and all relevant statutes have been substantially complied wi	th
Signature of Ser	vice Forester/T & vis it- S/	Director's Agent	5/20/14 Date	Signature of Service Forester/Director's Agent	Date
Extension	10	20 <u>E</u>	pires Ser. For Ints.		-
Amendment	App 1 Dis		Dis 2		_
Eurest Tones WP White Pine WK WP/Hem WH WP/Hdwa WO WP/Dak RP Ref Pine	HK Hemior HH Hem/H BC Bick Ci BB Bee/Bir	dwd RM Red M herry BE Brech Map SF Spruc	laple LT Leave Tree SB Stand Boundary Fit OT Other	PE 6.4 Children Children Film	-
SR Red Sprace	OH Oak/Hd OR N Red (fwd SM Sugar Dak PP Pitch	Mopic Landowner Objective Ine LT Long-term Mgt ST Short term Has	SA Salvage HG Highgradet DC Direct Sand	

Forest Cutting Plan

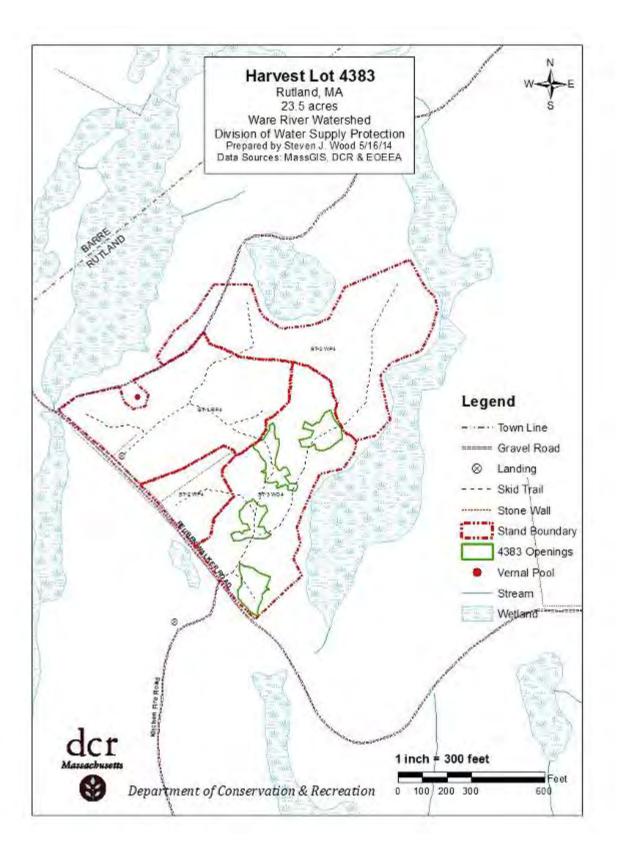
à.

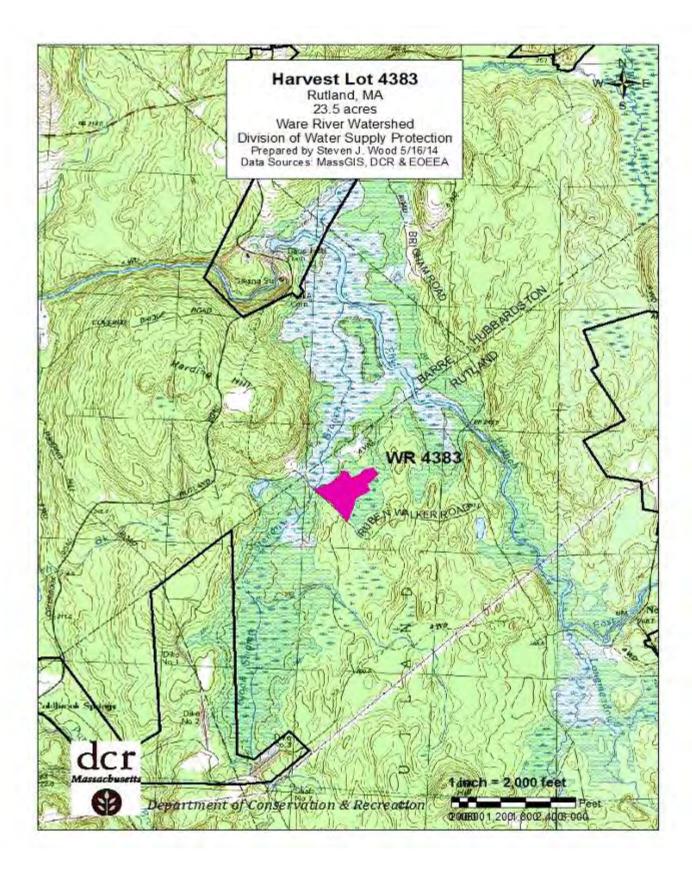
22

Narrative Page (Effective Date: 1/1/04) Use this page to provide further explanation or if Other (OT) was used in any category on pages 3 or 4.

Landowner	DCR, DWSP
Town	Rutland
File Number	259-2012-14

			d but good advance WP, HK and WO h thinning between groups is the prese	
			inly pitch pine, were retained in each	
Use the	is Section to describe the typ	pes of trees to be harvested and/or re in the Stand Treatment Sec	tained if Other (OT) was used for "De tion on page 4.	esignation of Trees"
Stand No.	Species to be Cut	Size of Trees to be Cut	Quality of Trees to be Cut	% BA/Acre Remove
_		-		
			-	1
				1.200
Stand No.	Use this Section to describe was used Source of Regeneration ex. AD, SE)	d for the "Type of Cut" in the Cuttin How will Regeneration be obtain If using AD - Describe the species		be protected
Stand No.	was used Source of Regeneration	d for the "Type of Cut" in the Cuttin How will Regeneration be obtain If using AD - Describe the species	g Standards Section on page 4. ed/protected? present and how the regeneration will	be protected
Stand No.	was used Source of Regeneration	d for the "Type of Cut" in the Cuttin How will Regeneration be obtain If using AD - Describe the species	g Standards Section on page 4. ed/protected? present and how the regeneration will	be protected
Stand No.	was used Source of Regeneration	d for the "Type of Cut" in the Cuttin How will Regeneration be obtain If using AD - Describe the species	g Standards Section on page 4. ed/protected? present and how the regeneration will	be protected
Stand No.	was used Source of Regeneration ex. AD, SE)	d for the "Type of Cut" in the Cuttin How will Regeneration be obtain If using AD - Describe the species If using SE - Describe the source of Describe the source of the s	g Standards Section on page 4. ed/protected? present and how the regeneration will f the seed and the number of seed tree	be protected s/acre
Stand No. R	was used Source of Regeneration ex. AD, SE)	d for the "Type of Cut" in the Cuttin How will Regeneration be obtain If using AD - Describe the species If using SE - Describe the source of Describe the source of the s	g Standards Section on page 4. ed/protected? present and how the regeneration will f the seed and the number of seed tree	be protected s/acre
Stand No. R	was used Source of Regeneration ex. AD, SE)	d for the "Type of Cut" in the Cuttin How will Regeneration be obtain If using AD - Describe the species If using SE - Describe the source of Describe the source of the s	g Standards Section on page 4. ed/protected? present and how the regeneration will f the seed and the number of seed tree	be protected s/acre





dcr Ø	COMMONWEALTH OF MASSACHUSETTS Department of Conservation and Recreation Division of State Parks and Recreation	FILE # <u>257-7012-14</u>
Fore	ST CUTTING PLAN CERTI	FICATE
	a conspicuous place within the area in which the harvesting es that <u>DCR, Division of Water Eupply Protection</u>	Belechertown in accordance with the
provision of and Recreat	(Name of Owner) (Addres f M.G.L. Chapter 132, Section 40-46, filed in <u>Clinton</u> tion, Division of State Parks and Recreation, a Notice of Inte <u>alker Rd</u> lot.	
AnnewallD	Nate 5/20/2014 Agent Kate Marquis	ISSUED BY: Pour thin

Figure 2 A-C. Pre-Harvest photographs from marked points taken 8/29/14



A. Photo point 2 in red pine section looking north northeast, taken 8/29/14

B. Photo point 3 looking east, Ruben Walker Road is in foreground, taken 8/29/14





C. Photo point 4 looking northeast, Ruben Walker Road is in foreground, taken 8/29/14

Figure 3 A-C. Post-Harvest photographs from marked points taken 7/29/15



A. Photo point 2 in red pine section looking north northeast, taken 7/29/15



B. Photo point 3 looking east, Ruben Walker Road is in foreground taken 7/29/15

C. Photo point 4 looking northeast, Ruben Walker Road is in foreground taken 7/29/15




Figure 4 A-C. After one growing season photographs from marked points taken 7/27/16

A. Photo point 2 in red pine section looking north northeast, taken 7/27/16





B. Photo point 3 looking east, Ruben Walker Road is in foreground taken 7/27/16



C. Photo point 4 looking northeast, Ruben Walker Road is in foreground taken 7/27/16

Figure 5 A-C After two growing seasons photographs from marked points taken 7/12/17

A. Photo point 2 in red pine section looking north northeast, taken 7/12/17



<text>



C. Photo point 4 looking northeast, Ruben Walker Road is in foreground taken 7/12/17