

Federal Highway Administration MA Division 55 Broadway, 10th Floor Cambridge, MA 02142-1093 617-494-3675 617-494-3355 (fax) Federal Transit Administration Region I 55 Broadway, Suite 920 Cambridge, MA 02142-1093 617-494-2055 617-494-2865 (fax)

October 15, 2020

David J. Mohler Executive Director Office of Transportation Planning Massachusetts Department of Transportation 10 Park Plaza Boston, MA 02116

Subject: Federal Fiscal Year (FFY) 2021-2025 Statewide Transportation Improvement Program

Dear Mr. Mohler:

The Federal Highway Administration (FHWA) and the Federal Transit Administration (FTA) have completed a joint review of the FFY 2021-2025 Massachusetts Statewide Transportation Improvement Program (STIP). Based on this review, FHWA and FTA find that the FFY 2021-2025 STIP and the 2021-2025 Transportation Improvement Programs (TIPs) adopted by the Metropolitan Planning Organizations (MPOs) are based on a transportation planning process that substantially meets the requirements of 23 U.S.C. §§ 134 and 135, 49 U.S.C. §§ 5303 and 5304, and 23 CFR § 450 subparts A, B, and C, pending resolution of the following corrective action:

MassDOT and each MPO shall make sure all self-certification statements are up-to-date and all citations reflect current laws and regulations. This is a carry-over corrective action from the FFY 2020-2024 Federal Planning Finding. Although progress was made in FFY 2020, not all MPO self-certifications include the Equal Employment Opportunity language. Self-certifications by the State and the MPOs are important components of the STIP and TIP development process and are necessary to support the federal planning finding and the STIP approval, as required in 23 CFR § 450.220 and 23 CFR § 450.336. These statements certify that the statewide and metropolitan planning processes are being carried out in accordance with applicable requirements. The State and the MPOs have completed these self-certifications, and FHWA and FTA have reviewed them to support this planning finding. However, not all citations reflect current laws and regulations. MassDOT must submit all updated self-certifications to FHWA and FTA by January 31, 2021.

FHWA and FTA have determined the STIP is fiscally constrained. Additionally, FHWA and FTA issued a joint conformity finding on October 15, 2020 stating that the FFY 2021-2025 TIPs and Metropolitan Transportation Plans are in conformity with the State Implementation Plan, are consistent with the Clean Air Act, and are consistent with the Environmental Protection Agency's conformity regulations as stated in 40 CFR Parts 51 and 93.

FHWA and FTA have jointly determined that the FFY 2021-2025 STIP substantially meets requirements and is hereby approved, subject to the Corrective Action to be resolved by January 31, 2021. In support of our determination, attached is a planning finding that contains additional recommendations and observations to help strengthen the transportation planning and program development process.

Approval of the STIP does not constitute project or grant approval. Both FHWA and FTA may need additional information on some of the projects in the approved STIP when a project agreement or grant submission approval is requested.

We look forward to the continued cooperation of you and your staff in efforts to carry out the statewide and metropolitan planning processes in an effective manner.

Sincerely,

Jeffrey H. McEwen, P.E. Division Administrator Federal Highway Administration

Peter Butler Regional Administrator Federal Transit Administration

 cc: Jonathan L. Gulliver, Highway Division Administrator, MassDOT Massachusetts Regional Planning Agencies Ariel Garcia, Environmental Protection Specialist, EPA Region 1 Sharon Weber, Massachusetts DEP



Federal Highway Administration MA Division 55 Broadway, 10th Floor Cambridge, MA 02142-1093 617-494-3675 617-494-3355 (fax) Federal Transit Administration Region I 55 Broadway, Suite 920 Cambridge, MA 02142-1093 617-494-2055 617-494-2865 (fax)

October 15, 2020

David J. Mohler Executive Director Office of Transportation Planning Massachusetts Department of Transportation 10 Park Plaza Boston, MA 02116

Subject: Massachusetts Air Quality Conformity Determination

Dear Mr. Mohler:

The Federal Highway Administration (FHWA) and the Federal Transit Administration (FTA) have completed our air quality conformity reviews for the Federal Fiscal Years (FFY) 2021 Transportation Improvement Programs (TIPs) and their associated FFY 2020-2040 Metropolitan Transportation Plans (MTPs) for each of the Metropolitan Planning Organizations (MPOs) in Massachusetts. A FHWA/FTA air quality conformity determination is required pursuant to the U.S. Environmental Protection Agency's (EPA) Transportation Conformity Rule stated in 40 CFR Parts 51 and 93, and the U.S. Department of Transportation's Metropolitan Planning Rule stated in 23 CFR Part 450.

Under the 1997 8-Hour Ozone National Ambient Air Quality Standard (NAAQS) all of Massachusetts was designated as being in moderate nonattainment but was separated into two nonattainment areas: the Eastern Massachusetts Ozone Nonattainment Area and the Western Massachusetts Ozone Nonattainment Area. As of July 20, 2012, all of Massachusetts, except for Dukes County, is unclassifiable/attainment for the 2008 8-Hour Ozone NAAQS, and as of April 6, 2015, the 1997 ozone standard is revoked for transportation conformity purposes. Dukes County is an isolated rural non-attainment area under the 2008 ozone standard. In 2002, EPA approved the re-designation of the City of Springfield, City of Lowell, City of Waltham, and City of Worcester as attainment areas under the carbon monoxide NAAQS; those areas are currently under a limited maintenance plan.

The transportation conformity regulation at 40 CFR § 93.109 sets forth the criteria and procedures for determining conformity. The conformity criteria for MTPs and TIPs include latest planning assumptions, latest emissions model, consultation, transportation control measures, and emissions budget and/or interim emissions. For the 1997 ozone NAAQS areas, transportation conformity for MTPs and TIPs can be demonstrated without a regional emissions analysis, per 40 CFR § 93.109(c). Because of the approved limited maintenance plan for the Cities of Lowell, Waltham, Springfield, and Worcester, a regional emissions analysis for carbon monoxide is not required pursuant to 40 CFR § 93.109(e). As no regional emission analysis is required for

conformity determinations, there is no requirement to use the latest emissions model, or budget or interim emissions tests.

Under the Massachusetts SIP and the Massachusetts conformity regulations, the MassDEP is required to issue a finding of concurrence or non-concurrence with the conformity determinations made by the MPOs. The MassDEP issued its finding of concurrence on September 30, 2020. Additionally, Region 1 of the EPA reviewed the TIPs, MTPs and the air quality analyses, and via e-mail on September 14, 2020, stated that they support a positive transportation conformity finding.

Based on FHWA and FTA's joint evaluation of the TIPs and MTPs and the input received from MassDEP and EPA, FHWA and FTA have determined that the TIPs and MTPs are in conformity with the goals of the SIP, are consistent with the Clean Air Act, and are consistent with the EPA conformity regulations as stated in 40 CFR Parts 51 and 93. The conformity determination of the MTPs and TIPs will remain in effect until such time as a new determination is required by 40 CFR § 93.104.

If you have any questions or comments, please contact Cassandra Ostrander (FHWA) at (617) 494-3113 or Leah Sirmin (FTA) at (617) 494-2459.

Sincerely,

Jeffrey H. McEwen, P.E. Division Administrator Federal Highway Administration Peter Butler Regional Administrator Federal Transit Administration

 cc: Jonathan L. Gulliver, Highway Division Administrator, MassDOT Massachusetts Regional Planning Agencies Ariel Garcia, EPA Region 1 Eric Rackauskas, EPA Region 1 Sharon Weber, Massachusetts DEP

FHWA Massachusetts Division/FTA Region 1 Review Documentation in support of the FHWA/FTA PLANNING FINDING and approval of the MASSACHUSETTS DEPARTMENT OF TRANSPORTATION FFY 2021-2025 STATEWIDE TRANSPORTATION IMPROVEMENT PROGRAM

Introduction

In order to approve the Statewide Transportation Improvement Program (STIP), including Transportation Improvement Programs (TIPs) contained by reference or directly in the STIP, the Federal Highway Administration (FHWA) and the Federal Transit Administration (FTA) must make a finding that the STIP and TIPs are based on a transportation planning process that meets the requirements of 23 U.S.C. §§ 134 and 135, 49 U.S.C. §§ 5303 and 5304, and 23 CFR § 450 and that the TIPs are consistent with the metropolitan transportation plans produced by the continuing and comprehensive transportation process carried on cooperatively by the metropolitan planning organizations (MPOs), the State(s), and the public transit operator(s).

The statewide and metropolitan planning finding is based on the self-certification statements submitted by MassDOT and the MPOs under 23 CFR § 450.220 and 23 CFR § 450.336. It is also based upon review of supporting documentation, routine FHWA/FTA involvement in the statewide and metropolitan planning processes, public involvement, and fiscal constraint determination.

This documentation supports the planning finding for Massachusetts Department of Transportation's (MassDOT's) Federal Fiscal Year (FFY) 2021-2025 STIP and the incorporated TIPs for the following ten MPOs and three regional transportation planning organizations (RTPOs): Berkshire MPO, Boston Region MPO, Cape Cod MPO, Central Massachusetts MPO, Franklin TPO, Martha's Vineyard TPO, Merrimack Valley MPO, Montachusett MPO, Nantucket TPO, Northern Middlesex MPO, Old Colony MPO, Pioneer Valley MPO, and Southeast Massachusetts MPO.

Corrective Actions, Recommendations and Observations of the Planning Process

The below table identifies the Corrective Actions, Recommendations, and Observations that have been identified by FHWA and FTA. Corrective Actions are defined as items that do not meet statutory and regulatory requirements and require an action by MassDOT. Recommendations are items that meet statutory and regulatory requirements but represent opportunities to improve the transportation planning processes. Recommendations are optional and do not require action by MassDOT. However, FHWA and FTA encourage MassDOT to submit an Action Plan for the below Corrective Action and Recommendations by December 15, 2020.

FINDING	TOPIC	DESCRIPTION / OBSERVATION
Corrective Action	Self-	MassDOT and each MPO shall make sure all self-
	Certifications	certification statements are up-to-date and all
		citations reflect current laws and regulations.
		This is a carry-over corrective action from the FFY
		2020-2024 Federal Planning Finding. Although
		progress was made in FFY 2020, not all MPO self-
		certifications include the Equal Employment
		Opportunity language. Self-certifications by the State
		and the MPOs are important components of the STIP
		and TIP development process and are necessary to support the federal planning finding and the STIP
		approval, as required in 23 CFR § 450.220 and 23
		CFR § 450.336. These statements certify that the
		statewide and metropolitan planning processes are
		being carried out in accordance with applicable
		requirements. The State and the MPOs have
		completed these self-certifications, and FHWA and
		FTA have reviewed them to support this planning
		finding. However, not all citations reflect current
		laws and regulations.
		MassDOT must submit all undeted salf contifications
		MassDOT must submit all updated self-certifications to FHWA and FTA by January 31, 2021.
Recommendation	Transit Project	There continue to be problems with how FTA-funded
Recommendation	Listings	transit projects show up in the project listings in the
	8-	STIP. These problems may be linked to the electronic
		system used to develop and maintain the STIP and
		TIP project listings for FTA funds, but, regardless of
		the method used, full information, as required in 23
		CFR 450.218(i), needs to be consistently provided
		for all projects in the STIP.
		Mass DOT should work with its partners to answer all
		MassDOT should work with its partners to ensure all FTA-funded projects are shown in the STIP with
		clear and accurate project descriptions and identify
		all proposed categories of federal funds anticipated to
		be used on a given project.
Recommendation	Virtual Public	In addition to formally adopting the Virtual Public
	Involvement	Involvement (VPI) innovation under FHWA's Every
		Day Counts initiative, MassDOT has been able to
		leverage lessons learned from peer agencies to
		advance its own tools and techniques to support
		public involvement. This includes developing
		Standard Operating Procedures and other resources to

Recommendation	Virtual Public Involvement	support consistent use and implementation. Further, MassDOT was able to seamlessly transition to virtual meeting platforms to host remote public meetings because of COVID-19 statewide travel bans and public health mandates. As work continues to advance with VPI, MassDOT should ensure its tools and overall public involvement process are fully accessible to all members of the public. MassDOT should update its Public Participation Plan to reflect its new VPI approaches used within its
		transportation planning process, including information on its specific VPI tools.
Recommendation	Planning and Environmental Linkages	Coordination between MassDOT's Office of Transportation Planning staff and Environmental Services staff is encouraged. Opportunities exist to introduce environmental considerations early in the planning process and to use documented planning information to inform the environmental review process. Corridor studies developed in planning should involve close coordination with environmental staff to ensure duplication of effort is minimized.
Recommendation	CMAQ Consultation	MassDOT should ensure all projects programmed in the STIP and TIPs proposing to use CMAQ funding have been approved by the CMAQ Consultation Committee.
Recommendation	FTA Planning Funding	MassDOT has a large unexpended balance of FTA statewide planning funds (5304 funds). These funds have historically been obligated in grants as they become available each year, but there has been minimal work charged to those grants, resulting in the accumulation of a large balance. MassDOT should consider the broad range of planning needs in the state and identify priority areas that can utilize the available funds in a timely manner. FTA remains available to provide guidance and assistance, as necessary, to accomplish this.
Recommendation	Fiscal Constraint	There continues to be communication challenges between MassDOT's Office of Transportation Planning and Federal Aid Programming and Reimbursement Office staff, which has led to end-of- year obligation limitation and STIP fiscal constraint issues. MassDOT should continue to work on

improving coordination between OTP and FAPRO. MassDOT should hold monthly meetings between OTP, FAPRO and FHWA during Q3 and Q4 and come up with a plan for tracking actual vs. programmed obligations to ensure the STIP remains fiscally constrained throughout the year. The STIP and TIPs must be fiscally constrained per 23 CFR §
450.218 and 23 CFR § 450.326.

Conclusion and Finding

In accordance with 23 CFR § 450, and based upon the MassDOT and MPO self-certifications of their statewide and metropolitan transportation planning processes and federal agency routine involvement in the transportation planning processes, FHWA and FTA hereby make the following determinations, pending resolution of the above corrective action:

- Projects in the FFY 2021-2025 STIP are based on a planning process that substantially meets the requirements of 23 U.S.C. §§ 134 and 135, 49 U.S.C. §§ 5303 and 5304, and Subparts A, B, and C of 23 CFR § 450, and other applicable requirements.
- The metropolitan TIPs are based on a continuing, comprehensive transportation planning process carried on cooperatively by the State, MPOs, and transit operators in accordance with the provisions of 23 U.S.C. §§ 134 and 135 and 49 U.S.C. §§ 5303-5305, and subparts A, B, and C of 23 CFR § 450.



2021-2025 State Transportation Improvement Program

August 5, 2020

I am pleased to present the Massachusetts Department of Transportation's State Transportation Improvement Program (STIP) for Federal Fiscal Years (FFYs) 2021-2025. This five-year program will help to realize the Baker/Polito Administration's vision of a transportation system that supports a strong economy, protects our natural environment, and enhances the quality of life and health of our residents and visitors to Massachusetts.

This document was developed in partnership with our Metropolitan Planning Organizations (MPOs), which includes input from individuals, public agencies, and our state and federal partners. To accomplish our transportation goals, the STIP invests nearly \$8.3 billion for roadways, bridges, bicycle and pedestrian facilities, and public transportation over the next five federal fiscal years.

MassDOT continually strives to improve the quality and transparency of the information we provide, and we appreciate your input on this document.

Sincerely,

Stephanie Pollack Secretary & CEO



Acknowledgments

This 3C certification document is the culmination of a year-long effort by the Commonwealth's Metropolitan Planning Organizations, regional planning agencies, regional transit authorities, the Massachusetts Bay Transportation Authority (MBTA), the MassDOT Highway and Rail and Transit Divisions, MassDOT Federal Aid Programming and Reimbursement Office and the Office of Transportation Planning.

This report was funded in part through grants from the Federal Highway Administration, Federal Transit Administration, and the U.S. Department of Transportation. The views and opinions of the Massachusetts Department of Transportation expressed herein do not necessarily state or reflect those of the U.S. Department of Transportation.

Table of Contents

Notice of Nondiscrimination Rights and Protections to Beneficiaries	4
Certifications	10
STIP development	15
Funding the STIP	20
Highway funding overview	25
Transit funding overview	40
Programming the STIP	45
Federal Emphasis Areas	48
Performance-Based Planning	48
Public participation in STIP development	72
Operating and maintaining the transportation system	78
Fiscal constraint	82
Status of FFY 2020 investments	103
Air quality	108
Greenhouse gas impacts	109
Public comment	115
2021-2025 investment tables	116
APPENDIX A: Air Quality Conformity Determination	220
APPENDIX B: STIP Amendment/Adjustment Procedures	228
APPENDIX C: Operations and Maintenance	234

Notice of Nondiscrimination Rights and Protections to Beneficiaries

Federal "Title VI/Nondiscrimination" Protections

The Massachusetts Department of Transportation (MassDOT) operates its programs, services, and activities in compliance with federal nondiscrimination laws including Title VI of the Civil Rights Act of 1964 (Title VI), the Civil Rights Restoration Act of 1987, and related statutes and regulations. Title VI prohibits discrimination in federally assisted programs and requires that no person in the United States of America shall, on the grounds of race, color, or national origin (including limited English proficiency), be excluded from participation in, be denied the benefits of, or be otherwise subjected to discrimination under any program or activity receiving federal assistance. Related federal nondiscrimination laws administrated by the Federal Highway Administration, the Federal Transit Administration, or both prohibit discrimination on the basis of age, sex, and disability. These protected categories are contemplated within MassDOT's Title VI Programs consistent with federal interpretation and administration. Additionally, MassDOT provides meaningful access to its programs, services, and activities to individuals with limited English proficiency, in compliance with US Department of Transportation policy and guidance on federal Executive Order 13166.

State Nondiscrimination Protections

MassDOT also complies with the Massachusetts Public Accommodation Law, M.G.L. c 272 §§ 92a, 98, 98a, prohibiting making any distinction, discrimination, or restriction in admission to or treatment in a place of public accommodation based on **race**, **color**, **religious creed**, **national origin**, **sex**, **sexual orientation**, **disability**, or **ancestry**. Likewise, MassDOT complies with the Governor's Executive Order 526, section 4 requiring all programs, activities, and services provided, performed, licensed, chartered, funded, regulated, or contracted for by the state shall be conducted without unlawful discrimination based on **race**, **color**, **age**, **gender**, **ethnicity**, **sexual orientation**, **gender identity or expression**, **religion**, **creed**, **ancestry**, **national origin**, **disability**, **veteran's status** (including Vietnam-era veterans), or **background**.

Additional Information

To request additional information regarding Title VI and related federal and state nondiscrimination obligations, please contact:

MassDOT, Title VI Specialist, Office of Diversity and Civil Rights 10 Park Plaza Boston, MA 02116 857-368-8580 TTY: 857-368-0603 MASSDOT.CivilRights@state.ma.us

Complaint Filing

To file a complaint alleging a violation of Title VI or related federal nondiscrimination law, contact the Title VI Specialist (above) within 180 days of the alleged discriminatory conduct.

To file a complaint alleging a violation of the state's Public Accommodation Law, contact the Massachusetts Commission Against Discrimination within 300 days of the alleged discriminatory conduct at:

Massachusetts Commission Against Discrimination (MCAD) One Ashburton Place, 6th Floor Boston, MA 02109 617-994-6000 TTY: 617-994-6196

Translation

English: If this information is needed in another language, please contact the MassDOT Title VI Specialist at 857-368-8580.

Portuguese: Caso esta informação seja necessária em outro idioma, favor contar o Especialista em Título VI do MassDOT pelo telefone 857-368-8580.

Spanish: Si necesita esta información en otro idioma, por favor contacte al especialista de MassDOT del Título VI al 857-368-8580.

Chinese Simplified: (mainland & Singapore): 如果需要使用其它语言了解信息,请 联系马萨诸塞州交通部(MassDOT)《民权法案》第六章专员,电话857-368-8580。

Chinese Traditional: (Hong Kong & Taiwan): 如果需要使用其它語言了解信息,請 聯繫馬薩諸塞州交通部(MassDOT)《民權法案》第六章專員,電話857-368-8580。

Russian: Если Вам необходима данная информация на любом другом языке, пожалуйста, свяжитесь со специалистом по Титулу VI Департамента Транспорта штата Массачусетс (MassDOT) по тел: 857-368-8580.

Haitian Creole: Si yon moun vle genyen enfòmasyon sa yo nan yon lòt lang, tanpri kontakte Espesyalis MassDOT Title VI la nan nimewo 857-368-8580.

Vietnamese: Nếu quý vị cần thông tin này bằng tiếng khác, vui lòng liên hệ Chuyên viên Luật VI của MassDOT theo số điện thoại 857-368-8580.

French: Si vous avez besoin d'obtenir une copie de la présente dans une autre langue, veuillez contacter le spécialiste du Titre VI de MassDOT en composant le 857-368-8580.

Italian: Se ha bisogno di ricevere queste informazioni in un'altra lingua si prega di contattare lo Specialista MassDOT del Titolo VI al numero 857-368-8580.

Khmer: ប្រសិនបើលោក-អ្នកត្រូវការបកប្រែព័ត៌មាននេះ សូមទាក់ទកអ្នកឯកទេសលើដំពូកទី6 របស់MassDot តាមរយ:េខទូរស័ព្ទ 857-368-8580

:Arabic إن كنت بحاجة إلى هذه المعلومات بلغة أخرى، يُرجى الاتصال بأخصائي الفقرة السادسة على الهاتف 857-368-8580

ADA / 504 Notice of Nondiscrimination

The Massachusetts Department of Transportation (MassDOT) does not discriminate on the basis of disability in admission to its programs, services, or activities; in access to them; in treatment of individuals with disabilities; or in any aspect of their operations. MassDOT also does not discriminate on the basis of disability in its hiring or employment practices.

This notice is provided as required by Title II of the Americans with Disabilities Act of 1990 (ADA) and Section 504 of the Rehabilitation Act of 1973. Questions, complaints, or requests for additional information regarding ADA and Section 504 may be forwarded to:

Office of Diversity and Civil Rights Massachusetts Department of Transportation 10 Park Plaza – 3rd floor Boston, MA 02116-3969

Phone: 857-368-8580 TTY: 857-368-0603 Fax: 857-368-0602 Email: MASSDOT.CivilRights@state.ma.us

Office hours: 9:00 am to 5:00 pm

This notice is available from the Office of Diversity and Civil Rights in large print, on audio tape, and in Braille upon request.

Certifications

Self-Certification for the Commonwealth of Massachusetts

Compliance with Applicable Federal Regulation

In accordance with 23 CFR 450.220 (a), the Massachusetts Department of Transportation hereby certifies that its statewide transportation planning process is addressing major issues facing the Commonwealth, and its non-urbanized areas, and is being carried out in accordance with all applicable requirements including:

- 23 USC 134 and 135, 49 USC Sections 5303 and 5304, and this subpart;
- Title VI of the Civil Rights Act of 1964, as amended (42 USC 2000 d-1) and the Title VI assurance (23 USC Section 324) and 49 CFR part 21;
- 49 USC 5332, prohibiting discrimination on the basis of race, color, creed, national origin, sex, or age, in employment or business opportunity;
- Section 1101 (b) of the FAST Act (Public Law. 112-141) and 49 CFR 26 regarding the involvement of Disadvantaged Business Enterprises in US DOT funded projects;
- 23 CFR part 230 regarding implementation of an equal employment opportunity program on federal and federal aid highway construction contracts;

- The provisions of the Americans with Disabilities Act of 1990 (42 USC 12101 et. seq.) and 49 CFR parts 27, 37, and 38;
- Sections 174 and 175 (c) and (d) of the Clean Air Act, as amended {42 USC 7504, 7506 (c) and (d)} and 40 CFR part 93;
- The Older Americans Act, as amended by 42 USC 6101 prohibiting on the basis of age in programs and activities receiving Federal financial assistance;
- Section 324 of Title 23 USC regarding prohibition of discrimination based on gender;
- Section 504 of the Rehabilitation Act of 1973 (29 USC 794) and 49 CFR part 27, regarding discrimination against individuals with disabilities;
- Anti-lobbying provisions found at 49 USC part 20 and 23 CFR 630.112;

Additionally, in accordance with 23 CFR 450.336 (a), each Metropolitan Planning Organization has certified that its Transportation Improvement Program complies with the above requirements.

1/1

Stephanie Pollack Secretary & CEO

Date

11

Financial Constraint

The financial plan contained herein is financially constrained; it ensures that the State Transportation Improvement Program reflects the maintenance and operation of our roadway and bridge system. Transit funding also satisfies federal requirements related to financial constraint. Federal transit funds are programmed in the State Transportation Improvement Program based upon estimates of funding for which there is a reasonable expectation of availability.

Stephanie Pollack Secretary & CEO

Date

12

Certification of the State Transportation Improvement Program

Whereas, the 1990 Clean Air Act Amendments (CAAA) require Metropolitan Planning Organizations (MPO) within non-attainment areas and/or attainment areas with maintenance plans to perform air quality conformity determinations prior to the approval of transportation plans and transportation improvement programs, and at such other times as required by regulation;

Whereas, an air quality conformity determination for 2021-2025 was conducted with each MPO endorsing an amended Regional Transportation Plan, concluding with the Commonwealth providing a conformity analysis on each MPO's TIPs and an air quality conformity determination being documented and approved by FHWA, FTA, EPA and DEP;

Whereas, all regionally significant transportation projects in the 2021-2025 State Transportation Improvement Program are contained in the collection of 2020 Regional Transportation Plans by the Commonwealth's MPOs;

Whereas, the State has completed its review in accordance with Section 176(c) (4) of the Clean Air Act as amended in 1990 [42 U.S.C. 7251 (a)], and hereby certifies that the FFY 2021-2025 STIP is financially constrained and that the implementation of the STIP, each MPO's TIP, and each MPO's 2020 Regional Transportation Plan all satisfy the criteria specified in both 310 CMR 60.03 (12/30/1994) and 40 CFR Part 51 and 93 (8/15/1997);

Whereas, based on current federal requirements, the FFY 2021-2025 STIP is consistent with the air quality goals of the Massachusetts State Implementation Plan;

Therefore, in accordance with 23 CFR Part 450 Section 218 (Development and content of the Metropolitan Transportation Plan) of the May 27, 2016 Final Rules for Statewide and Metropolitan Planning, the Commonwealth hereby endorses the FFY 2021-2025 State Transportation Improvement Program.

leit

Stephanie Pollack Secretary & CEO Date

14

STIP development

Local communities and Regional Planning Agencies (RPAs) partner with the MassDOT Highway Division to plan, design, permit, and construct hundreds of highway, bridge, roadway, and intermodal investments annually. The MBTA and the fifteen (15) Regional Transit Authorities (RTAs) in Massachusetts, in cooperation with local officials and the MassDOT Rail and Transit Division, plan, develop, and implement transit investments. Together, these investments are listed in this document and constitute the State Transportation Improvement Program (STIP).

What is a Metropolitan Planning Organization (MPO)?

An MPO is a federally-mandated regional body made up of local, regional and state officials. The MPO is responsible for transportation planning and for programming investments using federal surface transportation funds. In Massachusetts, each MPO has at least four common members: MassDOT Secretary & CEO, who serves as chair; MassDOT Highway Division Administrator; a representative from the respective Regional Planning Agency (RPA); and one from the relevant RTA for each region. Other members of MPOs are typically elected officials from sub-regional sets of municipalities. The MPOs in Massachusetts can be seen on the next page in Figure 1.

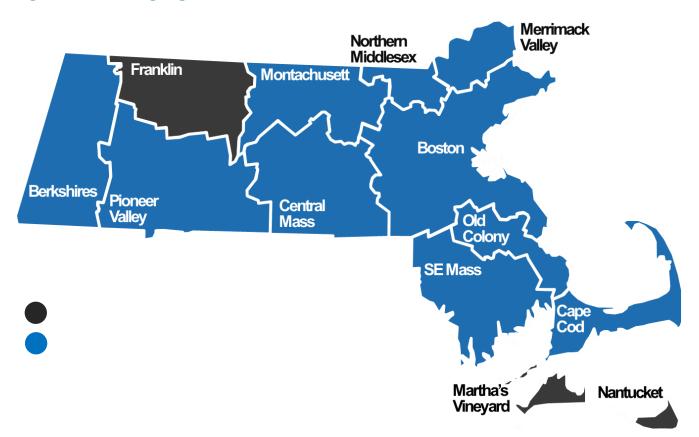


Figure 1 - Planning regions in Massachusetts

Are RPAs and MPOs the same thing?

RPAs and MPOs can be confusing because they encompass identical geographical boundaries in Massachusetts. The difference between MPOs and RPAs is that they serve different functions, and the terms should not be used interchangeably. A key distinction is that the MPO is the decision-making body

for a region that includes representatives from state agencies, RTAs, and municipalities. By contrast, MassDOT has a contracted agreement with each RPA to serve as staff to perform transportation planning, data collection and analysis that supports the MPO's decision-making. For the Boston MPO, the Central Transportation Planning Staff (CTPS) serve as the primary staff for the MPO. However, the Metropolitan Area Planning Council (MAPC), the Boston area RPA, also performs some of the MPO's planning and analysis functions.

What is a regional TIP?

Every year, each MPO region must prepare and update its Transportation Improvement Program (TIP), a five-year program of capital investments that reflects the needs of the regional transportation system. Under federal regulations, each TIP must be constrained to available funding; consistent with the respective region's long-range Regional Transportation Plan (RTP); and include an annual element or listing of investments to be advertised in the first year of the TIP. Like the STIP, the regional TIP is multimodal and has both a roadway and transit component.

How is the STIP developed?

The State Transportation Improvement Program (STIP) is a compilation of the thirteen regional TIPs prepared annually by the state's ten MPOs and three rural regional planning entities that function as MPOs, and statewide programs advanced by MassDOT. In accordance with 23 CFR 450.218, MassDOT includes each TIP "without change in the STIP", and it is a listing of priority transportation investments (highway and transit) listed by region and fiscal year.

The STIP is compiled annually by the MassDOT Office of Transportation Planning (OTP), in coordination with the MassDOT Highway Division, MassDOT Rail & Transit Division, the MPOs, the RTAs, and MassDOT's Federal Aid Programming and Reimbursement Office (FAPRO). The proposed STIP is then reviewed and approved by state and federal transportation and environmental agencies.

The STIP must be financially-constrained to the federal amounts allocated to Massachusetts. These investment lists undergo a comprehensive annual review and revision and are updated as needed throughout the Federal Fiscal Year (FFY) to reflect changes including cost variations, project readiness, or shifting priorities.




Figure 2 - Relationship between TIPs and the STIP

The STIP is also a subset of MassDOT and the MBTA's Capital Investment Plan (CIP). The CIP includes all investments using any funding source available to MassDOT or the MBTA, while the STIP only lists federally-aided investments*.

What is the STIP development timeline?

Figure 3 - STIP development timeline

Jan	•Financial guidance developed to guide MPOs and asset managers
Feb	 MassDOT provides regional target funding projections to MPOs so that they can prioritize investments
March	 MPOs choose preferred projects for their draft TIPs in partnership with stakeholders
April	MPOs release TIPs for public comment
May	 MassDOT compiles draft TIPs into the draft STIP and releases for public comment MPOs endorse respective TIPs
June	•MassDOT compiles the endorsed TIPs into the final STIP and transmits to approving partners at Federal Highway Administration (FHWA), Federal Transit Administration (FTA), U.S. Environmental Protection Agency (EPA) and Massachusetts Department of Environmental Protection (DEP)
Oct	MassDOT begins advertising projects in new FFY

*includes regionally significant projects

Funding the STIP

How are budgets set for the STIP?

MassDOT receives a funding "authorization" or estimate of total available federal funding from the Federal Highway Administration (FHWA). In recent years, this authorization has been approximately \$600 million, though this has increased under the Fixing America's Surface Transportation (FAST) Act (2015) authorizations. Each year, Congress reviews the highway authorization during its budgeting process and sets a ceiling on how much can be spent from that authorization. This ceiling, called an obligation limitation, establishes the most MassDOT can spend in federal funding each year.

A portion of the federal highway funding allocated to Massachusetts is automatically held for the repayment of the Commonwealth's Accelerated Bridge Program, which was a program that was established to significantly reduce the number of structurally deficient bridges statewide. Additionally, a certain amount of funding is dedicated for statewide activities such as planning and adjustments. Approximately one-third of the funds available are dedicated to MPOs for regional priority projects. This distribution is determined according to a formula that is primarily based on each MPO's road mileage and population. The formula for distribution among the MPOs was developed by the Massachusetts Association of Regional Planning Agencies (MARPA), and is known as the "MARPA formula." FTA Section 5307, 5337, and 5339 funds are directly apportioned to 12 of the 15 RTAs based on urbanized area population and the agreed-upon funding splits between other public transit agencies that fall into the Urbanized Zone Area (UZA). The other 3 "rural" RTAs are not direct recipients of FTA funding, instead receiving Section 5311 funds as sub recipients of MassDOT with funding splits based on formula.

What are the highway investment priorities and programs?

The 2021-2025 STIP continues the alignment of investments that are categorized the same way as they are in MassDOT and the MBTA's Capital Investment Plan (CIP). MassDOT and the MBTA's capital investment strategy focuses on priorities, programs and then projects. Below are the programs found in the STIP and organized by priority.

Reliability Investments

These investments maintain and improve the overall condition and reliability of the transportation system. Reliability programs address the following:

- Necessary routine and capital maintenance
- State of Good Repair projects designed primarily to bring asset conditions up to an acceptable level
- Asset management and system preservation projects

Bridge program

This program involves the maintenance, reconstruction and replacement of state and municipally owned bridges across the Commonwealth.

Interstate pavement program

This program is focused on resurfacing and performing related work on the interstate.

Non-interstate pavement program

This program involves resurfacing and performing related work on noninterstate roads owned by MassDOT.

Roadway improvements program

This program performs pot hole, fencing, guardrail, and sidewalk maintenance repairs and other related improvements on non-interstate, state owned roadways. This program also includes federally funded stormwater retrofit projects. This program is preventative in nature, and is necessary to maximize the useful life and condition of roadways.

Safety improvements program

This program, which is both state and federally funded, repairs traffic signals, highway lighting systems, impact attenuators, traffic signs and pavement markings.

Modernization Investments

Modernization investments enhance the transportation system to make it safer and more accessible while also accommodating growth. Modernization programs address the following:

- Compliance with federal mandates or other statutory requirements for safety and/or accessibility improvements
- Projects that go beyond State of Good Repair and substantially modernize existing assets
- Projects that provide expanded capacity to accommodate current or anticipated demand on existing transportation systems

Americans with Disabilities Act (ADA) retrofits program

This program improves the condition and accessibility of state owned sidewalks. This program is necessary to meet obligations identified under MassDOT's <u>ADA Transition Plan</u>.

Intersection improvements program

This program upgrades and improves traffic signals and intersections. This program is necessary to meet safety improvement targets.

Intelligent Transportation Systems program

This program supports innovative and new communication equipment and information technology systems (signs, cameras, sensors, etc.) designed to provide real time traffic information to residents and visitors. This program is necessary to improve our network of communication tools and to allow drivers to make better informed decisions regarding travel options.

Roadway reconstruction program

This program improves the overall condition of roads, by supporting both small and large state and municipal investments, and includes improvements to bicycle and pedestrian user spaces.

Expansion Investments

Expansion investments provide more diverse transportation options for communities throughout the Commonwealth. Expansion programs address the following:

- Projects that expand highway, transit and rail networks and/or services
- Projects that expand bicycle and pedestrian networks to provide more transportation options and address health and sustainability objectives

Bicycle and pedestrian program

This program constructs multi-use paths and other trails that are independent from a roadway. In addition, this program will meet future needs identified through ongoing statewide bicycle and pedestrian planning efforts in MassDOT's <u>Statewide Bicycle Plan</u> and <u>Statewide Pedestrian</u> <u>Plan</u>.

Capacity program

This program adds new connections or expands the existing transportation network.

Highway funding overview

As previously mentioned, MassDOT divides federal highway funding that it receives between "funding for regional priorities," which is allocated at the discretion of the MPOs for regional priority projects on the federal aid transportation system, and funding that is allocated at MassDOT's discretion for use primarily on the state-owned transportation system. Each MPO's regional target amount is composed of its respective share of Congestion Mitigation and Air Quality Improvement Program (CMAQ), Highway Safety Improvement Program (HSIP), Surface Transportation Block Program (STBG), and Transportation Alternatives Program (TAP) funding. Statewide funding that is allocated at MassDOT's discretion includes the above categories as well as additional sources.

Congestion Mitigation and Air Quality Improvement Program (CMAQ)

CMAQ provides a flexible funding source for transportation investments and programs to help meet the requirements of the federal Clean Air Act. Funding is available to help reduce congestion and improve air quality for areas that do not meet the National Ambient Air Quality Standards for ozone, carbon monoxide, or particulate matter (nonattainment areas) and for former nonattainment areas that are now in compliance (maintenance areas).

In Massachusetts, a portion of CMAQ funding is prioritized and programmed by the MPOs. Prior to programming, proposed CMAQ investments are reviewed by the CMAQ Consultation Committee, which is responsible for determining whether a project shows an air quality benefit and is eligible for CMAQ funding. The members of the Committee include representatives from MassDOT, Massachusetts Department of Environmental Protection (DEP), United States Department of Transportation (USDOT), U.S. Environmental Protection Agency (EPA), and the MPOs.

Highway Safety Improvement Program (HSIP)

The HSIP funds safety improvement investments to reduce the number and severity of crashes at dangerous locations. A highway safety improvement investment is any strategy, activity, or project on a public road that is consistent with each state's data-driven <u>State Strategic Highway Safety Plan (SHSP)</u> and corrects or improves a hazardous road location or addresses a highway safety problem.

National Highway Freight Program (NFP)

NFP was established in December 2015 through the FAST Act to improve the efficient movement of freight on the National Highway Freight Network (NHFN). The Commonwealth's Freight Plan was approved by FHWA on July 13, 2018. As the Freight Plan continues to develop, program sizes will be proposed in future STIPs according to need and appropriations.

National Highway Performance Program (NHPP)

NHPP provides support for the condition and performance of the National Highway System (NHS), including Interstate and non-Interstate routes and

bridges. These investments ensure that federal-aid funds in highway construction are on an eligible facility and support progress toward achievement of national performance goals for improving infrastructure condition, safety, mobility, or freight movement on the NHS, and that they are consistent with Metropolitan and Statewide planning requirements.

Surface Transportation Block Program (STBG)

STBG (formerly STP) provides flexible funding that may be used by locals, regions and states for projects to preserve and improve the conditions on, and performance of, any federal-aid highway, bridge, or tunnel, as well as for projects on any public road (except local roads and rural minor collectors), pedestrian and bicycle infrastructure, and transit capital projects, including intercity bus terminals. Fifty percent of a state's STBG funds are to be distributed to areas based on population (sub-allocated), with the remainder to be used in any area of the state. A portion of STBG funds (equal to 15 percent of a State's FY 2009 Highway Bridge Program apportionment) is to be set aside for bridges not on Federal-aid highways (off-system bridges), unless the Secretary determines the state has insufficient needs to justify this amount.

Transportation Alternatives (TA) Set-Aside Program

Transportation Alternatives (referred to as "TAP") is a competitive program that funds a variety of transportation investment types. The funds are split 50 percent each between a statewide allocation of the funds and nine of the MPOs in the Commonwealth (Berkshire, Franklin, Martha's Vineyard and Nantucket are too small in population per Moving Ahead for Progress in the 21st Century (MAP-21) to receive such funds). MassDOT prioritizes the use of these funds for Safe Routes to School investments sponsored by communities and the MPOs use their transportation evaluation criteria to select their TAP investments. MassDOT and the MPOs are not eligible project sponsors.

Highway Infrastructure Program (HIP)

HIP funds are new federal highway apportionments distributed to the Commonwealth in FFY 2018, 2019 and 2020. HIP is a flexible funding source with the same eligibility and similar sub-allocation to STBG funding, and also comes with its own obligation limitation.

Earmarks

Certain funding categories are investment-specific, i.e. funds are 'earmarked' only for use in the development of a particular investment. This practice has since ended in Congress, though some earmarks are still available for certain designated investments.

Transportation bond bill funding

The Massachusetts Legislature passes transportation bond bills to provide state resources for investments in our transportation system. This provides the Commonwealth with authorization to issue bonds to support transportation capital expenditures. Such expenditures include matching funds for federally-funded STIP investments, both highway and transit, and Chapter 90

reimbursement funds for local transportation projects. The Executive Office of Administration and Finance issues bonds at its discretion subject to legislative authorization in transportation bond bills and subject to overall "bond cap" limits on the Commonwealth's debt obligations.

On the following pages are the Highway funding tables presented by federal fiscal year.

				FFY
				2021(Proposed)
	Base Obligation Authority	\$621,541,829		
	Planned Redistribution Request	\$50,000,000		
	Total Non earmarked Funding Available	\$671,541,829	\$223,847,276	\$895,389,105
Planning/Adjustments	s/Pass-throughs	\$145,354,134	\$15,159,506	\$160,513,640
ABP GANS Repayment	1	\$82,375,000	\$0	\$82,375,000
Award Adjustments, Ch	ange Orders, etc.	\$24,246,000	\$5,754,000	\$30,000,000
Metropolitan Planning		\$10,008,876	\$2,502,219	\$12,511,095
State Planning & Resea	arch	\$20,431,055	\$5,107,764	\$25,538,819
Freight Plan Flex to Ra	il & Transit	\$2,245,872	\$561,468	\$2,807,340
Recreational Trails		\$1,186,729	\$296,682	\$1,483,411
Railroad Grade Crossin	igs	\$2,000,000	\$222,222	\$2,222,222
SRTS Education		\$1,280,602	\$320,151	\$1,600,753
Transit Grant Program		\$1,580,000	\$395,000	\$1,975,000
Regional Priorities				
Regional Share (%)	МРО	\$194,665,923	\$48,666,481	\$243,332,404
3.5596	Berkshire Region	\$6,929,328	\$1,732,332	\$8,661,660
42.9671	Boston Region	\$83,642,302	\$20,910,575	\$104,552,877
4.5851	Cape Cod	\$8,925,627	\$2,231,407	\$11,157,034
8.6901	Central Mass	\$16,916,663	\$4,229,166	\$21,145,829
2.5397	Franklin Region	\$4,943,930	\$1,235,983	\$6,179,913
0.3100	Martha's Vineyard	\$603,464	\$150,866	\$754,330
4.4296	Merrimack Valley	\$8,622,922	\$2,155,730	\$10,778,652
4.4596	Montachusett	\$8,681,322	\$2,170,330	\$10,851,652
0.2200	Nantucket	\$428,265	\$107,066	\$535,331
3.9096	Northern Middlesex	\$7,610,659	\$1,902,665	\$9,513,324
4.5595	Old Colony	\$8,875,793	\$2,218,948	\$11,094,741
10.8100	Pioneer Valley	\$21,043,386	\$5,260,847	\$26,304,233
8.9601	Southeastern Mass	\$17,442,261	\$4,360,565	\$21,802,827
Highway		\$331,521,772	\$75,886,202	\$407,407,974

Reliability		\$260,835,698	\$60,323,966	\$321,159,664
	Bridge	\$167,075,402	\$41,768,851	\$208,844,253
	Bridge Inspections	\$0	\$0	\$0
	Bridge Systematic Maintenance	\$8,000,000	\$2,000,000	\$10,000,000
	Bridge On-system NHS	\$122,260,389	\$30,565,097	\$152,825,486
	Bridge On-system Non-NHS	\$8,315,013	\$2,078,753	\$10,393,766
	Bridge Off-system	\$28,500,000	\$7,125,000	\$35,625,000
	Interstate Pavement	\$23,486,997	\$2,609,666	\$26,096,663
	Non-Interstate Pavement	\$51,289,751	\$12,822,438	\$64,112,189
	Roadway Improvements	\$2,847,532	\$711,883	\$3,559,415
	Safety Improvements	\$16,136,016	\$2,411,129	\$18,547,145
Modernization		\$44,109,106	\$8,917,993	\$53,027,099
	ADA Retrofits	\$1,328,848	\$332,212	\$1,661,060
	Intersection Improvements	\$15,186,839	\$1,687,427	\$16,874,266
	Intelligent Transportation Systems	\$7,593,419	\$1,898,355	\$9,491,774
	Roadway Reconstruction	\$20,000,000	\$5,000,000	\$25,000,000
Expansion		\$26,576,968	\$6,644,242	\$33,221,210
	Bicycle and Pedestrian	\$26,576,968	\$6,644,242	\$33,221,210
	Capacity	\$0	\$0	\$0



			FFY
			2022(Proposed)
	Obligation Authority (Federal Aid only)	Matching Funds	(Federal Aid + Match)
Base Obligation Authority	\$634,503,827		
Planned Redistribution Request	\$50,000,000		
Total Non-earmarked Funding Available	\$684,503,827	\$228,167,942	\$912,671,76
Planning/Adjustments/Pass-throughs	\$150,771,994	\$15,473,931	\$166,245,92
ABP GANS Repayment	\$86,470,000	\$0	\$86,470,00
Award Adjustments, Change Orders, etc.	\$25,530,442	\$6,058,821	\$31,589,26
Metropolitan Planning	\$10,008,876	\$2,502,219	\$12,511,09
State Planning & Research	\$20,431,055	\$5,107,764	\$25,538,81
Freight Plan Flex to Rail & Transit	\$2,245,872	\$561,468	\$2,807,34
Recreational Trails	\$1,186,729	\$296,682	\$1,483,41
Railroad Grade Crossings	\$2,000,000	\$222,222	\$2,222,22
SRTS Education	\$1,319,020	\$329,755	\$1,648,77
Transit Grant Program	\$1,580,000	\$395,000	\$1,975,00
Regional Priorities			
Regional Share (%)MPO	\$198,629,796	\$49,657,449	\$248,287,24
3.5596 Berkshire Region	\$7,070,426	\$1,767,607	\$8,838,03
42.9671 Boston Region	\$85,345,463	\$21,336,366	\$106,681,82
4.5851 Cape Cod	\$9,107,375	\$2,276,844	\$11,384,21
8.6901 Central Mass	\$17,261,128	\$4,315,282	\$21,576,41
2.5397 Franklin Region	\$5,044,601	\$1,261,150	\$6,305,75
0.3100 Martha's Vineyard	\$615,752	\$153,938	\$769,69
4.4296 Merrimack Valley	\$8,798,505	\$2,199,626	\$10,998,13
4.4596 Montachusett	\$8,858,094	\$2,214,524	\$11,072,61
0.2200 Nantucket	\$436,986	\$109,246	\$546,23
3.9096 Northern Middlesex	\$7,765,631	\$1,941,408	\$9,707,03
4.5595 Old Colony	\$9,056,526	\$2,264,131	\$11,320,65
10.8100 Pioneer Valley	\$21,471,881	\$5,367,970	\$26,839,85
8.9601 Southeastern Mass	\$17,797,428	\$4,449,357	\$22,246,78
Highway	\$335,102,036	\$77,223,252	\$412,325,28

Reliability		\$235,056,567	\$54,168,956	\$289,225,523
	Bridge	\$148,582,031	\$37,145,508	\$185,727,539
	Bridge Inspections	\$14,320,000	\$3,580,000	\$17,900,000
	Bridge Systematic Maintenance	\$8,000,000	\$2,000,000	\$10,000,000
	Bridge On-system NHS	\$94,900,000	\$23,725,000	\$118,625,000
	Bridge On-system Non-NHS	\$2,862,031	\$715,508	\$3,577,539
	Bridge Off-system	\$28,500,000	\$7,125,000	\$35,625,000
	Interstate Pavement	\$21,521,072	\$2,391,230	\$23,912,302
	Non-Interstate Pavement	\$48,044,371	\$12,011,093	\$60,055,464
	Roadway Improvements	\$939,394	\$234,849	\$1,174,243
	Safety Improvements	\$15,969,699	\$2,386,277	\$18,355,976
Modernization		\$73,742,435	\$16,478,538	\$90,220,973
	ADA Retrofits	\$0	\$0	\$0
	Intersection Improvements	\$14,090,911	\$1,565,657	\$15,656,568
	Intelligent Transportation Systems	\$7,515,153	\$1,878,788	\$9,393,941
	Roadway Reconstruction	\$52,136,371	\$13,034,093	\$65,170,464
Expansion		\$26,303,034	\$6,575,759	\$32,878,793
	Bicycle and Pedestrian	\$26,303,034	\$6,575,759	\$32,878,793
	Capacity	\$0	\$0	\$0



Federal Fiscal Year 2023				
		Obligation Authority (Federal Aid only)	Matching Funds	FFY 2023(Proposed) (Federal Aid + Match)
	Base Obligation Authority	\$647,736,142		
	Planned Redistribution Request	\$50,000,000		
	Total Non-earmarked Funding Available	\$697,736,142	\$232,578,714	\$930,314,856
Planning/Adjustment	s/Pass-throughs	\$138,458,426	\$11,802,279	\$150,260,705
ABP GANS Repaymer	nt	\$89,510,000	\$0	\$89,510,000
Award Adjustments, Cl	nange Orders, etc.	\$12,383,176	\$2,938,744	\$15,321,920
Metropolitan Planning		\$10,008,876	\$2,502,219	\$12,511,095
State Planning & Rese	arch	\$20,431,055	\$5,107,764	\$25,538,819
Recreational Trails		\$1,186,729	\$296,682	\$1,483,411
Railroad Grade Crossin	ngs	\$2,000,000	\$222,222	\$2,222,222
SRTS Education		\$1,358,590	\$339,648	\$1,698,238
Transit Grant Program		\$1,580,000	\$395,000	\$1,975,000
Regional Priorities				
Regional Share (%)	МРО	\$202,968,036	\$50,742,009	\$253,710,045
3.5596	Berkshire Region	\$7,224,850	\$1,806,213	\$9,031,063
	Boston Region	\$87,209,479	\$21,802,370	\$109,011,849
4.5851	Cape Cod	\$9,306,287	\$2,326,572	\$11,632,859
8.6901	Central Mass	\$17,638,125	\$4,409,531	\$22,047,657
2.5397	Franklin Region	\$5,154,779	\$1,288,695	\$6,443,474
0.3100	Martha's Vineyard	\$629,201	\$157,300	\$786,501
4.4296	Merrimack Valley	\$8,990,672	\$2,247,668	\$11,238,340
4.4596	Montachusett	\$9,051,563	\$2,262,891	\$11,314,453
0.2200	Nantucket	\$446,530	\$111,632	\$558,162
3.9096	Northern Middlesex	\$7,935,238	\$1,983,810	\$9,919,048
4.5595	Old Colony	\$9,254,328	\$2,313,582	\$11,567,910
10.8100	Pioneer Valley	\$21,940,845	\$5,485,211	\$27,426,056
8.9601	Southeastern Mass	\$18,186,139	\$4,546,535	\$22,732,674
Highway		\$356,309,681	\$81,946,454	\$438,256,134
<u>Reliability</u>		\$250,151,107	\$57,605,484	\$307,756,591

	Bridge	\$156,106,388	\$39,026,597	\$195,132,985
	Bridge Inspections	\$0	\$0	\$0
	Bridge Systematic Maintenance	\$8,629,176	\$2,157,294	\$10,786,470
	Bridge On-system NHS	\$109,161,525	\$27,290,381	\$136,451,906
	Bridge On-system Non-NHS	\$9,815,687	\$2,453,922	\$12,269,609
	Bridge Off-system	\$28,500,000	\$7,125,000	\$35,625,000
	Interstate Pavement	\$23,099,879	\$2,566,653	\$25,666,532
	Non-Interstate Pavement	\$52,735,946	\$13,183,987	\$65,919,933
	Roadway Improvements	\$1,067,642	\$266,911	\$1,334,553
	Safety Improvements	\$17,141,252	\$2,561,337	\$19,702,589
Modernization		\$79,152,251	\$17,589,389	\$96,741,640
	ADA Retrofits	\$1,308,707	\$327,177	\$1,635,884
	Intersection Improvements	\$15,830,450	\$1,758,939	\$17,589,389
	Intelligent Transportation Systems	\$7,478,324	\$1,869,581	\$9,347,905
	Roadway Reconstruction	\$54,534,770	\$13,633,693	\$68,168,463
Expansion		\$27,006,323	\$6,751,581	\$33,757,904
	Bicycle and Pedestrian	\$27,006,323	\$6,751,581	\$33,757,904
	Capacity	\$0	\$0	\$0



Federal Fiscal Year 2024				
		Obligation Authority (Federal Aid only)	Matching Funds	FFY 2024(Proposed) (Federal Aid + Match)
	Base Obligation Authority	\$661,244,412		
	Planned Redistribution Request	\$50,000,000		
	Total Non-earmarked Funding Available	\$711,244,412	\$237,081,471	\$948,325,883
Planning/Adjustment	s/Pass-throughs	\$142,974,185	\$11,812,469	\$154,786,654
ABP GANS Repaymer	nt	\$93,985,000	\$0	\$93,985,000
Award Adjustments, Cl	nange Orders, etc.	\$12,383,176	\$2,938,744	\$15,321,920
Metropolitan Planning		\$10,008,876	\$2,502,219	\$12,511,095
State Planning & Rese	arch	\$20,431,055	\$5,107,764	\$25,538,819
Recreational Trails		\$1,186,729	\$296,682	\$1,483,411
Railroad Grade Crossin	ngs	\$2,000,000	\$222,222	\$2,222,222
SRTS Education		\$1,399,349	\$349,837	\$1,749,186
Transit Grant Program		\$1,580,000	\$395,000	\$1,975,000
Regional Priorities				
Regional Share (%)	МРО	\$205,628,284	\$51,407,071	\$257,035,355
3.5596	Berkshire Region	\$7,319,544	\$1,829,886	\$9,149,430
42.9671	Boston Region	\$88,352,510	\$22,088,128	\$110,440,638
4.5851	Cape Cod	\$9,428,262	\$2,357,066	\$11,785,328
8.6901	Central Mass	\$17,869,304	\$4,467,326	\$22,336,629
2.5397	Franklin Region	\$5,222,342	\$1,305,585	\$6,527,927
0.3100	Martha's Vineyard	\$637,448	\$159,362	\$796,810
4.4296	Merrimack Valley	\$9,108,510	\$2,277,128	\$11,385,638
4.4596	Montachusett	\$9,170,199	\$2,292,550	\$11,462,749
0.2200	Nantucket	\$452,382	\$113,096	\$565,478
3.9096	Northern Middlesex	\$8,039,243	\$2,009,811	\$10,049,054
4.5595	Old Colony	\$9,375,622	\$2,343,905	\$11,719,527
10.8100	Pioneer Valley	\$22,228,418	\$5,557,104	\$27,785,522
8.9601	Southeastern Mass	\$18,424,500	\$4,606,125	\$23,030,625
Highway		\$362,641,944	\$83,402,789	\$446,044,732
<u>Reliability</u>		\$254,596,647	\$58,629,213	\$313,225,860

	Bridge	\$158,880,679	\$39,720,170	\$198,600,849
	Bridge Inspections	\$14,320,000	\$3,580,000	\$17,900,000
	Bridge Systematic Maintenance	\$8,756,680	\$2,189,170	\$10,945,850
	Bridge On-system NHS	\$97,343,275	\$24,335,819	\$121,679,094
	Bridge On-system Non-NHS	\$9,960,724	\$2,490,181	\$12,450,905
	Bridge Off-system	\$28,500,000	\$7,125,000	\$35,625,000
	Interstate Pavement	\$23,510,405	\$2,612,267	\$26,122,672
	Non-Interstate Pavement	\$53,673,064	\$13,418,266	\$67,091,330
	Roadway Improvements	\$1,086,616	\$271,654	\$1,358,270
	Safety Improvements	\$17,445,883	\$2,606,856	\$20,052,739
Modernization		\$80,558,929	\$17,901,984	\$98,460,913
	ADA Retrofits	\$0	\$0	\$0
	Intersection Improvements	\$16,111,786	\$1,790,198	\$17,901,984
	Intelligent Transportation Systems	\$7,500,402	\$1,875,101	\$9,375,503
	Roadway Reconstruction	\$56,946,741	\$14,236,685	\$71,183,426
Expansion		\$27,486,368	\$6,871,592	\$34,357,960
	Bicycle and Pedestrian	\$27,486,368	\$6,871,592	\$34,357,960
	Capacity	\$0	\$0	\$0



Federal Fiscal Year 2025				
		Obligation Authority (Federal Aid only)	Matching Funds	FFY 2025(Proposed) (Federal Aid + Match)
	Base Obligation Authority	\$675,034,391		
	Planned Redistribution Request	\$50,000,000		
	Total Non-earmarked Funding Available	\$725,034,391	\$241,678,130	\$966,712,521
Planning/Adjustment	s/Pass-throughs	\$171,174,185	\$11,812,469	\$182,986,654
ABP GANS Repaymer	nt	\$122,185,000	\$0	\$122,185,000
Award Adjustments, Cl	nange Orders, etc.	\$12,383,176	\$2,938,744	\$15,321,920
Metropolitan Planning		\$10,008,876	\$2,502,219	\$12,511,095
State Planning & Rese	arch	\$20,431,055	\$5,107,764	\$25,538,819
Recreational Trails		\$1,186,729	\$296,682	\$1,483,411
Railroad Grade Crossin	ngs	\$2,000,000	\$222,222	\$2,222,222
SRTS Education		\$1,399,349	\$349,837	\$1,749,186
Transit Grant Program		\$1,580,000	\$395,000	\$1,975,000
Regional Priorities				
Regional Share (%)	MPO	\$200,827,858	\$50,206,965	\$251,034,823
	Berkshire Region	\$7,148,668	\$1,787,167	\$8,935,836
	Boston Region	\$86,289,907	\$21,572,477	\$107,862,383
	Cape Cod	\$9,208,158	\$2,302,040	\$11,510,198
8.6901	Central Mass	\$17,452,142	\$4,363,035	\$21,815,177
	Franklin Region	\$5,100,425	\$1,275,106	\$6,375,531
	Martha's Vineyard	\$622,566	\$155,642	\$778,208
4.4296	Merrimack Valley	\$8,895,871	\$2,223,968	\$11,119,839
4.4596	Montachusett	\$8,956,119	\$2,239,030	\$11,195,149
0.2200	Nantucket	\$441,821	\$110,455	\$552,277
	Northern Middlesex	\$7,851,566	\$1,962,891	\$9,814,457
	Old Colony	\$9,156,746	\$2,289,187	\$11,445,933
	Pioneer Valley	\$21,709,491	\$5,427,373	\$27,136,864
8.9601	Southeastern Mass	\$17,994,377	\$4,498,594	\$22,492,971
Highway		\$353,032,348	\$81,192,711	\$434,225,058
<u>Reliability</u>		\$247,850,127	\$57,075,606	\$304,925,733

	Bridge	\$154,670,523	\$38,667,631	\$193,338,154
	Bridge Inspections	\$0	\$0	\$0
	Bridge Systematic Maintenance	\$7,992,276	\$1,998,069	\$9,990,345
	Bridge On-system NHS	\$109,087,033	\$27,271,758	\$136,358,791
	Bridge On-system Non-NHS	\$9,091,214	\$2,272,804	\$11,364,018
	Bridge Off-system	\$28,500,000	\$7,125,000	\$35,625,000
	Interstate Pavement	\$22,887,406	\$2,543,045	\$25,430,451
	Non-Interstate Pavement	\$52,250,789	\$13,062,697	\$65,313,486
	Roadway Improvements	\$1,057,822	\$264,456	\$1,322,278
	Safety Improvements	\$16,983,587	\$2,537,777	\$19,521,364
Modernization		\$78,424,210	\$17,427,602	\$95,851,812
	ADA Retrofits	\$1,296,669	\$324,167	\$1,620,836
	Intersection Improvements	\$15,684,842	\$1,742,760	\$17,427,602
	Intelligent Transportation Systems	\$7,301,650	\$1,825,413	\$9,127,063
	Roadway Reconstruction	\$54,141,049	\$13,535,262	\$67,676,311
Expansion		\$26,758,011	\$6,689,503	\$33,447,514
	Bicycle and Pedestrian	\$26,758,011	\$6,689,503	\$33,447,514
	Capacity	\$0	\$0	\$0

Transit funding overview

The Federal Transit Administration (FTA) provides financial assistance to develop new transit systems and improve, maintain, and operate existing systems. FTA funds are provided directly to the MBTA and Regional Transit Authorities (RTAs) throughout the Commonwealth. The federal funding sources are presented below:

Urbanized Area Formula Grant - Section 5307

5307 program funds are used for public transportation capital and operating assistance and for transportation-related planning. Eligible activities include planning, engineering design, capital investments in bus and bus-related activities, crime prevention and security equipment, construction of maintenance and passenger facilities, and capital investments in new and existing fixed guideway systems including rolling stock, the overhaul and rebuilding of vehicles, track, signals, communications, and computer hardware and software.

Fixed-Guideway Capital Investment Grants – Section 5309

5309 provides grants for new and expanded rail, bus rapid transit, and ferry systems that reflect local priorities to improve transportation options in key corridors. This program includes a category known as core capacity projects, which expand capacity by at least 10% in existing fixed-guideway transit corridors that are already at or above capacity today, or are expected to be at or above capacity within five years.

Enhanced Mobility of Seniors and Individuals with Disabilities -Section 5310

5310 program funds are used to improve mobility for seniors and individuals with disabilities. FTA provides financial assistance for transportation services that are planned, designed, and carried out to meet the special transportation needs of elderly individuals and individuals with disabilities in all areas—urbanized, small urban, and rural.

MassDOT administers the Section 5310 program through a single application process that includes Section 5310, 5339 and the Commonwealth funded Mobility Assistance Program (MAP). A committee advises MassDOT by reviewing and scoring applications for funding under 5310 and MAP. Once applicants are selected, MassDOT develops the program of projects and submits the Section 5310 application to FTA.

Formula Grant for Rural Areas - Section 5311

5311 program funds are used to enhance access for people in nonurbanized areas to health care, shopping, education, employment, public services, and recreation. They are also used to assist in the maintenance, development, improvement, and use of public transportation systems in non-urbanized areas.

State of Good Repair Grants - Section 5337

5337 is a formula-based State of Good Repair program dedicated to repairing and upgrading the nation's rail transit systems along with high-

intensity motor bus systems that use high-occupancy vehicle lanes, including bus rapid transit (BRT).

Bus and Bus Facilities - Section 5339

5339 program funds are used to replace, rehabilitate, and purchase buses and related equipment as well as construction of bus-related facilities.

In addition, the Commonwealth and local entities provide the required match to federal funds from the following sources:

Regional Transit Authority Capital Assistance – RTACAP

RTACAP are state funds primarily used for RTA capital projects, including matching funds for federally funded projects.

Mobility Assistance Program - MAP

MAP funds are state capital dollars to transit agencies, councils on aging, and private non-profits for the purchase of vehicles to be used in the provision of transportation services to the elderly and persons with disabilities. MAP is administered by MassDOT under the Section 5310 program through an application process.

State Contract Assistance - SCA

SCA funds are state operating assistance for transit, provided through the Commonwealth Transportation Fund (CTF) and the Massachusetts Transportation Trust Fund (MTTF). These funds are used for operating expenditures through contracts between the RTAs and MassDOT's Rail and Transit Division.

Transportation Development Credits - TDC

FHWA and FTA allow states to substitute certain previously financed toll investments for the state matching funds that are required for federal projects. This permits states to use TDCs, commonly known as Toll Credits, to match federal funds.

Local Funds

These funds include any local contributions to transit operations.

Transit provider	2021 2025 total funding programmed:
Berkshire Regional Transit Authority	\$5,070,914
Brockton Area Transit	\$47,085,000
Cape Ann Transit Authority	\$16,981,603
Cape Cod Regional Transit Authority	\$62,351,717
Franklin Regional Transit Authority	\$4,157,500
Greater Attleboro-Taunton Regional Transit Authority	\$53,957,052
Lowell Regional Transit Authority	\$65,731,539
Massachusetts Bay Transportation Authority	\$3,088,285,527
Merrimack Valley Regional Transit Authority	\$48,932,755
MetroWest Regional Transit Authority	\$24,740,636
Montachusett Regional Transit Authority	\$31,927,500
Nantucket Regional Transit Authority	\$8,272,820
Pioneer Valley Regional Transit Authority	\$127,572,723
Southeastern Regional Transit Authority	\$85,351,278
Vineyard Transit Authority	\$27,955,000
Worcester Regional Transit Authority	\$101,595,895
MassDOT	\$184,113,449
Total	\$3,984,082,908

Note: Total funding programmed includes federal, state and local sources

Programming the STIP

How is a TIP developed?

Development of a TIP is a cooperative effort among MPO members, communities, and elected officials. MPO staff and MassDOT jointly manage the roadway, bridge and intermodal portion of the TIP. The Office of Transportation Planning (OTP) and the MassDOT Highway Division District Offices generally represent the MassDOT Secretary & CEO and the MassDOT Highway Division Administrator during the development of the TIP. The Chief Engineer, Highway Engineering, Right of Way, and Environmental departments participate in the development of each regional TIP through an annual "TIP Readiness Day" in which recommendations are made to each MPO's staff concerning proposed investments.

As projects progress through the development process, funding must be identified in order for them to be constructed. MassDOT and our MPO partners utilize an evaluation process to consider the merits of each project. MPOs use established Transportation Evaluation Criteria to score projects, while MassDOT utilizes asset management systems and an evaluation system which was established in 2016. This evaluation system is multimodal and was an outcome of the Project Selection Advisory Council which was established by the Legislature. After evaluation, MPOs convene to choose projects for their respective regional TIPs. Stakeholders are encouraged to participate in the project prioritization process, as well as, community-based organizations and social service agencies, to ensure that the views and opinions of all transportation users are considered in the decision making process.

The TIP development process begins with a public announcement and solicitation of investments from community partners to be recommended for TIP programming. Based on the scoring of projects and public input, each MPO and MassDOT develop a preliminary proposal of highway investments to be funded. For transit, each RTA works with MPO staff and MassDOT to develop a preliminary proposal for transit projects to be funded. The boards for each respective MPO comments on these proposals, makes changes as needed, and votes to release the proposals for a twenty-one day public comment period. During this time, the TIP is reviewed by each MPO's advisory committee who provide feedback. Finally, each MPO meets to formally endorse its TIP.

How does MassDOT involve the public?

Since the STIP is a compilation of regional TIPs – containing both state and regional projects – MassDOT utilizes the public outreach program of the MPOs to gain feedback and hear regional perspectives. Once the STIP is assembled, a draft version is published on MassDOT's website: <u>https://www.mass.gov/service-details/state-transportation-improvement-program-stip</u> and MPOs are requested to inform their stakeholders of the opportunity to comment. The STIP webpage provides an option for members of the public to sign up for notifications of changes to the STIP, which is an important resource for the Commonwealth's residents to remain informed and up to date on transportation projects throughout the Commonwealth. After the close of a 21-day comment period, MassDOT

summarizes and considers all comments received, and includes the comments received in the Appendix of the STIP.

How are projects added or removed from the STIP?

The STIP is a "living" document and is likely to be modified by individual MPOs during the course of the year. Modifications require formal MPO endorsement, including a public comment period for a TIP "amendment," a process that can take up to twelve weeks. In some cases, however, the change can be accomplished through a TIP "adjustment," with MPO member consensus. MPO staff advise on which procedure is needed based on each MPO's bylaws. Once an adjustment or amendment occurs on a regional TIP, it is transmitted to MassDOT to adjust or amend the STIP. Following STIP modification, MassDOT requests approval from our federal partners. Should MassDOT need to amend the STIP for investments that do not appear on a regional TIP, a public comment period is commenced for twenty one days, and the amendment is posted to the MassDOT STIP webpage. For more information on MassDOT's STIP amendment and adjustment procedures, please see Appendix B.

To be notified about STIP amendments, please sign-up through the STIP webpage located at: <u>https://www.mass.gov/service-details/state-transportation-improvement-program-stip.</u>

Federal Emphasis Areas

Performance-Based Planning

Performance-based planning refers to the process of tracking progress toward achieving critical transportation goals, including safety, the condition of both roadway and transit infrastructure, travel time reliability, and congestion, among others. The establishment of performance targets helps MassDOT make strategic decisions and identify the most crucial transportation needs in Massachusetts.

The transition to performance-based planning was established under MAP-21 and is continued under the current federal transportation authorization, "Fixing America's Surface Transportation" (FAST Act). Since the passage of the FAST Act in 2015, the Federal Highway Administration (FHWA) has published several rules in the Federal Register related to the National Performance Management Measure Regulations, which assess the performance of federal funding programs and the planning process. Additionally, the Federal Transit Administration (FTA) has developed rules to establish a systematic process for tracking and improving both public transportation capital assets and transit safety. These rules establish a set of performance measures for state DOTs and Metropolitan Planning Organizations (MPOs) to adhere to. MassDOT, through OTP and the Office of Performance Management and Innovation (OPMI), consistently works with a sub-committee of representatives from the Transportation Manager's Group (TMG) on the implementation of performance-based planning. The sub-committee facilitated the development and adoption of the Commonwealth's "Performance Based Planning and Programming Agreement" by and among MassDOT, the MPOs, TPOs and RTAs in the Commonwealth. The sub-committee coordination facilitated MPO adoption of MassDOT's safety measures (PM1) in February 2018, 2019 and 2020.

Sub-committee work also aided with the establishment of measures addressing pavement and bridge condition (PM2) and system performance targets (PM3), which were submitted as part of MassDOT's baseline federal reporting on October 1, 2018 and subsequently adopted by the MPOs by November 30, 2018. A more detailed description of how each measure was set is outlined in the sections below.

In addition to establishing Federal performance targets, MassDOT develops an annual performance management report entitled Tracker containing performance targets developed on the state level. The <u>2019 Tracker Report</u> summarizes MassDOT's performance for Fiscal Year 2019 (July 2018 through June 2019). Performance is reported by its four operational divisions: Highway, Aeronautics, Registry of Motor Vehicles, Rail & Transit, and the MBTA. MassDOT uses the data and performance targets within this report to make strategic decisions and to size funding programs for the Capital Investment Plan (CIP).

Note: The Transportation Managers Group (TMG) includes representatives from each of the RPAs in the Commonwealth who convene regularly to discuss pertinent transportation planning topics. This meeting is attended by OTP, FHWA and FTA.

The national performance goals for the Federal highway programs are as follows:

Safety

• To achieve a significant reduction in traffic fatalities and serious injuries on all public roads.

Infrastructure condition

• To maintain the highway infrastructure asset system in a state of good repair

Congestion reduction

• To achieve a significant reduction in congestion on the National Highway System

System reliability

· To improve the efficiency of the surface transportation system

Freight movement and economic vitality

 To improve the national freight network, strengthen the ability of rural communities to access national and international trade markets, and support regional economic development

Environmental sustainability

• To enhance the performance of the transportation system while protecting and enhancing the natural environment

Reduced project delivery delays

 To reduce project costs, promote jobs and the economy, and expedite the movement of people and goods by accelerating project completion by eliminating delays in the project development and delivery process, including reducing regulatory burdens and improving agencies' work practices The Federal Highway Administration's (FHWA) Performance Measures (PM) established under MAP-21 and continued under the FAST Act are described below:

FHWA Performance Measures	Targets	Next Target Setting Deadline (MassDOT)
	-Serious Injuries/Fatalities	Established August 30, 2017
Safety (PM1)	by Calendar Year, (five year rolling averages and	Updated February 28, 2020
	rates per 100m VMT)	Interval: Each Calendar Year
		Established May 20, 2018
NHS Bridge and Pavement Condition (PM2)	-% pavement lane miles, % bridge deck in good and poor condition	Mid-Performance Period Reporting Deadline:* October 1, 2020
		Interval: 2 and 4 yrs.
	-truck travel time reliability (TTTR) and level of travel	
	time reliability (LOTTR) -peak hour excessive	Established May 20, 2018
CMAQ and Freight	delay (PHED) by	Mid-Performance Period
(PM3)	Urbanized Zone Area	Reporting Deadline*: October 1,
	(UZA)	2020
	-% non SOV travel by UZA	Interval: 2 and 4 yrs
	-air pollutant emissions	Interval: 2 and 4 yrs.

*MassDOT may adjust PM2 and PM3 targets within the midperformance period progress report due by October 1, 2020.

Safety Performance Measures (PM1)

In all safety categories, MassDOT has established a long-term target of "Toward Zero Deaths" consistent with FHWA goals and through MassDOT's Performance Measures Tracker. MassDOT will be establishing safety targets for MPOs to consider for adoption each calendar year. While MPOs are not required by FHWA to report on annual safety performance targets, FHWA guidelines require MPOs to adopt MassDOT's annual targets or perennially establish their own.

The safety measures that MassDOT established for calendar year (CY) 2020, and adopted by all thirteen (13) MPOs in February 2020, are as follows:

- 1) **Fatalities:** The target number of fatalities for CY 2020 is 347, down from an average of 357 fatalities for the years 2013–2017.
- 2) Rate of Fatalities per 100 million VMT: The target fatality rate for CY 2020 is 0.56, down from a 0.59 average for years 2013–2017.
- 3) **Serious Injuries:** The target number of incapacitating injuries for CY 2020 is 2,689, down from the average of 2,810 for years 2013–2017.
- 4) Rate of Serious Injuries per 100 million VMT: The incapacitating injury rate target for CY 2020 is 4.30 per year, down from the 4.84 average rate for years 2013–2017.
- 5) Total Number of Combined Serious Injuries and Fatalities for Non-Motorized Modes: The CY 2020 target number of fatalities and incapacitating injuries for non-motorists is 505 per year, down from the average of 518 for years 2013-2017.

In January 2019, MassDOT updated its <u>Strategic Highway Safety Plan</u>, which provides a new framework for reducing fatalities and serious injuries on the state's surface transportation network and assists in identifying emphasis areas to address safety concerns.

Moving forward, MassDOT, along with the MPOs, is actively seeking to improve data collection and methodology for bicycle and pedestrian vehicle miles traveled (VMT) counts, and to continue analyzing crash clusters and counts that include both motorized and non-motorized modes in order to address safety issues at these locations. Part of the effort to mitigate safety concerns at conflict points included coordination with our regional partners on MassDOT's <u>Statewide</u> <u>Bicycle Plan</u> and <u>Statewide Pedestrian Plan</u>, which are now complete. The local and regional agencies in the Commonwealth are key partners in identifying safety needs and implementing recommendations outlined in each of these plans.

Safety Investments

MassDOT, the MPOs and our municipal partners have continued investing in "Complete Streets," bicycle and pedestrian, intersection and safety improvements in both the Capital Investment Plan (CIP) and Statewide Transportation Improvement Program (STIP) that address increasing mode share while incorporating safety mitigation elements into projects. In the FFY 2021-2025 STIP there is approximately \$176.7 million in Highway Safety Improvement Program (HSIP) investments that have been identified. Although a portion of HSIP funding is programmed within MassDOT's Safety Improvements program, much of it is dispersed across the Intersection Improvements and Roadway Reconstruction programs as well. Additionally, the MPOs fund HSIP projects using regional target funding.

The table below displays the total amount of HSIP funding programmed within each year of the STIP. Consistent with federal guidance on using HSIP funding to advance the goal areas identified in PM1 within the Safety Performance Measures Final Rule, MassDOT is committed to programming the annual HSIP apportionment to the extent practicable. However, it is important to note that the HSIP funding programmed is limited to annual obligation authority and available carryover balances, which is why sometimes the funding programmed may be greater than or less than the apportionment.

Year	Highway Safety Improvement Program (HSIP) Apportionment	HSIP Funding Programmed
2021	\$35,898,210	\$27,170,754
2022	\$36,646,852	\$28,672,349
2023	\$37,411,107	\$33,544,809
2024	\$38,191,301	\$46,634,323
2025	\$38,987,764	\$39,733,573
Total	\$187,135,234	\$176,726,297

Highlighted HSIP projects, FFY 2021-2025

2021

• 608574 - Burlington to Tyngsborough - Guide and Traffic Sign Replacement on a Section of US 3(\$6,279,568)

This project is for the updating and replacement of guide and traffic signs on US Route 3 and intersecting roadways from I-95 (MA 128) in Burlington to the Massachusetts/New Hampshire border in Tyngsborough.

2022

• 608563 - Swansea: Improvements on Route 6 (\$2,974,644) Work on this project will consist of traffic signal upgrades, geometric improvements, improved bicycle and pedestrian accessibility, signs, and pavement markings to improve these three high crash locations.

2023

• 608565 - Springfield Improvements on St. James Avenue at St. James Boulevard and Carew Street (\$5,874,552)

This project was selected as a top 200 crash cluster in the HSIP program and will include safety improvements at the project description location.

2024

 608572 - Dartmouth to Raynham - Guide and Traffic Sign Replacement on Sections of I-195 and I-495 (\$8,187,872)

This project will replace and update the guide and traffic signs on I-195 and I-495, including intersecting roadways, from Faunce Corner Road in Dartmouth to Route 24 in Raynham.

2025

• 608961 - Worcester - Intersection Improvements on Chandler Street and May Street (\$7,052,800)

Work on this project will consist of roadway alignment changes to improve sight distance; reduce crossing times for pedestrians and provide a bike lane for cyclists as well as lighting improvements.

Bridge & Pavement Performance Measures (PM2)

In May 2018, MassDOT adopted statewide targets for pavement and bridge condition. In setting these targets, MassDOT followed FHWA guidelines by measuring bridges and pavement condition using the 9-point National Bridge Inventory Standards (NBIS); the International Roughness Index (IRI); the presence of pavement rutting; and the presence of pavement cracking. Two-year and four-year targets were set for six individual performance measures: percent of bridges in good condition; percent of bridges in poor condition; percent of Interstate pavement in good condition; percent of Interstate pavement in poor condition; percent of non-Interstate pavement in good condition. All of the above performance measures are tracked in greater detail in MassDOT's <u>Transportation Asset</u> Management Plan (TAMP).

Targets for bridge-related performance measures were determined by identifying which bridge projects are programmed and projecting at what rate bridge conditions deteriorate. The bridge-related performance measures focus on the percentage of deck area, rather than the total number of bridges.

Targets for pavement-related performance measures were based on a single year of data collection, and thus were set to remain constant under the guidance of FHWA. These measures will be revisited at the 2-year mark (2020) utilizing three years of data for more informed target setting. MassDOT continues to measure pavement quality and to set statewide shortterm and long-term targets in the MassDOT Performance Management Tracker using the Pavement Serviceability Index (PSI), which differs from IRI. These measures and targets are used in conjunction with federal measures to inform program sizing and project selection.

Performance Measure	Baseline (2017)	2 year target (2020)	4 year target (2022)
Bridges in good condition	15.22%	15%	16%
Bridges in poor condition	12.37%	13%	12%
Interstate Pavement in good condition	74.2%	70%	70%
Interstate Pavement in poor condition	0.1%	4%	4%
Non-Interstate Pavement in good condition	32.9%	30%	30%
Non-Interstate Pavement in poor condition	31.4%	30%	30%

Bridge and Pavement Investments

To maintain the existing transportation system and to contribute to achieving the targets identified above, MassDOT's Highway Division invests a significant amount of funding to improve the reliability and efficiency of the overall roadway network - mainly by improving bridge and pavement conditions. The table below display the total amount of NHPP funding programmed (federal aid + match) within MassDOT's Interstate and non-Interstate Pavement Programs, and NHPP- on System funding programmed within MassDOT's Bridge Program in each year of the STIP.

Year	NHPP - Interstate Pavement Program	NHPP – Non-Interstate Pavement Program	NHPP-On System – Bridge Program
2021	\$25,997,533	\$64,047,337	\$157,523,689
2022	\$23,892,804	\$60,049,204	\$116,720,566
2023	\$25,585,201	\$65,909,269	\$137,738,910
2024	\$25,991,842	\$67,085,347	\$120,001,797
2025	\$25,379,376	\$65,305,061	\$137,212,799
Total	\$126,846,776	\$322,396,218	\$669,197,761

Reliability, Congestion, & Emissions Performance Measures (PM3)

Travel Time Reliability Performance Measures

PM3 contains two performance measures related to reliability: Level of Travel Time Reliability (LOTTR) and Truck Travel Time Reliability (TTTR). LOTTR is a reflection of the consistency or dependability of travel time on both Interstate and non-Interstate roadways and account for traffic incidents and unexpected delays. Per FHWA requirements, these measures are calculated through the ratio between the 80th percentile and the 50th percentile travel times along a given roadway segment at four time periods (morning peak, mid-day, evening peak, and weekend average). If the ratio between the 80th and 50th percentiles along a given segment is less than 1.50 at all four periods, that segment is "reliable" under the regulations. The LOTTR performance measure tracks the proportion of NHS segments, both Interstate and non-Interstate, that are reliable.

TTTR is similar to LOTTR, with the exceptions that 1) it is the ratio between the 95th and 50th percentile travel times, 2) applies only to the Interstate system, and 3) is reported as a single index statewide. FHWA requires TTTR to be measured separately from LOTTR to consider factors that are unique to the freight industry, such as the use of the system during all hours of the day and the need to factor in more extreme impacts to the system due to on-time arrival needs.

MassDOT followed FHWA regulations in measuring Level of Travel Time Reliability (LOTTR) on both the Interstate and non-Interstate NHS as well as Truck Travel Time Reliability (TTTR) on the Interstate system using the National Performance Management Research Dataset (NPMRDS) provided by FHWA. As this data set has but one year of consistent data, FHWA guidance has been to set conservative targets and to adjust future targets once more data becomes available. To that end, MassDOT's reliability performance targets are set to remain the same.

Measure	Baseline (2017)	2 year (2020)	4 year (2022)
Non-Interstate Level of Travel Time Reliability (LOTTR)	80%	80%	80%
Interstate LOTTR	68%	68%	68%
Truck Travel Time Reliability (TTTR)	1.85	1.85	1.85

Congestion Performance Measures

The two performance measures that FHWA classifies as considering congestion are peak hour excessive delay (PHED) and the percentage of non-single occupancy vehicle (SOV) travel. It is important to note that these measures are reported at the Urbanized Area (UZA) level for all UZAs with greater than 1 million inhabitants. For the Commonwealth, this measure currently only applies to the Boston UZA, which includes the Boston, Central Mass, Merrimack Valley, Montachusett, Northern Middlesex, Old Colony and Southeastern Mass MPOs and extends into New Hampshire and Rhode Island. Collectively, the states and MPOs serving the Boston UZA must agree on a single UZA-wide target.

The PHED measure refers to the annual hours of excessive delay per capita. The threshold for excessive delay is based on travel time on the National Highway System (NHS) at a speed of 20 miles per hour or 60% of the posted speed limit travel time, whichever is greater, and it is measured in 15-minute intervals. Although FHWA requires the morning peak travel hours to be defined as 6:00 – 10:00 am EST for PHED, they provide state DOTs flexibility for reporting the afternoon travel hours. Consistent with reporting guidelines, MassDOT chose to use 3:00 to 7:00 pm EST as the afternoon travel hour range since it was determined that this range experiences the highest amount of delay on the NHS. There is no comparable historical data for this performance measure, so the two- and four-year targets have been set to the current level of PHED and will be reevaluated in two years.

Non-SOV travel is defined as the percentage of individuals within the Boston UZA who commute to work using a mode of transportation other than a single occupancy vehicle, including carpool, van, public transportation, commuter rail, walking, bicycling, and telecommuting. MassDOT chose to track this performance measure using the American Community Survey (ACS) Journey to Work data from the U.S. Census Bureau. For the Boston UZA, the proportion of commuting by non-SOV has been steadily increasing, and the adopted targets reflect a conservative acceleration of that increase.

Measure	Current (2017)	2 year (2020)	4 year (2022)
Peak Hour Excessive Delay (PHED) in the Boston UZA	18.31	18.31	18.31
% non-SOV Travel in the Boston UZA)	33.6% (2016)	34.82%	35.46%

Emissions Reductions

The emissions reduction performance measure requires MassDOT to assess the Congestion, Mitigation, and Air Quality (CMAQ) Program through measuring reductions in on-road mobile source emissions. Emission reduction targets are based on the 2- and 4-year totals of emissions reductions in kilograms per day in air quality maintenance or non-attainment areas funded via the CMAQ program. In the Commonwealth, these areas are the cities of Lowell, Springfield, Waltham, and Worcester, and the Town of Oak Bluffs.

Measure	Current (2017)	2 year (2020)	4 year (2022)
Emissions Reductions	Baseline (FFY 14–17)	1,622 CO 497.9 Ozone	TBD CO (Springfield) 1.1 Ozone

CMAQ Investments

Improving travel time reliability, reducing emissions, and limiting congestion all require multifaceted solutions that involve more than just capital investments in the transportation system. That said, within the FFY 2021 – 2025 STIP, MassDOT has identified a number of strategic investments funded with CMAQ to contribute to these goals. A number of these investments, which are all expected to increase non-SOV travel and substantially reduce emissions, thereby contributing to achieving PM3 goal areas, are highlighted within the graphic below. Additionally, the table below displays the total amount of CMAQ funding programmed within each year of the STIP. While MassDOT is committed to programming the annual CMAQ apportionment to the extent practicable it is important to note that the CMAQ funding programmed is limited to annual obligation authority and available carryover balances.

Year	CMAQ Apportionment	CMAQ Funding Programmed
2021	\$68,005,407	\$67,846,769
2022	\$69,423,632	\$57,344,949
2023	\$70,871,433	\$53,422,552
2024	\$72,349,427	\$56,322,528
2025	\$73,858,245	\$42,428,611
Total	\$354,508,144	\$277,365,409

Highlighted CMAQ projects, FFY 2021-2025

2021

• 609411 - Fitchburg / Leominster: Twin Cities Rail Trail Phase II (\$10,253,651) This trail will provide connections between the Leominster town center and the Fitchburg Intermodal facility. Phase I was advertised in FFY 2019

2022

• 608422 - Sandwich: Construction of Shared Use Path Along Service Road from Route 130 to Chase Road (\$8,662,876) This project includes grading along a proposed gas line alignment that would serve as a base

This project includes grading along a proposed gas line alignment that would serve as a base for constructing this first phase of a multi-phase shared-use path project from Route 130 to Chase Road.

2023

• 608164 - Sudbury: Bruce Freeman Rail Trail Construction (\$13,402,143) This project involves construction of a 4.6 mile trail in Sudbury from the Concord Town line to Station Road. The proposed work includes improvements to two structures, as well as upgrades to several at-grade crossings.

2024

• 607349 - Wakefield / Lynnfield: Rail Trail Extension (\$11,080,749) This project extends from the Galvin Middle School in Wakefield north to the Lynnfield/Peabody Town Line, a distance of approximately 4.4 miles. The corridor is the southern section of the former Newburyport Railroad and will connect to Peabody and the regional Border to Boston Trail.

2025

• 607570 - Lee: Bikeway Phase I (\$6,459,604)

The Lee Bikeway, will be a 6.7 mile bikeway consisting of both on-road and off-road sections from the Stockbridge town line to the Lenox town line.

Transit Performance Measures

Transit Asset Management (TAM)

Transit Asset Management (TAM) is a performance-based planning approach that uses transit asset condition to guide the optimal prioritization of funding for public transportation capital assets. In line with provisions within the FAST Act, in 2016, FTA published the TAM Final Rule 49 USC 625 to help achieve a state of good repair (SGR) for public transit assets on a national basis. The following measures were established under the TAM Final Rule.

FTA Asset Categories	Performance Measures	Measure Type
Rolling Stock	The percentage of revenue vehicles (by type) that exceed the useful life benchmark (ULB)	Age-based
Equipment	The percentage of non-revenue service vehicles (by type) that exceed the ULB	Age-based
Facilities	The percentage of facilities (by group) that are rated less than 3.0 on the Transit Economic Requirements Model (TERM) Scale.	Condition-based
Infrastructure	The percentage of track segments (by mode) that have performance restrictions. Track segments are measured to the nearest 0.01 of a mile	Performance-based

Throughout 2018, MassDOT's Rail and Transit Division worked with Massachusetts' fifteen Regional Transit Authority (RTA) partners and the MBTA to incorporate these performance measures into Transit Asset Management (TAM) Plans. The RTAs utilized baseline levels from historical data and planned capital investments to set initial TAM targets. Fourteen out of fifteen RTAs have established their own TAM Plans, with one, the Franklin Regional Transit Authority, opting in to MassDOT's Tier II TAM Plan that is described below. The transit targets identified within these plans have been incorporated into their respective regions' Transportation Improvement Programs (TIPs). Performance measure target setting exercises are ongoing in coordination with MassDOT's Rail and Transit Division and MPO boards and will be revised based on projected capital investments.

Additionally, in December 2018, MassDOT's Rail & Transit Division completed its group TAM Plan, establishing targets for public transportation providers that own, operate, or manage a fleet of fewer than 100 vehicles (also known as Tier II providers). The following organizations are included in the MassDOT TAM Plan: Fall River Council on Aging; Franklin Regional Transit Authority; Kennedy Donovan Center, Inc.; Mashpee Wampanoag Tribe; Northeast Independent Living Center, Inc.; Sharon Council on Aging / Town of Sharon; Stoneham Council on Aging / Town of Stoneham; Town of Reading; and the Town of Swansea.

Elements of the TAM Plan include an inventory, condition assessment, and performance targets of capital assets (e.g. buses, vans, other vehicles, and facilities) for the participants of the plan. The table below summarizes the performance targets that were established within MassDOT's TAM Plan for Tier II providers.

Asset Category Performance Measure	FTA Asset Class	2019 Target	2020 Target	2021 Target
Revenue Vehicles				
Age – Percentage of revenue	BU – Bus	10%	10%	10%
vehicles within a particular asset class that have met or exceeded	CU – Cutaway	27%	30%	30%
their Useful Life Benchmark (ULB)	MB – Minibus	10%	10%	10%
	VN – Van	10%	10%	10%
Equipment	1		1	
Age – Percentage of vehicles that have met or exceed their Useful	Non-Revenue / Service Automobiles	100%	100%	33%
Life Benchmark (ULB)	Trucks & Other Rubber Tire Vehicles	80%	80%	66%
Facilities	·	·		
Condition – Percentage of facilities with a condition rating below 3.0 on the FTA Term Scale	Administrative / Passenger Facility	0%	0%	0%

Transit Safety

In July 2018, FTA published the Public Transportation Agency Safety Plan (PTASP) Final Rule. This requires certain public transportation operators that receive federal funds under FTA's Urbanized Area Formula Grants to develop safety plans that include the processes and procedures to implement Safety Management Systems (SMS). The PTASP rule is effective July 19, 2019 and all applicable transit providers must have PTASPs in place by July 20, 2020.

MassDOT's Rail & Transit Division is responsible for developing PTASPs for all public transportation operators that operate fewer than 100 vehicles in peak revenue service, with the exception of public transportation operators that receive funding solely under Sections 5310 and/or 5311, which are exempt. However, public transportation operators with fewer than 100 vehicles in peak revenue service may opt out of the state-developed PTASP and develop their own plan if they choose to do so.

MassDOT Rail & Transit Division recruited the assistance of a team of consultants to develop seven individual Agency Safety Plans for the following Regional Transit Authorities:

- Berkshire Regional Transit authority (BRTA)
- Brockton Area Transit Authority (BAT)
- Cape Ann Transit Authority (CATA)
- Greater Attleboro-Taunton Regional Transit Authority (GATRA)
- Lowell Regional Transit Authority (LRTA)
- Southeastern Region Transit Authority (SRTA)
- Worcester Regional Transit Authority (WRTA)

The Agency Safety Plans will be completed by May 31, 2020 and RTAs will present them to their respective Boards for approval between May and June of 2020.

Each PTASP must include the performance measures and Safety Management System (SMS) elements listed in the table below. In addition, PTASPs are required to include the following: approval by public transportation agencies' accountable executive and board of directors; an employee reporting program; criteria to address all applicable requirements and standards set forth in FTA's Public Transportation Safety Program and the National Public Transportation Safety Plan (NSP); and a process and timeline for conducting an annual review and update of the safety plan.

PTASP Components	Specific Elements	Description
Performance Measures	Fatalities	 Total number of reportable fatalities Rate per total vehicle revenue miles by mode
	Injuries	 Total number of reportable injuries Rate per total vehicle revenue miles by mode
	Safety Events	 Total number of reportable events Rate per total vehicle revenue miles by mode
	System Reliability (State of Good Repair)	Mean distance between major mechanical failures by mode

Safety Management System (SMS)	Safety Management Policy	 Safety objectives Confidential employee reporting program Organization accountabilities Designation of a Chief Safety Officer
	Safety Risk Management	 Processes for hazard identification Risk assignment Mitigation development
	Safety Assurance	 Safety performance reporting and measurement (all operators) Management of change (rail and large bus operators only) Continuous improvement (rail and large bus operators only)
	Safety Promotion	Comprehensive safety training programSafety communication

Models of Regional Planning Cooperation for Performance-Based Planning

MassDOT collaborates with our MPO partners and RTAs throughout the year, but most intensively through Massachusetts Association of Regional Planning Agencies (MARPA), including the Transportation Managers' Group (TMG) and the Massachusetts Association of Regional Transit Authorities (MARTA).

This collaboration has been formalized through the Performance-Based Planning and Programming Agreement endorsed by MassDOT, the MBTA, and all MPOs, TPOs, and RTAs across the Commonwealth, as required under 23 CFR 450.314(h). This agreement, officially endorsed by all parties in May 2019, establishes mutual responsibilities in carrying out performance-based planning in the following areas: developing and sharing performance management data, selection of performance targets, reporting of performance targets, and progress toward achieving targets.

Ladders of Opportunity

USDOT understands that transportation plays a critical role in building connections between individuals and economic opportunity. USDOT seeks to ensure that our national transportation system provides reliable, safe, and affordable ways to reach jobs, education, and other essential services. USDOT emphasizes the point that choices made regarding transportation infrastructure at the Federal, State, and local levels can revitalize communities, create pathways to work, and connect hardworking Americans to a better quality of life.

Public participation in STIP development

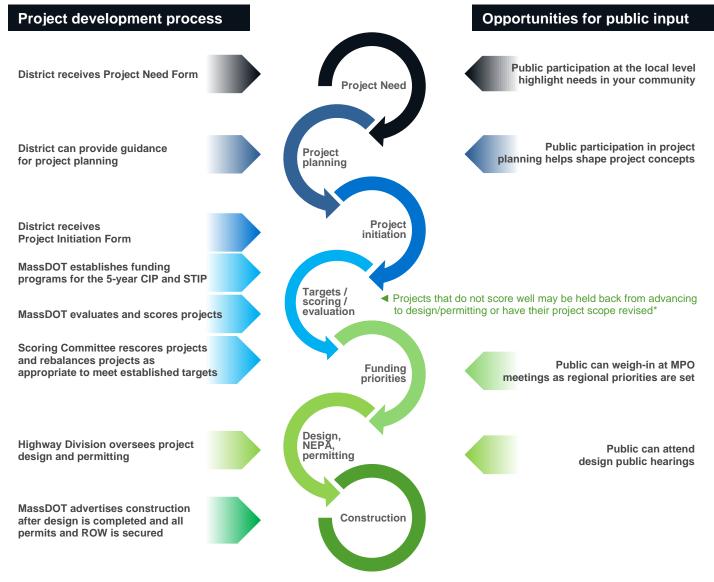
Over the course of the past year, the MPOs have held, or been a part of, many public meetings to discuss the development of their respective TIPs across the Commonwealth. These meetings provide an opportunity for members of the public, elected officials, and other stakeholders to weigh-in on regional priorities for transportation investments. Meetings took the form of advisory committee meetings, MPO meetings, participation in community events and festivals, and visioning workshops at local libraries. This extensive effort to include public input into TIP development at the regional level ensures that the Massachusetts' STIP (a compilation of the TIPs) is an improvement program that is informed by the priorities of regional partners, of communities, and of the public at large. Members of the public are encouraged to participate in the selection and programming of projects. Information about the TIP development process, schedule of workshops, and meetings are available on each of the MPO's websites, which can be accessed here: https://www.mass.gov/servicedetails/regional-planning Each of the MPOs utilizes their approved Public Participation Plan (PPP) to facilitate and guide participation at the regional level. PPPs document the process by which the MPOs conduct outreach, identify opportunities to engage the public in the transportation planning process, and outline procedures for the MPO to follow, such as notifications and comment periods. Each region has a public involvement strategy unique to their regional needs, priorities, and demographics. Title VI of the Civil Rights Act,

Environmental Justice, and the Americans with Disabilities Act are incorporated into the public involvement strategies, ensuring full accessibility to all members of the public. Enhanced consideration is paid to those who have historically been excluded from, or faced barriers to participating in, the transportation planning process.

MassDOT project development process

The project development process also includes opportunities for public engagement. Communities will formulate a project concept based on need, and before presenting the concept to MassDOT, are expected to engage residents and businesses to further refine the need for and goals of the project. The project is then presented to MassDOT for formal acceptance into the MassDOT Highway Division Project Development Process. Projects then proceed to design, where there are additional opportunities for the public to weigh-in at design public hearings.

Transit investments prioritized in this STIP are identified by the MBTA and RTAs in collaboration with local communities and MPOs utilizing their established planning processes. For RTAs, the MPO public participation process is utilized as their engagement mechanism.



* The targets/scoring/evaluation step was one of the recommendations of the Project Selection Advisory Council which was created by the General Court to assist MassDOT in creating uniform project selection criteria for transportation investments.

What is the role of advisory committees?

These committees advise the MPOs on transportation issues and play an active role in setting regional priorities in the TIP development process. The names of these groups vary among MPOs. Examples are: Joint Transportation Committee, Transportation Planning Advisory Group, Joint Transportation Planning Group. OTP is an active, though non-voting, member of these committees as they advise each MPO on regional priorities.

How does MassDOT work towards transportation equity?

Title VI and Environmental Justice

Title VI of the Civil Rights Act of 1964 (Title VI) states that "no person in the United States shall, on the grounds of race, color, or national origin, be excluded from participation in, be denied the benefits of, or be subjected to discrimination under any program or activity receiving Federal financial assistance." MassDOT's programs, services, and activities, including those related to project planning and development, comply with Title VI. In the context of STIP development, Title VI related activities include, but are not limited to: promoting public participation in the planning and design of transportation projects, removing barriers to participation, and working to avoid disparities in the distribution of transportation investments and the impacts created thereby. The integration of federal and state nondiscrimination obligations and principles into MassDOT's work is framed in the Title VI/Nondiscrimination Program(s) under which the agency operates.

Civil Rights (ODCR) webpage at <u>https://www.mass.gov/topics/diversity-civil-rights-in-transportation</u>.

The regional planning organizations and municipalities involved in transportation planning and project development activities also operate all programs, services, and activities in compliance with Title VI/Nondiscrimination obligations. This means that the local and regional efforts to promote and advance transportation initiatives and projects are developed and assessed in a manner mindful of Title VI/Nondiscrimination principles.

Additionally, MassDOT incorporates Environmental Justice (EJ) principles into project development activities that inform the development of the STIP. EJ analyses strive to quantify the impacts that low-income and minority individuals and communities face given the programs and policies advanced by an agency or organization. Disproportionately high adverse impacts on these populations may require active steps to minimize or mitigate those impacts. The transportation projects within the STIP have been analyzed according to these principles and the distribution of the universe of programmed projects and the specific elements of individual projects are designed to comply with EJ principles.

The Americans with Disabilities Act

Under Title II of the Americans with Disabilities Act (ADA), MassDOT's programs, services, activities, and facilities must be accessible to people with disabilities. In the STIP context, this accessibility obligation includes the transportation projects and plans reflected in the document and the public engagement processes, both regionally and statewide, related to these efforts. This means that public meetings must be held in accessible locations and materials must be made available in accessible formats. Any accessibility related requests can be directed to the point of contact identified in the Title VI Notice to Beneficiaries on page 4 of this document.

Operating and maintaining the transportation system

MassDOT, the MBTA and our regional transit partners strive to operate and maintain the existing transportation system we have. Given the unprecedented economic times facing the Commonwealth and our cities and towns as we address the impacts of COVID-19, the MassDOT Capital Investment Plan (CIP) will be a "maintenance of effort" plan focused on FY 2021 only. As the economic picture evolves, MassDOT will, in concert with guidance from the Executive Office for Administration and Finance (ANF), develop and publish a five year CIP that provides a complete roadmap of proposed investments for five years. It is anticipated that this effort will be undertaken beginning this fall.

The 2021 Capital Investment Plan (CIP) maintains the strategic approach to our portfolio investments focused on three priority areas of importance: system reliability, modernization, and capacity expansion. These priorities form the foundation of the statewide CIP as well as the STIP. While the CIP identifies all of the sources and uses of transportation funding programmed, the STIP specifically programs funding for federally-aided highway and transit projects that align with and promote the priorities outlined in the CIP.

MassDOT Highway Division capital investments total approximately \$1.4 billion for FY21 and a significant portion is allocated to improve the reliability and efficiency of the overall roadway network - mainly by improving bridge and pavement conditions. The FY 21 CIP maintains the increased investments in the Interstate and Non-Interstate pavement programs with \$247 million in FY 21; this increased investment in pavement was initiated in the past two CIPs.

The FY 21- CIP calls for approximately \$470 million for ongoing bridge repair and replacement, and also funds a Municipal Bridge Program with \$50 million over the five years (\$10 million in FY 21) for smaller, municipally owned bridges though ineligible for federal funding and chronically difficult to fund, are crucial for mobility and economic activity in smaller communities.

Updated five-year capital investments for the MBTA emphasize improved reliability as well as modernization and targeted growth of the transportation network, with an annual spending of approximately \$1.8 billion in state fiscal year 21. The programmed investments support the MBTA's strategic plan goals of accelerating state of good repair (SGR) investment; executing major modernization projects such as the red line/orange line improvement and asset management program including automatic train control and positive train control – ATC/PTC and including targeted investments in expansion of the system with the extension of rail service to the south coast through the funding of Phase 1 of the South Coast Rail program and the extension of Green Line service to Somerville and Medford through the Green Line Extension (GLX) program.

Within the reliability priority, approximately \$230 million in FY 21 is designated for the revenue vehicle program, which includes vehicle procurement and overhaul programs for bus, heavy rail, light rail, and commuter rail locomotives and coaches to address near term needs identified in the MBTA's Integrated Fleet

and Facilities Plan (IFFP). More than \$226 million in FY 21 is programmed for track, signal, and power projects on the transit and the commuter rail systems. Reliability investments also include approximately \$335 million in FY 21 for upgrades to stations and facilities. The MBTA's \$150 million in FY 21 for bridge and tunnel investments includes Orange line tunnel repairs, North Station Drawbridge, Merrimack River bridge, Gloucester Drawbridge replacement, and the Norfolk Avenue bridge.

MassDOT will continue to provide the Commonwealth's 15 Regional Transit Authorities with an aggregate total of \$20-35 million annually in capital assistance to further enhance their reliability of service. The FY 21 CIP calls for approximately \$13 million for vehicle replacement, \$14 million for facility and system modernization, \$2.1 million for facility and vehicle maintenance/replacement and \$3 million for replacement facilities. Through the Mobility Assistance program, MassDOT provides an additional \$50.2 million (\$10 million for FY 21) in state and federal funds to help communities purchase vehicles and transport senior citizens and customers with disabilities and another \$10 million (\$2 million per year) in Technical Assistance grants. Finally, MassDOT programs approximately \$2 million per year in Workforce Transportation Option grants to local communities that is supported by Congestion Mitigation Air Quality program funding.

Chapter 90

The Chapter 90 program entitles municipalities to receive reimbursement for capital improvement projects for highway construction, preservation, and improvements that create or extend the life of capital facilities. The funds can be used for maintaining, repairing, improving, or constructing town and county ways and bridges that qualify under the State Aid Highway Guidelines. Items eligible for Chapter 90 funding include roadways, sidewalks, right-of-way acquisition, shoulders, landscaping and tree planting, roadside drainage, street lighting, and traffic control devices. Each municipality in Massachusetts is granted an annual allocation of Chapter 90 reimbursement funding that it is eligible for, and the municipality can choose among any eligible infrastructure investments. There is currently \$200 million programmed for Chapter 90 in FY 21.

Fiscal constraint

What is fiscal constraint and year of expenditure?

Each year, MassDOT demonstrates and certifies that the STIP is in fiscal constraint by taking the beginning balances (previously unspent federal-aid); adding the estimated annual apportionments (additional funding provided by Congress annually), and subtracting the projected annual obligations (the investments identified in the STIP). The STIP is then found to be fiscally constrained in two ways: first, is that our investments do not exceed the annual STIP obligational authority (OA); second is that a zero or positive balance is maintained for each funding type (CMAQ, NHPP, STBG, etc.) for each year. OA is defined as the total amount of federal funds that may be obligated in a given fiscal year. While the STIP is initially not fully programmed to the estimated OA, MassDOT fully obligates available funding provided by our FHWA partners through project value changes, awards and adjustments by the end of the FFY.

Year of Expenditure (YOE) is a mechanism to ensure that inflation is considered in project cost estimates. For each year after 2021, a four percent inflation factor is applied to project cost estimates.

NHPP-On System bridge program requirements

MassDOT is required to budget an obligation authority minimum of \$94,900,000 (federal aid) in the NHPP-On System bridge program. The following depicts the amount programmed per FFY to meet this FHWA requirement:

FFY	Total funding programmed:	Budget requirement (minimum)
2021	\$126,018,951	\$94,900,000
2022*	\$108,944,453	\$94,900,000
2023	\$110,191,129	\$94,900,000
2024*	\$112,036,477	\$94,900,000
2025	\$109,770,239	\$94,900,000

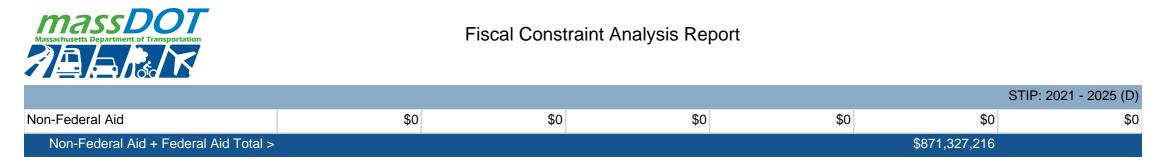
*Includes Bridge Inspections



						STIP: 2021 - 2025 (D)
Funding Category	Anticipated Net Apportionments of Federal Funds	Estimated Carryover Balance	Anticipated Transfer of Funds	Total Funds Available (10/1) Subject to Obligation	Programmed Obligations	Estimated Balance Remaining
Federal Fiscal Year 2021						
National Highway Freight Program	\$22,794,804	\$34,398,820	\$0	\$57,193,624	\$2,245,872	\$54,947,752
NFP-NI					\$2,245,872	
NFP-I					\$0	
National Highway Performance Program	\$343,300,919	\$29,549,231	\$0	\$372,850,150	\$340,381,144	\$32,469,006
NHPP-NI					\$234,608,364	
NHPP-I					\$23,397,780	
NHPP-GANS					\$82,375,000	
STBG (FLEX)	\$47,517,404	\$14,450,538	\$0	\$61,967,942	\$53,531,437	\$8,436,505
STBG (NON-FLEX)	\$88,985,730	\$6,728,394	\$0	\$95,714,124	\$91,346,302	\$4,367,822
Boston Urban Area	\$55,554,120	\$2,325,026	\$0	\$57,879,146	\$57,788,384	\$90,762
Barnstable Urban Area	\$3,352,715	\$407,065	\$0	\$3,759,780	\$3,759,780	\$0
Springfield, Chicopee, Holyoke	\$7,224,575	\$21,514	\$0	\$7,246,089	\$7,246,089	\$0
Worcester Urban Area	\$6,164,473	\$36,145	\$0	\$6,200,618	\$6,200,618	\$0
Providence, Pawtucket	\$3,537,288	\$3,409,841	\$0	\$6,947,129	\$2,738,040	\$4,209,089
Other Areas (Rural & Small Urban)	\$13,152,559	\$528,803	\$0	\$13,681,362	\$13,613,391	\$67,971
Bridge-Off System	\$28,285,255	\$83,323,515	\$0	\$111,608,770	\$27,398,083	\$84,210,687
Recreational Trails	\$1,179,574	\$200,611	\$0	\$1,380,185	\$1,186,729	\$193,456
TAP (FLEX)	\$5,723,531	\$3,656,072	\$0	\$9,379,603	\$2,083,258	\$7,296,345
TAP (NON-FLEX)	\$5,723,532	\$6,474,747	\$0	\$12,198,279	\$6,489,777	\$5,708,502
Boston Urban Area	\$3,573,222	\$1,870,207	\$0	\$5,443,429	\$4,428,913	\$1,014,516
Barnstable Urban Area	\$215,646	\$626,106	\$0	\$841,752	\$164,647	\$677,105
Springfield, Chicopee, Holyoke	\$464,682	\$217	\$0	\$464,899	\$447,112	\$17,787



					ST	IP: 2021 - 2025 (D)
Worcester Urban Area	\$396,497	\$480,341	\$0	\$876,838	\$0	\$876,838
Providence, Pawtucket	\$227,517	\$166,591	\$0	\$394,108	\$0	\$394,108
Other Areas (Rural & Small Urban)	\$845,968	\$3,331,285	\$0	\$4,177,253	\$1,449,105	\$2,728,148
HWY Safety Improvement Program	\$35,898,210	\$14,978,060	\$0	\$50,876,270	\$26,720,754	\$24,155,516
HSIP - High Risk Rural	\$0	\$3,368,751	\$0	\$3,368,751	\$0	\$3,368,751
RLWY/HWY Crossings-Hazard Elimination	\$1,366,062	\$5,047,812	\$0	\$6,413,874	\$888,889	\$5,524,985
RLWY/HWY Crossings-Protective Devices	\$1,366,062	\$2,873,228	\$0	\$4,239,290	\$888,889	\$3,350,401
СМАQ	\$68,005,407	\$10,680,962	\$0	\$78,686,369	\$67,846,769	\$10,839,600
Planning	\$23,293,722	\$20,766,032	\$0	\$44,059,754	\$30,439,931	\$13,619,823
Federal Aid Sub Total >	\$673,440,212	\$236,496,773	\$0	\$909,936,985	\$651,447,834	\$258,489,151
Earmarks	\$0	\$76,944,342	\$0	\$76,944,342	\$1,221,800	\$75,722,542
HIP (FLEX)	\$0	\$39,271,225	\$0	\$39,271,225	\$33,843,844	\$5,427,381
HIP (NON-FLEX)	\$0	\$31,337,356	\$0	\$31,337,356	\$24,388,159	\$6,949,197
Boston Urban Area	\$0	\$28,529,454	\$0	\$28,529,454	\$24,388,159	\$4,141,295
Barnstable Urban Area	\$0	\$278,423	\$0	\$278,423	\$0	\$278,423
Springfield, Chicopee, Holyoke	\$0	\$202,321	\$0	\$202,321	\$0	\$202,321
Worcester Urban Area	\$0	\$459,532	\$0	\$459,532	\$0	\$459,532
Providence, Pawtucket	\$0	\$1,816,552	\$0	\$1,816,552	\$0	\$1,816,552
Other Areas (Rural & Small Urban)	\$0	\$51,074	\$0	\$51,074	\$0	\$51,074
HIP-Bridge	\$0	\$71,894,966	\$0	\$71,894,966	\$29,280,494	\$42,614,472
NHPP-Exempt	\$9,230,254	\$9,325,437	\$0	\$18,555,691	\$0	\$18,555,691
Miscellaneous/Allocated Funds	\$342,533	\$19,623,550	\$0	\$19,966,083	\$0	\$19,966,083
Federal Aid Total >	\$683,012,999	\$484,893,649	\$0	\$1,167,906,648	\$740,182,131	\$427,724,517
State Match For Federal Aid >					\$131,145,085	





Federal Fiscal Year 2022						
National Highway Freight Program	\$23,270,181	\$54,947,752	-\$11,000,000	\$67,217,933	\$16,011,152	\$51,206,781
NFP-NI					\$2,245,872	
NFP-I					\$13,765,280	
National Highway Performance Program	\$350,460,318	\$32,469,006	-\$11,000,000	\$371,929,324	\$336,111,322	\$35,818,002
NHPP-NI					\$217,127,253	
NHPP-I					\$32,514,069	
NHPP-GANS					\$86,470,000	
STBG (FLEX)	\$48,508,360	\$8,436,507	\$22,000,000	\$78,944,867	\$65,402,157	\$13,542,710
STBG (NON-FLEX)	\$90,841,491	\$4,367,822	\$0	\$95,209,313	\$94,765,882	\$443,431
Boston Urban Area	\$56,712,679	\$90,762	\$0	\$56,803,441	\$56,467,255	\$336,186
Barnstable Urban Area	\$3,422,634	\$0	\$0	\$3,422,634	\$3,422,634	\$0
Springfield, Chicopee, Holyoke	\$7,375,240	\$0	\$0	\$7,375,240	\$7,375,240	\$0
Worcester Urban Area	\$6,293,031	\$0	\$0	\$6,293,031	\$6,293,031	\$0
Providence, Pawtucket	\$3,611,057	\$4,209,089	\$0	\$7,820,146	\$7,820,146	\$0
Other Areas (Rural & Small Urban)	\$13,426,850	\$67,971	\$0	\$13,494,821	\$13,387,576	\$107,245
Bridge-Off System	\$28,875,133	\$84,210,687	\$0	\$113,085,820	\$25,936,878	\$87,148,942
Recreational Trails	\$1,204,173	\$193,456	\$0	\$1,397,629	\$1,186,729	\$210,900
TAP (FLEX)	\$5,842,893	\$7,296,344	\$0	\$13,139,237	\$4,339,858	\$8,799,379
TAP (NON-FLEX)	\$5,842,895	\$5,708,502	\$0	\$11,551,397	\$6,197,186	\$5,354,211
Boston Urban Area	\$3,647,740	\$1,014,516	\$0	\$4,662,256	\$2,084,603	\$2,577,653
Barnstable Urban Area	\$220,143	\$677,105	\$0	\$897,248	\$164,647	\$732,601
Springfield, Chicopee, Holyoke	\$474,373	\$17,787	\$0	\$492,160	\$0	\$492,160
Worcester Urban Area	\$404,766	\$876,838	\$0	\$1,281,604	\$0	\$1,281,604
Providence, Pawtucket	\$232,262	\$394,108	\$0	\$626,370	\$626,370	\$0
Other Areas (Rural & Small Urban)	\$863,611	\$2,728,148	\$0	\$3,591,759	\$3,321,566	\$270,193



					S ⁻	TIP: 2021 - 2025 (D)
HWY Safety Improvement Program	\$36,646,852	\$24,155,516	\$0	\$60,802,368	\$28,672,349	\$32,130,019
HSIP - High Risk Rural	\$0	\$3,368,751	\$0	\$3,368,751	\$1,381,536	\$1,987,215
RLWY/HWY Crossings-Hazard Elimination	\$1,394,551	\$5,524,985	\$0	\$6,919,536	\$888,889	\$6,030,647
RLWY/HWY Crossings-Protective Devices	\$1,394,551	\$3,350,401	\$0	\$4,744,952	\$888,889	\$3,856,063
CMAQ	\$69,423,632	\$10,839,600	\$0	\$80,263,232	\$57,344,949	\$22,918,283
Planning	\$23,779,503	\$13,619,823	\$0	\$37,399,326	\$30,439,931	\$6,959,395
Federal Aid Sub Total >	\$687,484,533	\$258,489,152	\$0	\$945,973,685	\$669,567,707	\$276,405,978
			Estimated	d Obligation Authority	\$684,503,827	\$14,936,120
Earmarks	\$0	\$75,722,542	\$0	\$75,722,542	\$0	\$75,722,542
HIP (FLEX)	\$0	\$5,427,381	\$0	\$5,427,381	\$0	\$5,427,381
HIP (NON-FLEX)	\$0	\$6,949,197	\$0	\$6,949,197	\$0	\$6,949,197
Boston Urban Area	\$0	\$4,141,295	\$0	\$4,141,295	\$0	\$4,141,295
Barnstable Urban Area	\$0	\$278,423	\$0	\$278,423	\$0	\$278,423
Springfield, Chicopee, Holyoke	\$0	\$202,321	\$0	\$202,321	\$0	\$202,321
Worcester Urban Area	\$0	\$459,532	\$0	\$459,532	\$0	\$459,532
Providence, Pawtucket	\$0	\$1,816,552	\$0	\$1,816,552	\$0	\$1,816,552
Other Areas (Rural & Small Urban)	\$0	\$51,074	\$0	\$51,074	\$0	\$51,074
HIP-Bridge	\$0	\$42,614,472	\$0	\$42,614,472	\$4,787,476	\$37,826,996
NHPP-Exempt	\$9,422,747	\$18,555,691	\$0	\$27,978,438	\$27,858,739	\$119,699
Miscellaneous/Allocated Funds	\$349,677	\$19,966,083	\$0	\$20,315,760	\$0	\$20,315,760
Federal Aid Total >	\$697,256,957	\$427,724,518	\$0	\$1,124,981,475	\$702,213,922	\$422,767,553
State Match For Federal Aid >					\$121,571,259	
Non-Federal Aid	\$46,355,761	\$0	\$0	\$46,355,761	\$46,355,761	\$0
Non-Federal Aid + Federal Aid Total >					\$870,140,942	



Federal Fiscal Year 2023						
National Highway Freight Program	\$23,755,471	\$51,206,781	-\$11,500,000	\$63,462,252	\$12,097,823	\$51,364,429
NFP-NI					\$0	
NFP-I					\$12,097,823	
National Highway Performance Program	\$357,769,023	\$35,818,002	\$0	\$393,587,025	\$362,262,059	\$31,324,966
NHPP-NI					\$249,725,378	
NHPP-I					\$23,026,681	
NHPP-GANS					\$89,510,000	
STBG (FLEX)	\$49,519,982	\$13,542,712	\$11,500,000	\$74,562,694	\$66,095,919	\$8,466,775
STBG (NON-FLEX)	\$92,735,952	\$443,431	\$0	\$93,179,383	\$89,098,201	\$4,081,182
Boston Urban Area	\$57,895,398	\$336,186	\$0	\$58,231,584	\$58,185,340	\$46,244
Barnstable Urban Area	\$3,494,012	\$0	\$0	\$3,494,012	\$3,494,012	\$0
Springfield, Chicopee, Holyoke	\$7,529,048	\$0	\$0	\$7,529,048	\$7,529,048	\$0
Worcester Urban Area	\$6,424,269	\$0	\$0	\$6,424,269	\$6,424,269	\$0
Providence, Pawtucket	\$3,686,364	\$0	\$0	\$3,686,364	\$0	\$3,686,364
Other Areas (Rural & Small Urban)	\$13,706,861	\$107,245	\$0	\$13,814,106	\$13,465,532	\$348,574
Bridge-Off System	\$29,477,312	\$87,148,942	\$0	\$116,626,254	\$29,128,443	\$87,497,811
Recreational Trails	\$1,229,286	\$210,900	\$0	\$1,440,186	\$1,186,729	\$253,457
TAP (FLEX)	\$5,964,744	\$8,799,378	\$0	\$14,764,122	\$6,362,830	\$8,401,292
TAP (NON-FLEX)	\$5,964,745	\$5,354,211	\$0	\$11,318,956	\$4,699,829	\$6,619,127
Boston Urban Area	\$3,723,812	\$2,577,653	\$0	\$6,301,465	\$2,796,334	\$3,505,131
Barnstable Urban Area	\$224,734	\$732,601	\$0	\$957,335	\$0	\$957,335
Springfield, Chicopee, Holyoke	\$484,266	\$492,160	\$0	\$976,426	\$400,190	\$576,236
Worcester Urban Area	\$413,207	\$1,281,604	\$0	\$1,694,811	\$405,736	\$1,289,075
Providence, Pawtucket	\$237,105	\$0	\$0	\$237,105	\$0	\$237,105
Other Areas (Rural & Small Urban)	\$881,621	\$270,193	\$0	\$1,151,814	\$1,097,569	\$54,245



					S	TIP: 2021 - 2025 (D)
HWY Safety Improvement Program	\$37,411,107	\$32,130,019	\$0	\$69,541,126	\$33,544,809	\$35,996,317
HSIP - High Risk Rural	\$0	\$1,987,215	\$0	\$1,987,215	\$0	\$1,987,215
RLWY/HWY Crossings-Hazard Elimination	\$1,423,634	\$6,030,647	\$0	\$7,454,281	\$888,889	\$6,565,392
RLWY/HWY Crossings-Protective Devices	\$1,423,634	\$3,856,063	\$0	\$5,279,697	\$888,889	\$4,390,808
CMAQ	\$70,871,433	\$22,918,283	\$0	\$93,789,716	\$53,422,552	\$40,367,164
Planning	\$24,275,414	\$6,959,395	\$0	\$31,234,809	\$30,439,931	\$794,878
Federal Aid Sub Total >	\$701,821,737	\$276,405,979	\$0	\$978,227,716	\$690,116,903	\$288,110,813
			Estimated	d Obligation Authority	\$697,736,142	\$7,619,239
Earmarks	\$0	\$75,722,542	\$0	\$75,722,542	\$0	\$75,722,542
HIP (FLEX)	\$0	\$5,427,381	\$0	\$5,427,381	\$0	\$5,427,381
HIP (NON-FLEX)	\$0	\$6,949,197	\$0	\$6,949,197	\$0	\$6,949,197
Boston Urban Area	\$0	\$4,141,295	\$0	\$4,141,295	\$0	\$4,141,295
Barnstable Urban Area	\$0	\$278,423	\$0	\$278,423	\$0	\$278,423
Springfield, Chicopee, Holyoke	\$0	\$202,321	\$0	\$202,321	\$0	\$202,321
Worcester Urban Area	\$0	\$459,532	\$0	\$459,532	\$0	\$459,532
Providence, Pawtucket	\$0	\$1,816,552	\$0	\$1,816,552	\$0	\$1,816,552
Other Areas (Rural & Small Urban)	\$0	\$51,074	\$0	\$51,074	\$0	\$51,074
HIP-Bridge	\$0	\$37,826,996	\$0	\$37,826,996	\$32,000,000	\$5,826,996
NHPP-Exempt	\$9,619,255	\$119,699	\$0	\$9,738,954	\$9,286,246	\$452,708
Miscellaneous/Allocated Funds	\$356,969	\$20,315,760	\$0	\$20,672,729	\$0	\$20,672,729
Federal Aid Total >	\$711,797,961	\$422,767,554	\$0	\$1,134,565,515	\$731,403,149	\$403,162,366
State Match For Federal Aid >					\$130,717,444	
Non-Federal Aid	\$18,112,483	\$0	\$0	\$18,112,483	\$18,112,483	\$0
Non-Federal Aid + Federal Aid Total >					\$880,233,076	



Federal Fiscal Year 2024						
National Highway Freight Program	\$24,250,881	\$51,364,429	-\$12,000,000	\$63,615,310	\$24,993,037	\$38,622,273
NFP-NI					\$0	
NFP-I					\$24,993,037	
National Highway Performance Program	\$365,230,148	\$31,324,966	\$0	\$396,555,114	\$348,669,878	\$47,885,236
NHPP-NI					\$231,292,220	
NHPP-I					\$23,392,658	
NHPP-GANS					\$93,985,000	
STBG (FLEX)	\$50,552,701	\$8,466,776	\$12,000,000	\$71,019,477	\$62,263,009	\$8,756,468
STBG (NON-FLEX)	\$94,669,923	\$4,081,182	\$0	\$98,751,105	\$90,622,050	\$8,129,055
Boston Urban Area	\$59,102,783	\$46,244	\$0	\$59,149,027	\$58,871,770	\$277,257
Barnstable Urban Area	\$3,566,878	\$0	\$0	\$3,566,878	\$3,566,878	\$0
Springfield, Chicopee, Holyoke	\$7,686,063	\$0	\$0	\$7,686,063	\$7,344,892	\$341,171
Worcester Urban Area	\$6,558,245	\$0	\$0	\$6,558,245	\$0	\$6,558,245
Providence, Pawtucket	\$3,763,242	\$3,686,364	\$0	\$7,449,606	\$6,497,224	\$952,382
Other Areas (Rural & Small Urban)	\$13,992,712	\$348,574	\$0	\$14,341,286	\$14,341,286	\$0
Bridge-Off System	\$30,092,049	\$87,497,811	\$0	\$117,589,860	\$35,840,542	\$81,749,318
Recreational Trails	\$1,254,922	\$253,457	\$0	\$1,508,379	\$1,186,729	\$321,650
TAP (FLEX)	\$6,089,136	\$8,401,292	\$0	\$14,490,428	\$4,629,261	\$9,861,167
TAP (NON-FLEX)	\$6,089,138	\$6,619,127	\$0	\$12,708,265	\$5,485,997	\$7,222,268
Boston Urban Area	\$3,801,471	\$3,505,131	\$0	\$7,306,602	\$4,256,079	\$3,050,523
Barnstable Urban Area	\$229,421	\$957,335	\$0	\$1,186,756	\$994,289	\$192,467
Springfield, Chicopee, Holyoke	\$494,365	\$576,236	\$0	\$1,070,601	\$0	\$1,070,601
Worcester Urban Area	\$421,824	\$1,289,075	\$0	\$1,710,899	\$0	\$1,710,899
Providence, Pawtucket	\$242,050	\$237,105	\$0	\$479,155	\$235,629	\$243,526
Other Areas (Rural & Small Urban)	\$900,007	\$54,245	\$0	\$954,252	\$0	\$954,252



					ST	TP: 2021 - 2025 (D)
HWY Safety Improvement Program	\$38,191,301	\$35,996,317	\$0	\$74,187,618	\$46,634,323	\$27,553,295
HSIP - High Risk Rural	\$0	\$1,987,215	\$0	\$1,987,215	\$0	\$1,987,215
RLWY/HWY Crossings-Hazard Elimination	\$1,453,323	\$6,565,392	\$0	\$8,018,715	\$888,889	\$7,129,826
RLWY/HWY Crossings-Protective Devices	\$1,453,323	\$4,390,808	\$0	\$5,844,131	\$888,889	\$4,955,242
CMAQ	\$72,349,427	\$40,367,164	\$0	\$112,716,591	\$56,322,528	\$56,394,063
Planning	\$24,781,668	\$794,878	\$0	\$25,576,546	\$25,576,543	\$3
Federal Aid Sub Total >	\$716,457,940	\$288,110,814	\$0	\$1,004,568,754	\$704,001,675	\$300,567,079
			Estimated	Obligation Authority	\$711,244,412	\$7,242,737
Earmarks	\$0	\$75,722,542	\$0	\$75,722,542	\$0	\$75,722,542
HIP (FLEX)	\$0	\$5,427,381	\$0	\$5,427,381	\$0	\$5,427,381
HIP (NON-FLEX)	\$0	\$6,949,197	\$0	\$6,949,197	\$0	\$6,949,197
Boston Urban Area	\$0	\$4,141,295	\$0	\$4,141,295	\$0	\$4,141,295
Barnstable Urban Area	\$0	\$278,423	\$0	\$278,423	\$0	\$278,423
Springfield, Chicopee, Holyoke	\$0	\$202,321	\$0	\$202,321	\$0	\$202,321
Worcester Urban Area	\$0	\$459,532	\$0	\$459,532	\$0	\$459,532
Providence, Pawtucket	\$0	\$1,816,552	\$0	\$1,816,552	\$0	\$1,816,552
Other Areas (Rural & Small Urban)	\$0	\$51,074	\$0	\$51,074	\$0	\$51,074
HIP-Bridge	\$0	\$5,826,996	\$0	\$5,826,996	\$0	\$5,826,996
NHPP-Exempt	\$9,819,860	\$452,708	\$0	\$10,272,568	\$0	\$10,272,568
Miscellaneous/Allocated Funds	\$364,413	\$20,672,729	\$0	\$21,037,142	\$0	\$21,037,142
Federal Aid Total >	\$726,642,213	\$403,162,367	\$0	\$1,129,804,580	\$704,001,675	\$425,802,905
State Match For Federal Aid >					\$118,590,575	
Non-Federal Aid	\$18,112,483	\$0	\$0	\$18,112,483	\$18,112,483	\$0
Non-Federal Aid + Federal Aid Total >					\$840,704,733	



Federal Fiscal Year 2025						
National Highway Freight Program	\$24,756,623	\$38,622,273	-\$12,000,000	\$51,378,896	\$20,648,561	\$30,730,335
NFP-NI					\$0	
NFP-I					\$20,648,561	
National Highway Performance Program	\$372,846,872	\$47,885,236	\$0	\$420,732,108	\$381,773,554	\$38,958,554
NHPP-NI					\$223,247,116	
NHPP-I					\$36,341,438	
NHPP-GANS					\$122,185,000	
STBG (FLEX)	\$51,606,956	\$8,756,467	\$12,000,000	\$72,363,423	\$63,947,402	\$8,416,021
STBG (NON-FLEX)	\$96,644,225	\$8,129,055	\$0	\$104,773,280	\$92,847,034	\$11,926,246
Boston Urban Area	\$60,335,347	\$277,257	\$0	\$60,612,604	\$59,456,072	\$1,156,532
Barnstable Urban Area	\$3,641,264	\$0	\$0	\$3,641,264	\$0	\$3,641,264
Springfield, Chicopee, Holyoke	\$7,846,353	\$341,171	\$0	\$8,187,524	\$7,592,503	\$595,021
Worcester Urban Area	\$6,695,014	\$6,558,245	\$0	\$13,253,259	\$7,328,091	\$5,925,168
Providence, Pawtucket	\$3,841,723	\$952,382	\$0	\$4,794,105	\$4,480,103	\$314,002
Other Areas (Rural & Small Urban)	\$14,284,524	\$0	\$0	\$14,284,524	\$13,990,265	\$294,259
Bridge-Off System	\$30,719,606	\$81,749,318	\$0	\$112,468,924	\$29,145,264	\$83,323,660
Recreational Trails	\$1,281,093	\$321,650	\$0	\$1,602,743	\$1,186,729	\$416,014
TAP (FLEX)	\$6,216,123	\$9,861,167	\$0	\$16,077,290	\$12,372,273	\$3,705,017
TAP (NON-FLEX)	\$6,216,124	\$7,222,268	\$0	\$13,438,392	\$2,964,647	\$10,473,745
Boston Urban Area	\$3,880,749	\$3,050,523	\$0	\$6,931,272	\$2,800,000	\$4,131,272
Barnstable Urban Area	\$234,205	\$192,467	\$0	\$426,672	\$0	\$426,672
Springfield, Chicopee, Holyoke	\$504,675	\$1,070,601	\$0	\$1,575,276	\$0	\$1,575,276
Worcester Urban Area	\$430,621	\$1,710,899	\$0	\$2,141,520	\$0	\$2,141,520
Providence, Pawtucket	\$247,098	\$243,526	\$0	\$490,624	\$0	\$490,624
Other Areas (Rural & Small Urban)	\$918,776	\$954,252	\$0	\$1,873,028	\$164,647	\$1,708,381

2021-2025 Statewide Transportation Improvement Program Transit Fiscal Constraint Charts

Fiscal Constraint A	Fiscal Constraint Analysis 2021											
Federal Funding Source	Unobligated Carryover	Current Year Available (est.) Total Funds Available (Carryover + Current Year Available)		Programmed Funds	Unprogrammed Funds	State Funding Sour		Programmed Funds				
5307	\$221,176,679	\$221,474,373	\$442,651,052	\$221,334,779	\$221,316,273		RTACAP	\$30,505,782				
5309	\$0	\$100,000,000	\$100,000,000	\$100,000,000	\$0		VW Mitigation Funds	\$0				
5310	\$5,913,692	\$6,327,333	\$12,241,025	\$6,035,578	\$6,205,447		SCA	\$30,717,806				
5311	\$4,225,683	\$3,271,494	\$7,497,177	\$3,749,029	\$3,748,148		TDC*	\$733,414				
5337	\$271,125,924	\$167,870,094	\$438,996,018	\$151,357,667	\$287,638,351		MAP	\$4,000,000				
5339	\$13,330,357	\$10,815,205	\$24,145,562	\$14,477,163	\$9,668,399		Local Funds	\$15,348,876				
Other Federal	\$350,000	\$102,907,600	\$103,257,600	\$103,257,600	\$0		MBTA Matching Funds	\$176,297,370				
	\$516,122,335	\$612,666,099	\$1,128,788,434	\$600,211,816	\$528,576,618		Total Non Federal Aic	\$257,603,248				

Fiscal Constraint A	Analysis 2022							
Upobligated Carryover		Current Year Available (est.)	Total Funds Available (Carryover + Current Year Available)	Programmed Funds	Unprogrammed Funds	State	Funding Source	Programmed Funds
5307	\$221,316,273	\$226,081,040	\$447,397,313	\$224,615,271	\$222,782,042	RTAC	AP	\$42,129,925
5309	\$0	\$46,121,000	\$46,121,000	\$46,121,000	\$0	VW M	itigation Funds	\$0
5310	\$6,205,447	\$6,459,574	\$12,665,022	\$6,035,578	\$6,629,444	SCA		\$31,308,541
5311	\$3,748,148	\$3,339,868	\$7,088,016	\$3,749,029	\$3,338,987	TDC*		\$0
5337	\$287,638,351	\$170,757,459	\$458,395,810	\$152,806,368	\$305,589,442	MAP		\$4,000,000
5339	\$9,668,399	\$11,229,427	\$20,897,826	\$9,591,609	\$11,306,217	Local	Funds	\$17,173,849
Other Federal	\$0	\$526,363,566	\$526,363,566	\$526,363,566	\$0	MBTA	Matching Funds	\$123,723,054
	\$528,576,618	\$990,351,935	\$1,518,928,553	\$969,282,421	\$549,646,132	Tota	al Non Federal Aid	d \$218,335,369

2021-2025 Statewide Transportation Improvement Program Transit Fiscal Constraint Charts

Fiscal Constraint A	Fiscal Constraint Analysis 2023												
Federal Funding Source	burce - Unobligated Carryover Availa		Total Funds Available (Carryover + Current Year Available)	Programmed Funds Unprogrammed		State Funding Source	Programmed Funds						
5307	\$222,782,042	\$230,783,526	\$453,565,568	\$227,151,084	\$226,414,484	RTACAP	\$46,957,081						
5309	\$0	\$0	\$0	\$0	\$0	VW Mitigation Funds	\$0						
5310	\$6,629,444	\$6,594,580	\$13,224,023	\$6,035,578	\$7,188,445	SCA	\$30,472,340						
5311	\$3,338,987	\$3,409,671	\$6,748,658	\$3,749,029	\$2,999,629	TDC*	\$0						
5337	\$305,589,442	\$173,694,488	\$479,283,930	\$156,414,838	\$322,869,092	MAP	\$4,000,000						
5339	\$11,306,217	\$11,659,514	\$22,965,732	\$9,483,447	\$13,482,285	Local Funds	\$9,755,033						
Other Federal	\$0	\$118,930,000	\$118,930,000	\$118,930,000	\$0	MBTA Matching Funds	\$78,929,049						
	\$549,646,132	\$545,071,779	\$1,094,717,911	\$521,763,976	\$572,953,935	Total Non Federal A	vid \$170,113,503						

Fiscal Constraint A	Fiscal Constraint Analysis 2024												
Inobligated Carryover		Current Year Available (est.)	Total Funds Available (Carryover + Current Year Available)	Programmed Funds Unprogrammed Funds		State Funding Source	Programmed Funds						
5307	\$226,414,484	\$235,583,823	\$461,998,307	\$230,390,298	\$231,608,009	RTACAP	\$52,105,495						
5309	\$0	\$0	\$0	\$0	\$0	VW Mitigation Funds	\$0						
5310	\$7,188,445	\$6,732,406	\$13,920,851	\$6,035,579	\$7,885,272	SCA	\$30,899,521						
5311	\$2,999,629	\$3,480,933	\$6,480,562	\$3,749,029	\$2,731,533	TDC*	\$1,383,003						
5337	\$322,869,092	\$176,682,033	\$499,551,125	\$159,071,565	\$340,479,560	MAP	\$4,000,000						
5339	\$13,482,285	\$12,106,074	\$25,588,359	\$10,983,723	\$14,604,636	Local Funds	\$9,168,040						
Other Federal	\$0	\$81,544,981	\$81,544,981	\$81,544,981	\$0	MBTA Matching Funds	\$80,278,735						
	\$572,953,935	\$516,130,251	\$1,089,084,186	\$491,775,175	\$597,309,011	Total Non Federal A	id \$176,451,791						

Fiscal Constraint	Analysis 2023							
Federal Funding Source	Unobligated Carryover	Current Year Available (est.)	Total Funds Available (Carryover + Current Year Available)	Programmed Funds	Unprogrammed Funds	State Funding Source	Programmed Funds	
5307	\$231,608,009	\$240,483,967	\$472,091,975	\$227,476,364	\$244,615,611	RTACAP	\$13,741,221	
5309	\$0		\$0	\$0	\$0	VW Mitigation Funds	\$0	
5310	\$7,885,272	\$6,873,114	\$14,758,386	\$6,035,579	\$8,722,807	SCA	\$31,254,006	
5311	\$2,731,533	\$3,553,685	\$6,285,218	\$2,000,000	\$4,285,218	TDC*	\$2,764,555	
5337	\$340,479,560	\$179,720,964	\$520,200,524	\$159,177,666	\$361,022,858	MAP	\$4,000,000	
5339	\$14,604,636	\$12,569,736	\$27,174,372	\$13,064,255	\$14,110,117	Local Funds	\$5,242,511	
Other Federal	\$0	\$3,345,879	\$3,345,879	\$3,345,879	\$0	MBTA Matching Funds	\$81,651,502	
	\$597,309,011	\$446,547,344	\$1,043,856,355	\$411,099,743	\$632,756,612	Total Non Federal Ai	d \$135,889,240	
							Updated July 2, 2020	

al Constraint Analysia 2005

Advanced construction (AC)

AC projects are those which are funded over multiple federal fiscal years and multiple construction seasons. The AC procedure allows states to commence eligible projects without first having to obligate the entirety of the federal government's share of expenditures. The following tables are projects programmed in the FFY 2021-2025 STIP which are programmed with an AC schedule.



Advance Construction (AC) Schedule

MPO Projects	S									ST	TIP: 2021 - 2025 (D)
Project	MPO	MassDOT Project Description	Prior Years	2021	2022	2023	2024	2025	Future STIP	Total AC Conversion	Adjusted TFPC
AC'd Year: P	rior to 2021										
S10780	Boston Region	GREEN LINE EXTENSION PROJECT- EXTENSION TO COLLEGE AVENUE WITH THE UNION SQUARE SPUR	\$162,983,227	\$27,096,238	\$0	\$0	\$0	\$0	\$0	\$27,096,238	\$27,096,238
		Scheduled AC Conversions		\$27,096,238	\$0	\$0	\$0	\$0	\$0	\$27,096,238	\$27,096,238
AC'd Year: P	rior to 2021										
606552	Pioneer Valley	NORTHAMPTON- BRIDGE REPLACEMENT, N- 19-059, I-91 OVER US ROUTE 5 AND B&MRR, BRIDGE REPLACEMENT, N-19-060, I-91 OVER HOCKANUM ROAD AND IMPROVEMENTS TO I- 91/INTERCHANGE 18	\$0	\$21,605,777	\$5,984,345	\$0	\$0	\$0	\$0	\$27,590,122	\$60,423,296
605888	Southeastern Mass	TAUNTON- INTERCHANGE IMPROVEMENTS AT ROUTES 24 & 140, INCLUDING REPLACING T-01-045 AND T-01-046	\$0	\$57,299,646	\$0	\$0	\$0	\$0	\$0	\$57,299,646	\$126,517,047
607328	Berkshire Region	ADAMS- PAVEMENT REHABILITATION & RELATED WORK ON ROUTE 8	\$8,488,815	\$359,996	\$0	\$0	\$0	\$0	\$0	\$359,996	\$8,849,818
		Scheduled AC Conversions		\$79,265,419	\$5,984,345	\$0	\$0	\$0	\$0	\$85,249,764	\$195,790,161
AC'd Year: 20	021										
606476	Boston Region	BOSTON- ROADWAY, CEILING & WALL RECONSTRUCTION, NEW JET FANS, AND OTHER CONTROL SYSTEMS IN SUMNER TUNNEL	\$0	\$63,670,818	\$41,137,199	\$16,869,801	\$0	\$0	\$0	\$57,827,000	\$121,677,818
608142	Martha's Vineyard	OAK BLUFFS- CONSTRUCTION OF A SHARED USE PATH ALONG BEACH ROAD, FROM THE LAGOON POND BRIDGE NORTHERLY TO THE EASTVILLE AVENUE/COUNTY ROAD INTERSECTION	\$0	\$754,330	\$769,690	\$0	\$0	\$0	\$0	\$769,690	\$3,131,698
605032	Pioneer Valley	HADLEY- RECONSTRUCTION ON ROUTE 9, FROM MIDDLE STREET TO MAPLE/SOUTH MAPLE STREET	\$0	\$8,793,026	\$16,760,616	\$0	\$0	\$0	\$0	\$16,760,616	\$25,553,642



MPO Projects

MPO Projects											IP: 2021 - 2025 (D)
Project	MPO	MassDOT Project Description	Prior Years	2021	2022	2023	2024	2025	Future STIP	Total AC Conversion	Adjusted TFPC
607319	Cape Cod	MASHPEE- CORRIDOR IMPROVEMENTS & RELATED WORK ON NATHAN ELLIS HIGHWAY (ROUTE 151), FROM MASHPEE ROTARY TO FALMOUTH T.L.	\$0	\$11,157,034	\$5,368,421	\$4,829,475	\$0	\$0	\$0	\$10,197,896	\$15,934,387
607652	Boston Region	EVERETT- RECONSTRUCTION OF FERRY STREET, SOUTH FERRY STREET AND A PORTION OF ELM STREET	\$0	\$16,596,407	\$8,403,593	\$O	\$0	\$0	\$0	\$8,403,593	\$31,830,657
606463	Franklin Region	BUCKLAND- RECONSTRUCTION & MINOR WIDENING ON CONWAY STREET, SUMMER STREET, SOUTH STREET & CONWAY ROAD	\$0	\$2,887,813	\$4,980,693	\$O	\$0	\$0	\$0	\$4,980,693	\$7,868,506
		Scheduled AC Conversions			\$77,420,212	\$21,699,276	\$0	\$0	\$0	\$98,939,488	\$205,996,708
AC'd Year: 20)22										
602659	Central Mass	CHARLTON- OXFORD- RECONSTRUCTION ON ROUTE 20, FROM RICHARDSON'S CORNER EASTERLY TO ROUTE 12, INCLUDES REHAB OF C-06-023 & REPLACEMENT OF O-06-002	\$0	\$0	\$3,120,000	\$3,120,000	\$1,560,000	\$3,586,719	\$0	\$8,266,719	\$74,197,812
607977	Boston Region	HOPKINTON- WESTBOROUGH- RECONSTRUCTION OF I-90/I-495 INTERCHANGE	\$0	\$0	\$0	\$40,000,000	\$0	\$0	\$0	\$40,000,000	\$292,472,518
605178	Northern Middlesex	BILLERICA- REHABILITATION ON BOSTON ROAD (ROUTE 3A) FROM BILLERICA TOWN CENTER TO FLOYD STREET	\$0	\$0	\$1,428,210	\$9,919,048	\$0	\$0	\$0	\$9,919,048	\$11,347,258
608374	Pioneer Valley	WEST SPRINGFIELD- RECONSTRUCTION OF MEMORIAL AVENUE (ROUTE 147), FROM COLONY ROAD TO THE MEMORIAL AVENUE ROTARY (1.4 MILES)	\$0	\$0	\$1,751,036	\$19,500,238	\$3,673,566	\$0	\$0	\$23,173,804	\$24,924,840
607777	Boston Region	WATERTOWN- REHABILITATION OF MOUNT AUBURN STREET (ROUTE 16)	\$0	\$0	\$10,548,548	\$17,791,542	\$0	\$0	\$0	\$17,791,542	\$28,340,090
606226	Boston Region	BOSTON- RECONSTRUCTION OF RUTHERFORD AVENUE, FROM CITY SQUARE TO SULLIVAN SQUARE	\$0	\$0	\$10,369,725	\$34,231,698	\$26,991,547	\$44,047,396	\$30,737,608	\$105,270,641	\$146,377,974



MPO Projects	3									ST	IP: 2021 - 2025 (D)
Project	MPO	MassDOT Project Description	Prior Years	2021	2022	2023	2024	2025	Future STIP	Total AC Conversion	Adjusted TFPC
S10782	Boston Region	COMMUNITY CONNECTIONS PROGRAM	\$0	\$0	\$2,000,000	\$2,000,000	\$2,000,000	\$2,000,000	\$0	\$6,000,000	\$8,320,000
		Scheduled AC Conversions				\$126,562,526	\$34,225,113	\$49,634,115	\$30,737,608	\$210,421,754	\$585,980,492
AC'd Year: 20)23										
608095	Merrimack Valley	NORTH ANDOVER- CORRIDOR IMPROVEMENTS ON ROUTE 114, BETWEEN ROUTE 125 (ANDOVER STREET) & STOP & SHOP DRIVEWAY	\$0	\$0	\$0	\$4,401,056	\$11,385,638	\$11,119,839	\$155,261	\$22,505,477	\$27,061,794
607403	Old Colony	STOUGHTON- CORRIDOR IMPROVEMENTS ON ROUTE 138	\$0	\$0	\$0	\$5,244,574	\$8,106,840	\$0	\$0	\$8,106,840	\$13,351,414
604499	Montachusett	LEOMINSTER- RECONSTRUCTION/ REHABILITATION ON ROUTE 12 (CENTRAL STREET), INCLUDING REHABILITATION OF L- 08-022	\$0	\$0	\$0	\$2,582,220	\$10,759,248	\$1,004,197	\$0	\$11,763,445	\$14,345,666
		Scheduled AC Conversions					\$30,251,726	\$12,124,036	\$155,261	\$42,375,762	\$54,758,874
AC'd Year: 20)24										
609459	Martha's Vineyard	TISBURY- DRAINAGE IMPROVEMENTS ON STATE HIGHWAY	\$0	\$0	\$0	\$0	\$796,810	\$334,267	\$0	\$334,267	\$1,131,077
		Scheduled AC Conversions						\$334,267	\$0	\$334,267	\$1,131,077
AC'd Year: 20)25										
605983	Franklin Region	WHATELY- REHABILITATION OF HAYDENVILLE ROAD, FROM CONWAY ROAD TO THE WILLIAMSBURG T.L. (1.7 MILES)	\$0	\$0	\$0	\$0	\$0	\$6,375,531	\$363,529	\$0	\$6,739,061
608744	Cape Cod	PROVINCETOWN- CORRIDOR IMPROVEMENTS AND RELATED WORK ON SHANK PAINTER ROAD, FROM ROUTE 6 TO BRADFORD STREET	\$0	\$0	\$0	\$0	\$0	\$11,510,198	\$2,429,502	\$0	\$13,939,700
		Scheduled AC Conversions							\$2,793,031	\$0	\$20,678,761
		Non-Federal Aid*		\$214,746,609	\$60,188,941	\$142,999,809	\$64,476,839	\$62,092,418	\$33,685,900		\$1,091,432,311



Otata da Daria

Advance Construction (AC) Schedule

Project	MPO	MassDOT Project Description	Prior Years	2021	2022	2023	2024	2025	Future STIP	Total AC Conversion	Adjusted TFPC
AC'd Year: P	rior to 2021										
604173	Boston Region	BOSTON- BRIDGE REPLACEMENT, B-16-016, NORTH WASHINGTON STREET OVER THE BOSTON INNER HARBOR	\$133,923,748	\$121,558,616	\$115,302,908	\$0	\$0	\$0	\$0	\$236,861,524	\$176,318,433
		Scheduled AC Conversions		\$121,558,616	\$115,302,908	\$0	\$0	\$0	\$0	\$236,861,524	\$176,318,433
AC'd Year: P	rior to 2021										
605306	Merrimack Valley	HAVERHILL- BRIDGE REPLACEMENT, H-12- 039, I-495 (NB & SB) OVER MERRIMACK RIVER	\$59,521,076	\$45,917,640	\$54,611,049	\$38,982,699	\$0	\$0	\$0	\$139,511,388	\$108,833,832
605287	Boston Region	CHELSEA- ROUTE 1 VIADUCT REHABILITATION (SB/NB) ON C-09-007 & C-09- 011	\$174,460,480	\$89,978,970	\$O	\$0	\$0	\$0	\$0	\$89,978,970	\$210,617,533
		Scheduled AC Conversions		\$135,896,610	\$54,611,049	\$38,982,699	\$0	\$0	\$0	\$229,490,358	\$319,451,365
AC'd Year: P	rior to 2021										
604952	Boston Region	LYNN- SAUGUS- BRIDGE REPLACEMENT, L-18 -016=S-05-008, ROUTE 107 OVER THE SAUGUS RIVER (AKA - BELDEN G. BLY BRIDGE)	\$35,232,090	\$45,939,576	\$44,614,142	\$36,963,014	\$0	\$0	\$0	\$127,516,732	\$98,962,749
		Scheduled AC Conversions		\$45,939,576	\$44,614,142	\$36,963,014	\$0	\$0	\$0	\$127,516,732	\$98,962,749
AC'd Year: P	rior to 2021										
606552	Pioneer Valley	NORTHAMPTON– BRIDGE REPLACEMENT, N- 19-059, I-91 OVER US ROUTE 5 AND B&MRR, BRIDGE REPLACEMENT, N-19-060, I-91 OVER HOCKANUM ROAD AND IMPROVEMENTS TO I- 91/INTERCHANGE 18	\$8,203,322	\$0	\$10,293,810	\$9,861,497	\$4,474,545	\$0	\$0	\$24,629,852	\$62,840,228
605888	Southeastern Mass	TAUNTON- INTERCHANGE IMPROVEMENTS AT ROUTES 24 & 140, INCLUDING REPLACING T-01-045 AND T-01-046	\$0	\$21,605,777	\$54,573,557	\$0	\$0	\$0	\$0	\$76,179,334	\$126,517,047
		Scheduled AC Conversions		\$21,605,777	\$64,867,367	\$9,861,497	\$4,474,545	\$0	\$0	\$100,809,186	\$189,357,275

STIP: 2021 - 2025 (D



Statewide Pro	ojects									ST	TIP: 2021 - 2025 (D)
Project	MPO	MassDOT Project Description	Prior Years	2021	2022	2023	2024	2025	Future STIP	Total AC Conversion	Adjusted TFPC
606476	Boston Region	BOSTON- ROADWAY, CEILING & WALL RECONSTRUCTION, NEW JET FANS, AND OTHER CONTROL SYSTEMS IN SUMNER TUNNEL	\$0	\$(\$0	\$0	\$0	\$0	\$0	N/A	\$121,677,818
608142	Martha's Vineyard	OAK BLUFFS- CONSTRUCTION OF A SHARED USE PATH ALONG BEACH ROAD, FROM THE LAGOON POND BRIDGE NORTHERLY TO THE EASTVILLE AVENUE/COUNTY ROAD INTERSECTION	\$0	\$(\$1,607,678	\$0	\$0	\$0	\$0	\$1,607,678	\$3,256,966
		Scheduled AC Conversions			\$1,607,678	\$5,261,993	\$0	\$0	\$0	\$6,869,671	\$124,934,784
AC'd Year: 20)22										
602659	Central Mass	CHARLTON- OXFORD- RECONSTRUCTION ON ROUTE 20, FROM RICHARDSON'S CORNER EASTERLY TO ROUTE 12, INCLUDES REHAB OF C-06-023 & REPLACEMENT OF O-06-002	\$0	\$() \$15,138,806	\$25,000,000	\$18,672,287	\$4,000,000	\$0	\$47,672,287	\$74,197,812
607977	Boston Region	HOPKINTON- WESTBOROUGH- RECONSTRUCTION OF I-90/I-495 INTERCHANGE	\$0	\$(91,282,356	\$63,109,018	\$91,765,048	\$112,110,658	\$175,663,893	\$266,984,724	\$281,640,202
608049	Southeastern Mass	FALL RIVER- CORRIDOR IMPROVEMENTS ON ROUTE 79/DAVOL STREET	\$0	\$(\$17,430,091	\$20,000,000	\$20,674,860	\$20,733,865	\$22,860,184	\$61,408,725	\$101,699,000
		Scheduled AC Conversions				\$108,109,018	\$131,112,195	\$136,844,523	\$198,524,077	\$376,065,736	\$457,537,014
AC'd Year: 20)23										
606527	Southeastern Mass	NEW BEDFORD- SUPERSTRUCTURE REPLACEMENT, N-06-020, I-195 (EB & WB) RAMP C & F OVER ST 18, COUNTY STREET, STATE STREET, MASS COASTAL RAILROAD, PURCHASE STREET, WELD STREET, INCLUDES REPLACING N-06-046, I-195 (EB) RAMP F OVER WELD STREET	\$0	\$() \$0	\$56,398,551	\$51,976,590	\$69,039,369	\$71,486,010	\$121,015,959	\$130,624,180
609466	Merrimack Valley	HAVERHILL- BRIDGE REPLACEMENT, H-12- 040, I-495 (NB & SB) OVER MERRIMACK RIVER	\$0	\$(\$0	\$17,865,641	\$43,180,558	\$33,701,001	\$5,035,890	\$76,881,559	\$99,783,090
		Scheduled AC Conversions					\$95,157,148	\$102,740,370	\$76,521,900	\$197,897,518	\$230,407,270

STIP: 2021 - 2025 (D)



Advance Construction (AC) Schedule

Statewide Pro	ojects									ST	P: 2021 - 2025 (D)
Project	MPO	MassDOT Project Description	Prior Years	2021	2022	2023	2024	2025	Future STIP	Total AC Conversion	Adjusted TFPC
AC'd Year: 20)24										
606522	Merrimack Valley	ANDOVER- BRIDGE REHABILITATION, A-09- 036, I-495 OVER ST 28 (SB), A-09-037, I-495 OVER B&M AND MBTA, A-09-041, I-495 OVER ST 28 (NB)	\$0	\$0	\$0	\$0	\$45,169,983	\$62,992,053	\$95,404,059	\$62,992,053	\$131,458,071
605304	Merrimack Valley	HAVERHILL- BRIDGE REPLACEMENT, H-12- 007 & H-12-025, BRIDGE STREET (SR 125) OVER THE MERRIMACK RIVER AND THE ABANDONED B&M RR (PROPOSED BIKEWAY)	\$0	\$0	\$0	\$0	\$53,737,212	\$83,847,276	\$70,459,016	\$83,847,276	\$116,320,512
		Scheduled AC Conversions						\$146,839,329	\$165,863,075	\$146,839,329	\$247,778,583
		Non-Federal Aid*		\$325,000,579	\$281,003,144	\$199,178,221	\$230,743,888	\$386,424,222	\$440,909,052	\$1,422,350,054	\$1,844,747,474

Status of FFY 2020 investments

Projects that are currently programmed in the FFY 2020 element of the active FFY 2020-2024 STIP are scheduled to be advertised for contractual bid throughout the Federal Fiscal Year, (October 2019 – September 2020). The following tables depict the status of each project currently programmed in FFY 2020 with actual dates of advertisement or anticipated quarter of advertisement. The quarters of FFY 2020 listed in the following tables refer to the following calendar months:

- Quarter 1 (Q1): October 2019 through December 2019
- Quarter 2 (Q2): January 2020 through March 2020
- Quarter 3 (Q3): April 2020 through June 2020
- Quarter 4 (Q4): July 2020 through September 2020

•
(as of June 2020)

МРО	MassDOT Project ID	MassDOT Project Description	Project Type	Design Responsibility	Highway Design	ROW Status	Environmental Status	Total Federal Participating Cost	Advert Quarter	District	Comment
ADVERTISED ORIG		ADAMS- CHESHIRE- LANESBOROUGH- RESURFACING ON THE ASHUWILLTICOOK RAIL	Resurfacing DOT		Fired Desires	Et al	No.	¢ 5 077 050 40	0		ad date may move (see Env comms) removed
Berkshire	608351	TRAIL, FROM THE PITTSFIELD T.L. TO THE ADAMS VISITOR CENTER	Owned Non-Interstate	In-House District	Final Design	Final	Yes	\$ 5,277,958.10	3		from M Risk for State ROW with cert issuance
Pioneer Valley	600513	AGAWAM- RECONSTRUCTION OF ROUTE 187 FROM 425 FT. SOUTH OF S. WESTFIELD STREET TO ROUTE 57 (0.3 MILES - PHASE I)	Hwy Reconstr - No Added Capacity	Municipality Consultant	Final Design	Final	Yes	\$ 2,689,846.65	4	2	
Merrimack Valley	602418	AMESBURY- RECONSTRUCTION OF ELM STREET	Hwy Reconstr - No Added Capacity	Municipality Consultant	Final Design	Final	Yes	\$ 12,220,442.27	4	4	removed from High Risk with issuance of 404 permit
Montachusett	608260	ATHOL- BRIDGE REPLACEMENT, A-15-005, WASHINGTON AVE OVER ATHOL POND OUTLET & A-15-004, MORGAN AVE OVER ATHOL POND OUTLET	Bridge Replacement	MassDOT Consultant	Final Design	100%	Yes	\$ 2,160,028.50	2	2	
Montachusett	608612	ATHOL- BRIDGE REPLACEMENT, A-15-008, CRESCENT STREET OVER MILLERS RIVER	Bridge Replacement	MassDOT Consultant	Final Design	Final	No	\$ 5,112,455.15	2	2	
Southeastern Mass	608824	ATTLEBORO- PAVEMENT PRESERVATION AND RELATED WORK ON I-95	Resurfacing Interstate	In-House District	Final Design	Final	Yes	\$ 7,564,444.70	2	5	
Statewide	608222	BOURNE- WAREHAM- RESURFACING AND RELATED WORK ON ROUTE 25	Resurfacing DOT Owned Non-Interstate	In-House District	Final Design	Final	Yes	\$ 8,908,761.56	3	5	
Boston	608608	BRAINTREE- HIGHWAY LIGHTING IMPROVEMENTS AT I-93/ROUTE 3 INTERCHANGE	Lighting	MassDOT Consultant	Final Design	Final	Yes	\$ 5,880,446.26	3	6	
Northern Middlesex	608344	CHELMSFORD- INTERSECTION IMPROVEMENTS AT ROUTE 129 AND RIVERNECK ROAD	Roadway - Reconstr - Sidewalks and Curbing	Municipality Consultant	Final Design	Final	Yes	\$ 5,723,038.00	3	4	removed from M Risk with package to FAPRO and cert issued
Pioneer Valley	607560	CHICOPEE- HOLYOKE- INTERSTATE MAINTENANCE & RELATED WORK ON I-391	Resurfacing Interstate	In-House District	Final Design	100%	Yes	\$ 12,327,430.45	2	2	
Pioneer Valley	608600	CHICOPEE- WEST SPRINGFIELD- HIGHWAY LIGHTING UPGRADE ON I-91	Lighting	MassDOT Consultant	Final Design		Yes	\$ 4,767,386.90	1	2	
Montachusett	604961	CLINTON- RESURFACING & RELATED WORK ON ROUTE 110 (HIGH STREET)	Hwy Reconstr - Restr and Rehab	Municipality Consultant	Final Design	100%	Yes	\$ 3,153,673.76	3	3	ad date change due to required STIP amendment
District 4	609084	DISTRICT 4- EXPANSION OF ITS ROADWAY DEVICES FOR HIGHWAY OPERATIONS	Intelligent Transportation Sys	MassDOT Consultant	Final Design	Final	Yes	\$ 4,567,452.26	4	4	District 6 removed from scope - removed from M Risk in 4/16 PoP
District 5	609085	DISTRICT 5- EXPANSION OF ITS ROADWAY DEVICES FOR HIGHWAY OPERATIONS	Intelligent Transportation Sys	MassDOT Consultant	100% Design	100%	Yes	\$ 4,395,878.00	4	5	removed from M Risk in 4/16 PoP
Southeastern Mass	608223	FALL RIVER- RESURFACING AND RELATED WORK ON ROUTE 24	Resurfacing DOT Owned Non-Interstate	In-House District	Final Design	Final	Yes	\$ 10,968,247.33	3	5	
Southeastern Mass	608602	FALL RIVER- SOMERSET- STORMWATER IMPROVEMENTS ALONG I-195 AND ROUTE 79	Drainage	MassDOT Consultant	Final Design	Final	Yes	\$ 1,471,794.22	3	5	removed from M Risk with project going to FAPRO
Central Mass	607908	HOLDEN- BRIDGE MAINTENANCE OF H-18-028 & 029, I-190 OVER RIVER STREET & QUINAPOXET RIVER	Structures Maintenance	In-House District	Final Design	100%	Yes	\$ 470,400.00	1	3	removed from M Risk (design) upon adv.
Pioneer Valley	604962	HOLLAND- RESURFACING & RELATED WORK ON BRIMFIELD ROAD, FROM THE BRIMFIELD/HOLLAND T.L. TO WALES ROAD (1.4 MILES - PHASE I)	Hwy Reconstr - No Added Capacity	Municipality Consultant	Final Design	100%	Yes	\$ 3,160,597.47	2	2	removed from M Risk (design) upon advertising
Pioneer Valley	608251	HOLYOKE- SYSTEMATIC BRIDGE MAINTENANCE ON H-21-047 AND H-21-049	Bridge Maintenance	In-House District	Final Design	Final	Yes	\$ 2,057,728.94	3	2	
Montachusett	607848	HUBBARDSTON- RESURFACING AND RELATED WORK ON ROUTE 68, FROM WILLIAMSVILLE ROAD TO THE GARDNER C.L.	Hwy Reconstr - Restr and Rehab	Municipality Consultant	Final Design	100%	Yes	\$ 4,210,419.24	3	3	removed from M risk (muni ROW)
Berkshire	608928	HUNTINGTON- SYSTEMATIC BRIDGE MAINTENANCE, H-27-019, ROUTE 112 OVER SYKES BROOK	Bridge Maintenance	In-House District	Final Design	Final	Yes	\$ 526,506.25	2	1	
Montachusett	608475	LANCASTER- HARVARD- LITTLETON- RESURFACING AND RELATED WORK ON ROUTE 2	Resurfacing DOT Owned Non-Interstate	In-House District	Final Design	100%	Yes	\$ 18,558,221.75	1	3	
Northern Middlesex	608257	LOWELL- DECK REPLACEMENTS, L-15-068 (2H5) AND (2HG), LOWELL CONNECTOR OVER INDUSTRIAL AVENUE EAST	Bridge Preservation	In-House District	Final Design	100%	Yes	\$ 4,497,090.80	1	4	
Southeastern Mass	608828	MIDDLEBOROUGH- PAVEMENT PRESERVATION AND RELATED WORK ON I-495	Resurfacing Interstate	In-House District	Final Design	Final	Yes	\$ 6,719,202.00	2	5	removed from M Risk upon adv.
Southeastern Mass	608454	MIDDLEBOROUGH- RESURFACING AND RELATED WORK ON ROUTE 44	Resurfacing DOT Owned Non-Interstate	In-House District	Final Design	Final	Yes	\$ 8,301,989.10	1	5	

	_	
(as	of	Jui

МРО	MassDOT Project ID	MassDOT Project Description	Project Type	Design Responsibility	Highway Design	ROW Status	Environmental Status		Federal ating Cost	Advert Quarter	District	Comment
Pioneer Valley	608249	MIDDLEFIELD- BRIDGE SUPERSTRUCTURE REPLACEMENT, M-19-010, CHESTER ROAD OVER SMART BROOK	Bridge Reconstruction/Rehab	MassDOT	Final Design	Final	Yes		,121,197.18	2	1	
Berkshire	608243	NEW MARLBOROUGH- BRIDGE REPLACEMENT, N-08-010, UMPACHENE FALLS OVER KONKAPOT RIVER	Bridge Replacement	MassDOT Consultant	Final Design	100%	Yes	\$ 1	,785,864.35	3	1	
Merrimack Valley	608792	NEWBURYPORT- IMPROVEMENTS AT NOCK MIDDLE SCHOOL & MOLIN UPPER ELEMENTARY SCHOOL (SRTS)	Roadway - Reconstr - Sidewalks and Curbing	MassDOT Consultant	Final Design	Final	Yes	\$ 2	,245,076.00	4	4	
Merrimack Valley	606159	NORTH ANDOVER- INTERSECTION & SIGNAL IMPROVEMENTS AT ROUTE 125 & MASSACHUSETTS AVENUE	Hwy Reconstr - Minor Widening	MassDOT Consultant	Final Design	100%	Yes	\$5	,641,303.93	2	4	M Risk due to "interested" individual removed with advertising
Southeastern Mass	607531	NORTON- CORRIDOR IMPROVEMENTS & RELATED WORK ON EAST MAIN STREET (ROUTE 123), FROM PINE STREET TO I-495	Hwy Reconstr - Minor Widening	Municipality Consultant	Final Design	Final	Yes	\$ 7	,210,454.15	4	5	removed from M Risk in 4/16 PoP
Boston	608468	PEABODY- DANVERS- RESURFACING AND RELATED WORK ON ROUTE 1	Resurfacing DOT Owned Non-Interstate	In-House District	Final Design	100%	Yes	\$ 11	,373,388.30	1	4	removed from M Risk (design) upon advertising
Berkshire	608523	PITTSFIELD- BRIDGE REPLACEMENT, P-10-042, NEW ROAD OVER WEST BRANCH OF THE HOUSATONIC RIVER	Bridge Replacement	MassDOT Consultant	Final Design	75%	Yes	\$2	,745,959.43	3	1	removed from M Risk with issuance of muni ROW cert
Berkshire	603255	PITTSFIELD- BRIDGE REPLACEMENT, P-10-049, LAKEWAY DRIVE OVER ONOTA LAKE	Bridge Replacement	MassDOT Consultant	Final Design	100%	Yes	\$3	,649,959.66	4	1	removed from M Risk in 4/16 PoP
Boston	608234	RANDOLPH- BRIDGE PRESERVATION OF 2 BRIDGES: R-01-005 & R-01-007	Bridge Preservation	In-House District	Final Design	Final	Yes	\$4	,984,738.40	1	6	
Boston	608219	READING- WAKEFIELD- INTERSTATE MAINTENANCE AND RELATED WORK ON I-95	Resurfacing Interstate	In-House District	Final Design	Final	Yes	\$4	,605,018.00	1	4	
Southeastern Mass	607392	SEEKONK- INTERSECTION IMPROVEMENTS & RELATED WORK AT FALL RIVER AVENUE (ROUTE 114A) AND COUNTY STREET	Traffic Signals	Municipality Consultant	Final Design		Yes	\$2	,491,270.60	3	5	
Berkshire	608263	SHEFFIELD- BRIDGE REPLACEMENT, S-10-019, BERKSHIRE SCHOOL ROAD OVER SCHENOB BROOK	Bridge Replacement	MassDOT Consultant	Final Design	100%	Yes	\$3	,975,701.16	2	1	removed from M Risk upon adv.
Statewide	608582	STATEWIDE- VARIOUS SAFETY STRATEGIES TO ADDRESS SHSP -TO BE DETERMINED (2019)	Traffic Signals	MassDOT Consultant	Approved		No	\$ 10	,648,922.75	4		
Boston	607249	SUDBURY- INTERSECTION IMPROVEMENTS @ ROUTE 20 & LANDHAM ROAD	Traffic Signals	MassDOT Consultant	Final Design	Final	Yes	\$2	,004,318.20	3	3	
Northern Middlesex	608346	TEWKSBURY- INTERSECTION IMPROVEMENTS AT MAIN STREET, SALEM ROAD AND SOUTH STREET	Roadway - Reconstr - Sidewalks and Curbing	Municipality Consultant	Final Design	100%	Yes	\$3	,764,251.86	4	4	
Boston	608493	TOPSFIELD- RESURFACING AND RELATED WORK ON ROUTE 1	Resurfacing DOT Owned Non-Interstate	In-House District	Final Design	100%	Yes	\$2	,812,044.60	2	4	
Pioneer Valley	603783	WESTFIELD- COLUMBIA GREENWAY RAIL TRAIL CONSTRUCTION (CENTER DOWNTOWN SECTION)	Bikeway/Bike Path Construction	Municipality Consultant	Final Design	100%	Yes	\$7	,406,705.96	3	2	
Montachusett	607446	WESTMINSTER- INTERSECTION IMPROVEMENTS, ROUTE 2A AT ROUTE 140	Traffic Signals	MassDOT Consultant	Final Design	Final	Yes	\$2	,576,892.37	1	3	
Montachusett	608728	WINCHENDON- RESURFACING & RELATED WORK ON ROUTE 202, FROM THE TEMPLETON TOWN LINE TO MAIN STREET (3.1 MILES)	Resurfacing DOT Owned Non-Interstate	In-House District	Final Design		Yes	\$ 1	,795,874.70	1	2	
Central Mass	601368	WORCESTER- RESURFACING & RELATED WORK ON ROUTE 122 (GRAFTON STREET), FROM WASHINGTON SQUARE TO RICE SQUARE (1.4 MILES)	Hwy Reconstr - No Added Capacity	Municipality Consultant	Final Design	100%	Yes	\$7	,580,255.15	4	3	removed from M Risk in 4/16 PoP
Central Mass	607757	WORCESTER- SIGNAL & INTERSECTION IMPROVEMENTS ON ROUTE SR 122A (PROVIDENCE STREET) AT MILLBURY STREET & MCKEON ROAD	Hwy Reconstr - Restr and Rehab	MassDOT Consultant	Final Design	100%	Yes	\$	878,862.13	3	3	removed from High risk (State ROW) per 12/4 PoP Meeting
Pioneer Valley	606912	WORTHINGTON- RECONSTRUCTION & RELATED WORK ON ROUTE 143 (PHASE I) COLD STREET TO CHESTERFIELD TOWN LINE	Hwy Reconstr - No Added Capacity	Municipality Consultant	100% Design	100%	No	\$8	,720,199.00	4	1	
		TID					47	\$ 245	,709,697.54			
Old Colony	608143	ABINGTON- BROCKTON- INTERSECTION IMPROVEMENTS AT NORTH QUINCY STREET, BOUNDARY AVENUE AND CHESTNUT STREET	Traffic Signals	Municipality Consultant	Final Design	100%	Yes	\$ 2	,482,238.87	4	5	removed from Muni ROW H Risk
Boston	606223	ACTON- CONCORD- BRUCE FREEMAN RAIL TRAIL CONSTRUCTION, INCLUDES REPLACING BRIDGE C-19-037, RAIL TRAIL OVER NASHOBA BROOK, NEW BRIDGE C-19- 039, RAIL TRAIL OVER ROUTE 2 & NEW CULVERT C-19-040, ROUTE 2 OVER WILDLIFE CROSSING (PHASE II-B)	Bikeway/Bike Path Construction	Municipality Consultant	100% Design	100%	No	\$ 10	,695,883.13	4	4	
Cape Cod	606272	BARNSTABLE- INTERSECTION IMPROVEMENTS AT IYANOUGH ROAD (ROUTE 28) AND YARMOUTH ROAD	Hwy Reconstr - Minor Widening	MassDOT Consultant	Final Design	100%	Yes	\$ 11	,535,820.50	4	5	
Pioneer Valley	608412	BELCHERTOWN- IMPROVEMENTS & RELATED WORK ON ROUTES 202 & 21, FROM	Hwy Reconstr - Minor	Municipality	100% Design	100%	Yes	\$ 5	,304,015.94	4	2	
	000112	TURKEY HILL ROAD TO SOUTH MAIN STREET (1.2 MILES)	Widening	Consultant		.0070	100		,201,010.04	•	-	

FFY 2020 Project Status Report (as of June 2020)

МРО	MassDOT Project ID	MassDOT Project Description	Project Type	Design Responsibility	Highway Design	ROW Status	Environment Status	Total Federal articipating Cost	Advert Quarter	District	Comment
Boston	608755	BOSTON- INTERSECTION IMPROVEMENTS MORTON STREET (ROUTE 203) AT BLUE HILL AVE, AT COURTLAND ROAD/HAVELOCK STREET, AND AT HARVARD STREET	Traffic Signals	MassDOT Consultant	75% Design	75%	No	\$ 2,583,773.83	4	6	Env High Risk removed 2/22 per Bryan C.
Boston	605789	BOSTON- RECONSTRUCTION OF MELNEA CASS BOULEVARD	Hwy Reconstr - Minor Widening	Municipality Consultant	100% Design	100%	Yes	\$ 27,291,106.89	4	6	
Cape Cod	608571	BOURNE TO FALMOUTH- GUIDE AND TRAFFIC SIGN REPLACEMENT ON A SECTION OF ROUTE 28	Structural Signing	MassDOT Consultant	100% Design	100%	No	\$ 943,596.25	4	5	
Central Mass	608190	BROOKFIELD- EAST BROOKFIELD- BRIDGE REPLACEMENT, B-26-006 = E-02-001, SOUTH POND ROAD OVER SOUTH POND INLET	Bridge Replacement	MassDOT Consultant	Final Design	75%	No	\$ 3,369,382.25	4	3	2 town ROW cert
Boston	606316	BROOKLINE- PEDESTRIAN BRIDGE REHABILITATION, B-27-016, OVER MBTA OFF CARLTON STREET	Bridge Reconstruction/Rehab	Municipality Consultant	100% Design	100%	Yes	\$ 4,151,822.00	4	6	Switched from H to M Risk on 5/1
Franklin	606507	CHARLEMONT- ROADWAY RECONSTRUCTION AND VILLAGE CENTER TRAFFIC CALMING ON ROUTE 2, FROM MM 29.5 TO MM 31.0	Hwy Reconstr - No Added Capacity	In-House District	Final Design	75%	No	\$ 7,860,322.11	4	1	added back to H Risk in 4/23 POP due to NEPA approval delay - removed from High risk per Johr B's email on 1/31
Boston	608206	CHELSEA TO DANVERS- GUIDE AND TRAFFIC SIGN REPLACEMENT ON A SECTION OF US ROUTE 1	Structural Signing	MassDOT Consultant	Final Design	100%	No	\$ 7,018,349.15	4	4	
Pioneer Valley	607736	CHICOPEE- SOUTH HADLEY- SIGNAL & INTERSECTION IMPROVEMENTS AT 13 INTERSECTIONS ALONG ROUTE 33 (MEMORIAL DRIVE), FROM FULLER ROAD TO ABBEY STREET	Traffic Signals	MassDOT Consultant	100% Design	100%	Yes	\$ 6,598,138.78	4	2	
Boston	608587	DEDHAM- RECONSTRUCTION & RELATED WORK OF BRIDGE STREET (ROUTE 109) AND AMES STREET	Resurfacing DOT Owned Non-Interstate	MassDOT Consultant	100% Design	75%	No	\$ 6,754,257.60	4	6	
District 1	608225	DISTRICT 1- ADA RETROFITS AT VARIOUS LOCATIONS	New Sidewalks and Curbing	MassDOT Consultant	100% Design	100%	No	\$ 624,842.50	4	1	
District 2	608226	DISTRICT 2- ADA RETROFITS AT VARIOUS LOCATIONS	New Sidewalks and Curbing	MassDOT Consultant	100% Design	75%	Yes	\$ 666,559.63	4	2	conditional cert but to check if we can adv based on design readiness
Old Colony	607941	EAST BRIDGEWATER- RESURFACING AND SIDEWALK CONSTRUCTION ON BEDFORD STREET (ROUTE 18), FROM WHITMAN STREET (ROUTE 106) TO CENTRAL STREET	Hwy Reconstr - Restr and Rehab	MassDOT Consultant	100% Design	100%	Yes	\$ 9,065,529.76	4	5	due 8/2 - ad date can be moved up to middle
Montachusett	608193	FITCHBURG- LEOMINSTER- TWIN CITIES RAIL TRAIL CONSTRUCTION (PHASE I)	Bikeway/Bike Path Construction	Other	100% Design	100%	No	\$ 7,993,904.54	4	3	split into 2 projects - see #609411 for phase II
Pioneer Valley	607474	GRANBY- SOUTH HADLEY- RESURFACING & RELATED WORK ON ROUTE 202, FROM LYMAN STREET SOUTH HADLEY TO PLEASANT STREET GRANBY (2 MILES)	Resurfacing DOT Owned Non-Interstate	MassDOT Consultant	Final Design	75%	Yes	\$ 5,226,922.80	4	2	
Pioneer Valley	608790	HOLYOKE- IMPROVEMENTS AT KELLY COMMUNITY SCHOOL (SRTS)	Roadway - Reconstr - Sidewalks and Curbing	MassDOT Consultant	100% Design	75%	Yes	\$ 1,128,227.50	4	2	Secretary rejected DER, project may be in jeapardy for adv; removed from muni ROW H
Boston	607428	HOPEDALE- MILFORD- RESURFACING & INTERSECTION IMPROVEMENTS ON ROUTE 16 (MAIN STREET), FROM WATER STREET WEST TO APPROXIMATELY 120 FEET WEST OF THE MILFORD/HOPEDALE T.L AND THE INTERSECTION OF ROUTE 140.	Hwy Reconstr - Restr and Rehab	Municipality Consultant	Final Design	100%	Yes	\$ 3,260,057.82	4	3	
Montachusett	607127	HUBBARDSTON- BRIDGE REPLACEMENT, H-24-009, EVERGREEN ROAD OVER MASON BROOK	Bridge Replacement	MassDOT Consultant	100% Design	100%	No	\$ 2,762,767.90	4	3	Article 97
Boston	604952	LYNN- SAUGUS- BRIDGE REPLACEMENT, L-18-016=S-05-008, ROUTE 107 OVER THE SAUGUS RIVER (AKA - BELDEN G. BLY BRIDGE)	Bridge Replacement	MassDOT Consultant	Final Design	100%	No	\$ 83,110,137.30	4	4	date moved due to Env permits
Southeastern Mass	606709	NEW BEDFORD- CORRIDOR IMPROVEMENTS AND RELATED WORK ON KINGS HIGHWAY, FROM CHURCH STREET TO THE KINGS HIGHWAY BRIDGE (N-06-036) OVER ROUTE 140	Hwy Reconstr - Minor Widening	Municipality Consultant	100% Design	75%	Yes	\$ 10,361,130.78	4	5	removed from M Risk in 4/16 PoP
Boston	607330	MILTON- DECK RECONSTRUCTION OVER SE EXPRESSWAY (EAST MILTON SQUARE), INCLUDES PARKING & NEW LANDSCAPED AREA	Hwy Reconstr - Restr and Rehab	Municipality Consultant	100% Design	75%	Yes	\$ 3,686,216.61	4	6	removed from muni ROW H Risk
Boston	605034	NATICK- RECONSTRUCTION OF ROUTE 27 (NORTH MAIN STREET), FROM NORTH AVENUE TO THE WAYLAND T.L.	Hwy Reconstr - Restr and Rehab	Municipality Consultant	100% Design	100%	No	\$ 18,381,812.25	4	3	removed from muni H Risk
Boston	606635	NEEDHAM- NEWTON- RECONSTRUCTION OF HIGHLAND AVENUE, NEEDHAM STREET & CHARLES RIVER BRIDGE, N-04-002, FROM WEBSTER STREET (NEEDHAM) TO ROUTE 9 (NEWTON)	Hwy Reconstr - Restr and Rehab	MassDOT Consultant	Final Design	100%	No	\$ 29,547,464.40	4	6	
Central Mass	603251	WORCESTER- SIGNAL AND INTERSECTION IMPROVEMENTS AT HOLDEN STREET, DRUMMOND AVENUE & SHORE DRIVE	Traffic Signals	Municipality Consultant	Final Design	Final	Yes	\$ 2,713,999.97	4	3	removed from H Risk in 4/23 PoP
Central Mass	608892	SOUTHBRIDGE- QUINEBAUG RIVER BANK STABILIZATION	Bikeway/Bike Path Construction	MassDOT Consultant	25% Design	25%	No	\$ 356,612.50	4	3	Rail Trail removed from scope
Pioneer Valley	608411	SPRINGFIELD- INTERSECTION IMPROVEMENTS AT BAY STREET AND BERKSHIRE AVENUE	Traffic Signals	Municipality Consultant	Final Design	100%	Yes	\$ 2,217,167.20	4	2	removed from M Risk
Statewide	608838	STATEWIDE- EXPANSION OF HIGHWAY OPERATIONS CENTER INCIDENT DETECTION SYSTEMS	Intelligent Transportation Sys	MassDOT Consultant	Approved		No	\$ 1,500,000.00	4		will go out as a G&S conract
Montachusett	608259	TOWNSEND- BRIDGE REPLACEMENT, T-07-013, WEST MEADOW ROAD OVER LOCKE BROOK	Bridge Replacement	MassDOT Consultant	Final Design	75%	No	\$ 3,199,022.22	4	3	
Central Mass	606125	UPTON- RECONSTRUCTION OF HIGH STREET AND HOPKINTON ROAD (PHASE I)	Hwy Reconstr - Restr and Rehab	Municipality Consultant	100% Design	100%	No	\$ 6,728,764.45	4	3	removed from M Risk in 4/16 PoP
Central Mass	604948	UXBRIDGE- RECONSTRUCTION OF ROUTE 122 (NORTH MAIN STREET), FROM HARTFORD AVENUE TO ROUTE 16	Hwy Reconstr - No Added Capacity	Municipality Consultant	Final Design	Final	Yes	\$ 4,774,945.20	4	3	
Dioneer Valley	607987	WARE- INTERSECTION IMPROVEMENTS @ MAIN STREET, WEST STREET, NORTH STREET, SOUTH STREET & CHURCH STREET	Traffic Signals	Municipality Consultant	Final Design	100%	Yes	\$ 2,456,062.34	4	2	removed from Desigh H Risk - design was affecting parking for businesses
Central Mass	609003	WELLESLEY TO WORCESTER- CONNECTED VEHICLE TIMING AND COMMUNICATION CORRIDOR IMPROVEMENTS ON ROUTE 9	Traffic Signals	MassDOT Consultant	Approved		No	\$ 4,800,000.00	4	3	going through RFP process and ad date for tracking purposes only
Martha's Vineyard	607411	TISBURY- BIKE & PEDESTRIAN IMPROVEMENTS ALONG BEACH ROAD, FROM THE TERMINATION OF THE EXISTING SHARED USE PATH WESTERLY TO THE FIVE CORNERS INTERSECTION	Hwy Reconstr - Restr and Rehab	MassDOT Consultant	Final Design	100%	Yes	\$ 4,896,829.40	4	5	removed from State ROW H Risk
Northern Middlesex	607534	TEWKSBURY- BRIDGE PRESERVATION, T-03-003, MILL STREET OVER SHAWSHEEN RIVER	Bridge Preservation	MassDOT Consultant	Final Design	75%	No	\$ 485,582.50	4	4	ad date changed due to appraiser passing on wrong plans and delaying BoS meeting to vote;
Berkshire	607760	PITTSFIELD- INTERSECTION & SIGNAL IMPROVEMENTS AT 9 LOCATIONS ALONG SR 8 & SR 9	Traffic Signals	MassDOT Consultant	75% Design	25%	Yes	\$ 3,862,669.20	4	1	article 97 H Risk factor removed
Pioneer Valley	606555	NORTHAMPTON- ROUNDABOUT CONSTRUCTION AT INTERSECTION ROUTES 5/10 (NORTH KING STREET) & HATFIELD STREET	Hwy Reconstr - No Added Capacity	Municipality Consultant	75% Design	75%	No	\$ 3,921,682.36	4	2	Moved to Sept due ROW plans being received late - from M to High Risk
Boston	608205	READING TO LYNNFIELD- GUIDE AND TRAFFIC SIGN REPLACEMENT ON A SECTION OF 1- 95 (SR 128)	Structural Signing	MassDOT Consultant	100% Design	100%	No	\$ 4,405,206.50	4	4	
		D IN/TO BE ADVERTISED					40	\$ 318,722,824.93			
Boston	607954	DANVERS- BRIDGE REPLACEMENT, D-03-018, ST 128 OVER WATERS RIVER	Bridge Replacement	MassDOT Consultant	Final Design		Yes	\$ 25,260,586.78	3	4	new ad cost = \$22,349,425.42 but took credit for most in 2017 and can only for the difference

FFY 2020 Project Status Report

МРО	MassDOT Project ID	MassDOT Project Description	Project Type	Design Responsibility	Highway Design	ROW Status	Environmental Status	Total Federal Participating Cost	Advert Quarter	District	Comment
Boston	609371	NORWOOD- CONCRETE MEDIAN BARRIER REPLACEMENT ON ROUTE 1			75% Design		No	\$ 976,353.1	3 4	5	repurposed Federal Earmark to expire end of year
Pioneer Valley	609429	PALMER- WARE- RESURFACING OF ROUTE 32			25%/75%		No	\$ 2,874,453.89	4	2	repurpoed Federal Earmark to expire end of yea
Statewide	609293	STATEWIDE- OPERATION AND MAINTENANCE OF THE GOTIME SYSTEM	Intelligent Transportation Sys	MassDOT Consultant	Final Design		No	\$ 5,638,941.00	3		
Southeastern Mass	609310	TAUNTON- BUILDING DEMOLITION AT MASSDOT MAINTENANCE FACILITY			75% Design		No	\$ 460,462.5) 4	5	Earmarked Funds
Central Mass	609226	WORCESTER- KELLEY SQUARE SAFETY IMPROVEMENTS ON MADISON STREET AND VERNON STREET	Traffic Signals	MassDOT Consultant	Final Design		No	\$ 14,444,067.24	4	3	
							6	\$ 49,654,864.54			
ON ORIGINAL STIP/	AMENDED OF										
Boston	608347	BEVERLY- INTERSECTION IMPROVEMENTS @ 3 LOCATIONS: CABOT STREET (ROUTE 1A/97) @ DODGE STREET (ROUTE 1A), COUNTY WAY, LONGMEADOW ROAD & SCOTT STREET, MCKAY STREET @ BALCH STREET & VETERANS MEMORIAL BRIDGE (ROUTE 1A) AT RANTOUL, CABOT, WATER & FRONT STREETS			75% Design			\$ 5,013,382.34		4	moved out due to design
District 6	608796	DISTRICT 6- ADA RETROFITS AT VARIOUS LOCATIONS			Approved			\$ 1,402,600.00		6	moved out due to similar NFA CIP project in ad year
Berkshire	607254	NORTH ADAMS- WILLIAMSTOWN- MOHAWK BICYCLE/PEDESTRIAN TRAIL			75% Design			\$ 6,015,525.20		1	moved out due to design and muni ROW
Boston	608079	SHARON- BRIDGE REPLACEMENT, S-09-003 (40N), MASKWONICUT STREET OVER AMTRAK/MBTA			25% Design			\$ 2,798,086.66		5	moved out due to design
Boston	608255	STOW- BRIDGE REPLACEMENT, S-29-011, BOX MILL ROAD OVER ELIZABETH BROOK			25% Design			\$ 2,716,872.97		3	moved out due to design
	-						5	\$ 17,946,467.17			
				Advertised Orig	inal STIP		47	\$ 245,709,697.54			
									-		

Advertised C To Be Adver Not On Origi On Original S Total Advert

ertised Original STIP	40	\$ 318,722,824.93
iginal STIP Amended In	6	\$ 49,654,864.54
al STIP Amended Off	5	\$ 17,946,467.17
ertisements	98	\$ 632,033,854.18

Air quality

Nearly all of Massachusetts was designated on May 21, 2012 by EPA (with limited exceptions) as "unclassifiable/attainment" for the latest ozone standard. However, due to the recent U.S. Court of Appeals decision in *South Coast Air Quality Management District v. EPA*, Case No. 15-1115 that struck down portions of the 2008 Ozone NAAQS SIP Requirements Rule, along with the antibacksliding requirements associated with the revocation of the 1997 ozone NAAQS conformity determination, a Transportation Improvement Program (TIP) air quality conformity determination was required for each MPO in the Commonwealth. This conformity determination was finalized in July 2019 after each MPO endorsed an amended long range transportation plan and will include the Commonwealth providing a conformity analysis (see Appendix A for the full conformity determination). Massachusetts' air quality conformity determination was documented, reviewed and approved by FHWA, FTA, the US Environmental Protection Agency (EPA) and Department of Environmental Protection (DEP).

Greenhouse gas impacts

This section summarizes the greenhouse gas (GHG) impacts anticipated to result from the projects that are included in this FFY 2021–2025 STIP. It includes a summary of the state laws and policies that call for reducing greenhouse gas in the Commonwealth in order to mitigate global climate change; actions that respond to these state laws and policies; the role of regional planning and STIP development in reducing GHG emissions and tracking these reductions; and the projected GHG emission impacts from the projects programmed in the STIP.

State policy context

The Global Warming Solutions Act (GWSA), which was signed into law in August 2008, makes Massachusetts a leader in setting aggressive and enforceable GHG reduction targets, and implementing policies and initiatives to achieve these targets. In keeping with the law, on December 29, 2010, the Massachusetts Executive Office of Energy and Environmental Affairs (EOEEA), in consultation with other state agencies and the public, released the Massachusetts Clean Energy and Climate Plan for 2020.

In August 2017, the Massachusetts Department of Environmental Protection amended an existing regulation, 310 CMR 60.05: Global Warming Solutions Act Requirements for Transportation, to require that MPOs use GHG impacts as an evaluation criterion for project prioritization and annually evaluate the aggregate GHG impacts of TIPs. It also requires that MassDOT annually evaluate the aggregate GHG impact of the STIP. The targets for overall statewide GHG emissions are:



The role of MPOs

The Commonwealth's MPOs are integrally involved in supporting the GHG reductions mandated under the GWSA. The MPOs are most directly involved through the promotion of healthy transportation modes through prioritizing and programming an appropriate balance of roadway, transit, bicycle and pedestrian investments – and assisting smart growth development patterns through the creation of a balanced, multi-modal transportation system. This is realized through the transportation goals and policies espoused in their respective 2020 Regional Transportation Plans (RTPs); the major projects planned in those RTPs; and the mix of new transportation projects that are programmed and implemented through the TIPs. The GHG evaluation process enables the MPOs to estimate GHG impacts of planned and programmed projects, and also to use GHG impacts as a criterion in prioritizing transportation projects.

Project-level GHG impact evaluation

The MPOs' TIPs include both the larger, regionally-significant projects from the RTPs, which are reported in the statewide GHG report, as well as smaller projects that are not included in the RTP but that may nevertheless have impacts on GHG emissions. The primary objective of this effort is to enable the MPOs to evaluate expected GHG impacts of all projects and to use this information as a criterion for prioritizing and programming projects.

MassDOT developed spreadsheets used by the MPOs to estimate the CO₂ impacts of quantifiable projects. The data and analysis required for these calculations is available from functional design reports that are submitted for projects that would produce a measurable GHG impact.

Projects with quantified impacts

RTP Projects

Major capacity expansion projects are expected to have a significant impact on GHG emissions. These projects are included in each MPO's RTPs and analyzed using either the statewide model or the Boston MPO's regional model, which reflect GHG impacts. As a result, no independent TIP calculations are required.

Quantified Decrease in Emissions

The following categories of projects are expected to produce a measurable decrease in GHG emissions, and TIP projects that fall under these categories should undergo a quantitative analysis if they have not already been included in the RTP.

- Quantified Decrease in Emissions from Traffic Operational Improvement - An intersection reconstruction or signalization project that is projected to reduce delay and congestion.
- Quantified Decrease in Emissions from Pedestrian and Bicycle Infrastructure - A shared-use path that enables increased walking and biking and decreases vehicle-miles traveled (VMT).
- Quantified Decrease in Emissions from New/Additional Transit Service - A bus or shuttle service that enables increased transit ridership and decreased VMT.
- Quantified Decrease in Emissions from a Park and Ride Lot A parkand-ride lot that enables increased transit ridership/ increased ridesharing and decreased VMT.
- Quantified Decrease in Emissions from Bus Replacement a bus replacement that directly reduces GHG emissions generated by service.
- Quantified Decrease in Emissions from Complete Streets Improvements - Improvements to roadway networks that include the addition of bicycle and pedestrian accommodations where none were present before.

- Quantified Decrease in Emissions from Alternative Fuel Vehicle Procurements – A vehicle procurement where alternative fuel/advanced technology vehicles replace traditional gas or diesel vehicles.
- Quantified Decrease in Emissions from Anti-idling Strategies Implementation of policies such as limiting idling allowed, incorporating anti-idling technology into fleets and using LED lights on trucks for the purpose of illuminating worksites.
- Quantified Decrease in Emissions from Bike Share Projects A new bike share project or capacity added to an existing project.
- Quantified Decrease in Emissions from Induced Travel Projects A project that changes roadway capacity
- Quantified Decrease in Emissions from Speed Reduction Programs Programs that reduce speed to no less than 55 miles per hour.
- Quantified Decrease in Emissions from Transit Signal Priority
 Projects A project that applies this technology to a signal intersection or along a corridor that impacts bus service.
- Quantified Decrease in Emissions from Truck Stop Electrification Projects – A new truck stop electrification project or capacity added to an existing project.
- Quantified Decrease in Emissions from Other Improvement

Quantified Increase in Emissions

Projects expected to produce a measurable increase in emissions should be estimated and labeled as such in the TIP GHG report.

Projects with no assumed quantitative impacts

No Assumed Impact/Negligible Impact on Emissions

Projects that do not change the capacity or use of a facility (e.g. roadway median barrier or retaining wall replacement, or a bridge rehabilitation/replacement that restores the bridge to its previous condition) are assumed to have no/negligible GHG impact and are labeled as such in the TIP GHG report.

Qualitative Decrease in Emissions

Projects expected to produce a minor decrease in emissions that cannot be calculated with any precision. Examples of such projects include e-bikes and e-scooters, roadway repaving, signage improvement, ITS improvement, or transit marketing/customer experience improvement. These projects are labeled as such in the TIP GHG report.

Qualitative Increase in Emissions

Projects expected to produce a minor increase in emissions that cannot be calculated with any precision. These are labeled as such in the TIP GHG report.

Greenhouse gas impact tables for FFY 2021 – 2025 TIPs

The tables summarizing the calculated quantitative and assumed qualitative impacts of the projects included in each regional FFY 2021–2025 TIPs are found following the investment tables at the end of the STIP.

Public comment

The FFY 2021-2025 STIP was released for public comment on <u>MassDOT's STIP</u> website on May 12, 2020 through June 1, 2020 in alignment with MassDOT's SFY 2021 Capital Investment Plan (CIP). Comments were invited to be mailed to the STIP Coordinator, MassDOT, Office of Transportation Planning, 10 Park Plaza Room 4150, Boston MA 02116, by fax to 857-368-0639, or by e-mail to planning@dot.state.ma.us. MassDOT's Legal notices were published on May 12th in the following news outlets:

- Berkshire Eagle
- Cape Cod Times
- Boston Globe
- Springfield Republican
- Worcester Telegram

While no public comments were received directly on the STIP, the Commonwealth's MPOs collectively received approximately 200 comments on their individual Transportation Improvement Programs (TIPs) during their respective public outreach efforts, and MassDOT received approximately 708 comments on the draft CIP through June 5, 2020. 2021-2025 investment tables

Page intentionally left blank



															STIP: 2021 - 2025 (D
Year	MassDOT Project ID	MPO	Municipality	MassDOT Project Description	District	Funding Source	Adjusted TFPC	Total Programmed Funds	Federal Funds	Non Federal Funds	MPO Project Score	PSAC Score	Earmark Details	Proponent	Other Information
ederal Fi	scal Year 2021	1						\$897,673,005	\$740,182,130	\$157,490,875					
ection 1/	A / Regionally F	Prioritized Projects	S					\$229,457,676	\$184,296,533	\$45,161,143					
oadway	Reconstructior	ו						\$128,296,659	\$102,999,785	\$25,296,874					
2021	601607	Boston Region	Hull	HULL- RECONSTRUCTION OF ATLANTIC AVENUE AND RELATED WORK FROM NANTASKET AVENUE TO COHASSET TOWN LINE	5	STBG	\$7,984,486	\$7,984,486	\$6,387,589	\$1,596,897	44	26		Hull	Construction; Total Cost = \$7,984,486; MPO Evaluation Score = 44
2021	606220	Central Mass	Hardwick	HARDWICK- RESURFACING & RELATED WORK ON THE GILBERTVILLE SECTIONS OF ROUTES 32 AND 32A	2	STBG	\$5,031,718	\$5,031,718	\$4,025,374	\$1,006,344	12	44		Hardwick	Construction, Total Project Cost = \$5,031,718, Design Status = 100%
2021	606406	Berkshire Region	Multiple	HINSDALE- PERU- RECONSTRUCTION OF SKYLINE TRAIL (MIDDLEFIELD ROAD)	1	STBG	\$6,016,381	\$6,016,381	\$4,813,105	\$1,203,276	3 of 8	27		MassDOT	STBG; Total Project Cost = 6,016,381
2021	606463	Franklin Region	Buckland	BUCKLAND- RECONSTRUCTION & MINOR WIDENING ON CONWAY STREET, SUMMER STREET, SOUTH STREET & CONWAY ROAD	1	STBG	\$7,868,506	\$2,887,813	\$2,310,250	\$577,563	9.1	34.5		Buckland	Construction. Total project cost \$7,868,506. A/o over 2 years. TEC score 9.1.
2021	606476	Boston Region	Boston	BOSTON- ROADWAY, CEILING & WALL RECONSTRUCTION, NEW JET FANS, AND OTHER CONTROL SYSTEMS IN SUMNER TUNNEL	6	STBG	\$121,677,818	\$15,801,912	\$12,641,530	\$3,160,382	N/A			MassDOT	Construction; NHPP+HSIP+Other Federal Aid Total Cost = \$126,544,931; Total MPO Contribution = \$22,115,687; AC schedule over years (2021-2023). MPO funding now has 2-
2021	606501	Boston Region	Holbrook	HOLBROOK- RECONSTRUCTION OF UNION STREET (ROUTE 139), FROM LINFIELD STREET TO CENTRE STREET/WATER STREET	5	STBG	\$4,563,878	\$2,747,540	\$2,198,032	\$549,508	45	41		Holbrook	Construction; TAP+STBG+Earmark Total Cost = \$4,563,878; MPO Evaluation Score = 45; TA Proponent = Holbrook
2021	606501	Boston Region	Holbrook	HOLBROOK- RECONSTRUCTION OF UNION STREET (ROUTE 139), FROM LINFIELD STREET TO CENTRE STREET/WATER STREET	5	ΤΑΡ	\$4,563,878	\$289,088	\$231,270	\$57,818	45	41		Holbrook	Construction; TAP+STBG+Earmark Total Cost = \$4,563,878; MPO Evaluation Score = 45; TA Proponent = Holbrook
2021	607217	Old Colony	Easton	EASTON- CORRIDOR IMPROVEMENTS ON DEPOT STREET (ROUTE 123), FROM NEWELL CIRCLE TO WASHINGTON STREET (ROUTE 138)	5	CMAQ	\$10,502,923	\$1,139,886	\$911,909	\$227,977	38.89	39.5		Easton	a) Construction; b) Total Project Cost = \$10,502,923 w/ \$9,018,229 of STBG funding, \$1,139,886 of CMAQ funding, and \$344,808 of TAP funding; d) MPO score 38.89
2021	607217	Old Colony	Easton	EASTON- CORRIDOR IMPROVEMENTS ON DEPOT STREET (ROUTE 123), FROM NEWELL CIRCLE TO WASHINGTON STREET (ROUTE 138)	5	STBG	\$10,502,923	\$9,018,229	\$7,214,583	\$1,803,646	38.89	39.5		Easton	a) Construction; b) Total Project Cost = \$10,502,923 w/ \$9,018,229 of STBG funding, \$1,139,886 of CMAQ funding, and \$344,808 of TAP funding; d) MPO score 38.89
2021	607217	Old Colony	Easton	EASTON- CORRIDOR IMPROVEMENTS ON DEPOT STREET (ROUTE 123), FROM NEWELL CIRCLE TO WASHINGTON STREET (ROUTE 138)	5	ΤΑΡ	\$10,502,923	\$344,808	\$275,846	\$68,962	38.89	39.5		Easton	a) Construction; b) Total Project Cost = \$10,502,923 w/ \$9,018,229 of STBG funding, \$1,139,886 of CMAQ funding, and \$344,808 o TAP funding; d) MPO score 38.89
2021	607319	Cape Cod	Mashpee	MASHPEE- CORRIDOR IMPROVEMENTS & RELATED WORK ON NATHAN ELLIS HIGHWAY (ROUTE 151), FROM MASHPEE ROTARY TO FALMOUTH T.L.	5	CMAQ	\$15,934,387	\$1,146,285	\$917,028	\$229,257	81	54		Mashpee	AC over 2021-2023; Municipality is TAP proponent; RSA conducted; CMAQ analysis approved October 2019
2021	607319	Cape Cod	Mashpee	MASHPEE- CORRIDOR IMPROVEMENTS & RELATED WORK ON NATHAN ELLIS HIGHWAY (ROUTE 151), FROM MASHPEE ROTARY TO FALMOUTH T.L.	5	HSIP	\$15,934,387	\$458,514	\$412,663	\$45,851	81	54		Mashpee	AC over 2021-2023; Municipality is TAP proponent; RSA conducted; CMAQ analysis approved October 2019
2021	607319	Cape Cod	Mashpee	MASHPEE- CORRIDOR IMPROVEMENTS & RELATED WORK ON NATHAN ELLIS HIGHWAY (ROUTE 151), FROM MASHPEE ROTARY TO FALMOUTH T.L.	5	STBG	\$15,934,387	\$9,346,426	\$7,477,141	\$1,869,285	81	54		Mashpee	AC over 2021-2023; Municipality is TAP proponent; RSA conducted; CMAQ analysis approved October 2019
2021	607319	Cape Cod	Mashpee	MASHPEE- CORRIDOR IMPROVEMENTS & RELATED WORK ON NATHAN ELLIS HIGHWAY (ROUTE 151), FROM MASHPEE ROTARY TO FALMOUTH T.L.	5	ΤΑΡ	\$15,934,387	\$205,809	\$164,647	\$41,162	81	54		Mashpee	AC over 2021-2023; Municipality is TAP proponent; RSA conducted; CMAQ analysis approved October 2019
2021	607328	Berkshire Region	Adams	ADAMS- PAVEMENT REHABILITATION & RELATED WORK ON ROUTE 8	1	STBG	\$8,849,818	\$359,996	\$287,997	\$71,999	6 of 8	35		Adams	STBG; AC 2 of 2; Total Project cost = 8,849,818; AC 1 of 2 programed in FFY 2020
2021	607431	Montachusett	Westminster	WESTMINSTER- RESURFACING & RELATED WORK ON ROUTE 140, FROM ROUTE 2A TO PATRICIA ROAD	3	STBG	\$1,459,855	\$1,459,855	\$1,167,884	\$291,971	32	29		Westminster	Construction; STBG; FFY 2021
2021	607652	Boston Region	Everett	EVERETT- RECONSTRUCTION OF FERRY STREET, SOUTH FERRY STREET AND A PORTION OF ELM STREET	4	CMAQ	\$31,830,657	\$1,884,270	\$1,507,416	\$376,854	73	61		Everett	Construction; CMAQ+STBG+HSIP+TAP Total Cost = \$25,000,000; 2-year AC schedule (202 2022); MPO Evaluation Score = 73; TAP
2021	607652	Boston Region	Everett	EVERETT- RECONSTRUCTION OF FERRY STREET, SOUTH FERRY STREET AND A PORTION OF ELM STREET	4	HSIP	\$31,830,657	\$1,050,296	\$945,266	\$105,030	73	61		Everett	Construction; CMAQ+STBG+HSIP+TAP Total Cost = \$25,000,000; 2-year AC schedule (202 2022); MPO Evaluation Score = 73; TAP
	607652	Boston Region		EVERETT- RECONSTRUCTION OF FERRY STREET, SOUTH FERRY STREET AND A PORTION OF ELM STREET	4	STBG	\$31,830,657	\$12,937,429	\$10,349,943	\$2,587,486		61		Everett	Construction; CMAQ+STBG+HSIP+TAP Total Cost = \$25,000,000; 2-year AC schedule (202) 2022); MPO Evaluation Score = 73; TAP
2021	607652	Boston Region	Everett	EVERETT- RECONSTRUCTION OF FERRY STREET, SOUTH FERRY STREET AND A PORTION OF ELM STREET	4	ΤΑΡ	\$31,830,657	\$724,412	\$579,530	\$144,882	73	61		Everett	Construction; CMAQ+STBG+HSIP+TAP Total Cost = \$25,000,000; 2-year AC schedule (2021 2022); MPO Evaluation Score = 73; TAP



							Total		MPO			
Year MassDOT Project ID	MPO	Municipality	MassDOT Project Description	District	Funding Source	Adjusted TFPC		Federal Funds	Non Federal Funds Score	PSAC Score	Earmark Details Proponent	Other Information
2021 607773	Pioneer Valley	Westfield	WESTFIELD- IMPROVEMENTS & RELATED WORK ON ROUTE 20, COURT STEET & WESTERN AVENUE, LLOYDS HILL ROAD TO HIGH STREET/MILL STREET INTERSECTION (PHASE II)	2	HSIP	\$8,606,351	\$1,115,769	\$1,004,192	\$111,577 52.5	56.5	Westfield	Construction / (YOE \$8,606,351) / 52.5 TEC / 75% STBG,HSIP,TAP
2021 607773	Pioneer Valley	Westfield	WESTFIELD- IMPROVEMENTS & RELATED WORK ON ROUTE 20, COURT STEET & WESTERN AVENUE, LLOYDS HILL ROAD TO HIGH STREET/MILL STREET INTERSECTION (PHASE II)	2	STBG	\$8,606,351	\$6,884,231	\$5,507,385	\$1,376,846 52.5	56.5	Westfield	Construction / (YOE \$8,606,351) / 52.5 TEC / 75% STBG,HSIP,TAP
2021 607773	Pioneer Valley	Westfield	WESTFIELD- IMPROVEMENTS & RELATED WORK ON ROUTE 20, COURT STEET & WESTERN AVENUE, LLOYDS HILL ROAD TO HIGH STREET/MILL STREET INTERSECTION (PHASE II)	2	TAP	\$8,606,351	\$606,351	\$485,081	\$121,270 52.5	56.5	Westfield	Construction / (YOE \$8,606,351) / 52.5 TEC / 75% STBG,HSIP,TAP
2021 607903	Central Mass	Grafton	GRAFTON- RECLAMATION ON ROUTE 122A (MAIN STREET), FROM PROVIDENCE ROAD TO SUTTON T.L.	3	STBG	\$10,241,603	\$10,241,603	\$8,193,282	\$2,048,321 16	43.5	Grafton	Construction, Total Project Cost = \$10,241,603 Design Status = 75%
2021 608084	Pioneer Valley	Amherst	AMHERST- IMPROVEMENTS & RELATED WORK ON ROUTES 9 & 116, FROM UNIVERSITY DRIVE TO SOUTH PLEASANT STREET (0.8 MILES)	2	STBG	\$5,769,804	\$5,210,914	\$4,168,731	\$1,042,183 53.5	62.5	MassDOT	Construction / (YOE \$5,769,804) / 53.5 TEC / 75% STBG, TAP
2021 608084	Pioneer Valley	Amherst	AMHERST- IMPROVEMENTS & RELATED WORK ON ROUTES 9 & 116, FROM UNIVERSITY DRIVE TO SOUTH PLEASANT STREET (0.8 MILES)	2	ТАР	\$5,769,804	\$558,890	\$447,112	\$111,778 53.5	62.5	MassDOT	Construction / (YOE \$5,769,804) / 53.5 TEC / 75% STBG, TAP
2021 608146	Boston Region	Marblehead	MARBLEHEAD- INTERSECTION IMPROVEMENTS AT PLEASANT STREET & VILLAGE, VINE AND CROSS STREETS	4	STBG	\$565,486	\$565,486	\$452,389	\$113,097 40	46.5	Marblehead	Construction; STBG Total Cost = \$565,486; MPO Evaluation Score = 40
2021 608228	Boston Region	Framingham	FRAMINGHAM- RECONSTRUCTION OF UNION AVENUE, FROM PROCTOR STREET TO MAIN STREET	3	HSIP	\$10,218,923	\$1,000,000	\$900,000	\$100,000 58	63.5	Framingham	Construction; STBG+HSIP+TAP Total Cost = \$10,218,923; MPO Evaluation Score = 58; TA Proponent = Framingham
2021 608228	Boston Region	Framingham	FRAMINGHAM- RECONSTRUCTION OF UNION AVENUE, FROM PROCTOR STREET TO MAIN STREET	3	STBG	\$10,218,923	\$8,212,532	\$6,570,026	\$1,642,506 58	63.5	Framingham	Construction; STBG+HSIP+TAP Total Cost = \$10,218,923; MPO Evaluation Score = 58; TA Proponent = Framingham
2021 608228	Boston Region	Framingham	FRAMINGHAM- RECONSTRUCTION OF UNION AVENUE, FROM PROCTOR STREET TO MAIN STREET	3	ТАР	\$10,218,923	\$1,006,391	\$805,113	\$201,278 58	63.5	Framingham	Construction; STBG+HSIP+TAP Total Cost = \$10,218,923; MPO Evaluation Score = 58; TAI Proponent = Framingham
2021 608548	Montachusett	Winchendon	WINCHENDON- IMPROVEMENTS & RELATED WORK ON CENTRAL STREET (ROUTE 202), FROM FRONT STREET TO MAPLE STREET (0.5 MILES)	2	STBG	\$4,508,785	\$4,508,785	\$3,607,028	\$901,757 29	36	Winchendon	Construction; STBG; FFY 2021
2021 608724	Franklin Region	Greenfield	GREENFIELD- RECONSTRUCTION OF WISDOM WAY, FROM 480 FEET EAST OF PETTY PLAIN ROAD TO MILL STREET (0.43 MILES)	2	STBG	\$3,292,100	\$3,292,100	\$2,633,680	\$658,420 7.8	35.5	Greenfield	Construction; total project cost of \$3,292,100. Funding source STBG; TEC score 7.8.
2021 608761	Merrimack Valley	Haverhill	HAVERHILL- INTERSECTION RECONSTRUCTION ON ROUTE 108 (NEWTON ROAD) AT ROUTE 110 (KENOZA AVENUE AND AMESBURY ROAD)	4	STBG	\$1,980,067	\$1,980,067	\$1,584,054	\$396,013 8.87		Haverhill	
2021 608888	Montachusett	Gardner	GARDNER- RECLAMATION AND RELATED WORK ON PEARSON BOULEVARD		STBG	\$1,264,648	\$1,264,648	\$1,011,718		31.5	Gardner	Construction; STBG; FFY 2021
2021 609251	Merrimack Valley	Lawrence	LAWRENCE- INTERSECTION IMPROVEMENTS AT SOUTH BROADWAY (ROUTE 28) AND MOUNT VERNON STREET	4	STBG	\$1,013,739	\$1,013,739	\$810,991	\$202,748 7.02		Lawrence	
apacity							\$27,073,917	\$21,659,134	\$5,414,783			
2021 604996	C C	Woburn	NEW BOSTON STREET OVER MBTA	4	STBG	\$18,280,891	\$18,280,891	\$14,624,713	\$3,656,178 55	54	Woburn	Construction; Total Cost = \$18,280,891; MPO Evaluation Score = 55
2021 605032	Pioneer Valley	Hadley	HADLEY- RECONSTRUCTION ON ROUTE 9, FROM MIDDLE STREET TO MAPLE/SOUTH MAPLE STREET	2	STBG	\$25,553,642	\$8,793,026	\$7,034,421	\$1,758,605 61	68	MassDOT	Construction / (YOE \$25,553,642) Project A/C over 2 years FFY 2021 \$8,793,026, FFY 2022 \$16,760,616 /61 TEC / 75% / STBG
tersection Improvement	nts						\$9,034,593	\$7,595,609	\$1,438,984			
2021 607305	C C	Reading	READING- INTERSECTION SIGNALIZATION @ ROUTE 28 & HOPKINS STREET	4	HSIP	\$1,683,095	\$750,419	\$675,377	\$75,042 38	63.5	Reading	Construction; HSIP+STBG Total Cost = \$1,683,495; MPO Evaluation Score = 38
2021 607305		Reading	READING- INTERSECTION SIGNALIZATION @ ROUTE 28 & HOPKINS STREET	4	STBG	\$1,683,095	\$932,676	\$746,141	\$186,535 38	63.5	Reading	Construction; HSIP+STBG Total Cost = \$1,683,495; MPO Evaluation Score = 38
2021 608443	Boston Region		LITTLETON- AYER- INTERSECTION IMPROVEMENTS ON ROUTE 2A AT WILLOW ROAD AND BRUCE STREET	3	HSIP	\$2,287,523	\$1,000,000	\$900,000	\$100,000 36	46.5	Littleton	Construction; HSIP+STBG Total Cost = \$2,287,523; MPO Evaluation Score = 36
2021 608443	Boston Region	Multiple	LITTLETON- AYER- INTERSECTION IMPROVEMENTS ON ROUTE 2A AT WILLOW ROAD AND BRUCE STREET	3	STBG	\$2,287,523	\$1,287,523	\$1,030,018	\$257,505 36	46.5	Littleton	Construction; HSIP+STBG Total Cost = \$2,287,523; MPO Evaluation Score = 36



								Total			MDO				STIP: 2021 - 2025 (I
Year	MassDOT Project ID	MPO	Municipality	MassDOT Project Description	District	Funding Source	Adjusted TFPC	Programmed Funds	Federal Funds	Non Federal		PSAC Score	Earmark Details	Proponent	Other Information
2021	608536	Southeastern Mass	New Bedford	NEW BEDFORD- INTERSECTION IMPROVEMENTS AND RELATED WORK AT ROCKDALE AVENUE AND ALLEN STREET	5	HSIP	\$1,928,923	\$1,928,923	\$1,736,031	\$192,892 61	43	3		New Bedford	a) Construction; b) Total Cost = \$1,928,923 HSIP; d) EC Score 61 of 100; i) Status 25%
2021	608782	Pioneer Valley	Springfield	SPRINGFIELD- INTERSECTION IMPROVEMENTS AT COTTAGE STREET, INDUSTRY AVENUE AND ROBBINS ROAD	2	CMAQ	\$3,135,052	\$2,858,325	\$2,286,660	\$571,665 53.	.5 53	3.5		Springfield	
2021	608782	Pioneer Valley	Springfield	SPRINGFIELD- INTERSECTION IMPROVEMENTS AT COTTAGE STREET, INDUSTRY AVENUE AND ROBBINS ROAD	2	STBG	\$3,135,052	\$276,727	\$221,382	\$55,345 53.	.5 53	3.5		Springfield	
Flex to FT	A			ROBBING ROAD				\$30,995,631	\$24,796,505	\$6,199,126					
	S10777	Merrimack Valley		MVRTA FLEX TO FTA TO REPLACE YR 2009 BUSES WITH NEW BUSES DELIVERY 2022 (7 of 9)		STBG	\$3,467,361	\$3,467,361	\$2,773,889	\$693,472				MVRTA	
2021	S10779	Central Mass	Westborough	Worcester Regional Transit Authority - Westborough Demand Response Rideshare Service Pilot	3	CMAQ	\$432,032	\$432,032	\$345,626	\$86,406				WRTA	Total Project Cost = \$432,032. An additional \$200,000 is also programmed in FFY 2020. Local match is provided by the WRTA.
2021	S10780	Boston Region	Multiple	GREEN LINE EXTENSION PROJECT- EXTENSION TO COLLEGE AVENUE WITH THE UNION SQUARE SPUR		CMAQ	\$27,096,238	\$27,096,238	\$21,676,990	\$5,419,248 N/A	A			Somerville, Medford	Construction; STBG+CMAQ+Section 5309 (Transit) Total MPO Contribution = \$190,000,000; Total funding in this TIP =
ransit Gr	ant Program			SFUR				\$822,000	\$657,600	\$164,400				1	130,000,000,10 total full uniting in this fire =
	S10784	Boston Region	Newton	NEWTON MICROTRANSIT SERVICE		CMAQ	\$300,000	\$300,000	\$240,000	\$60,000 53				Newton	Operations; CMAQ Total Cost = \$300,000; MP
	S10785	Boston Region		DAVIS SQUARE SIGNAL IMPROVEMENTS		CMAQ	\$220,000	\$220,000	\$176,000	\$44,000 24				Somerville	Construction; CMAQ Total Cost = \$220,000;
	S10786	Boston Region		CONCORD AVENUE TRANSIT SIGNAL PRIORITY		CMAQ	\$160,000	\$160,000	\$128,000	\$32,000 22				Cambridge	Construction; CMAQ Total Cost = \$160,000; MPO Evaluation Score = 22; Project funded
	S10787 S10788	Boston Region		SHARON CARPOOL MARKETING BRUCE FREEMAN RAIL TRAIL BIKE SHELTERS		CMAQ CMAQ	\$42,000	\$42,000 \$100,000	\$33,600	\$8,400 14				Sharon Concord	Operations; CMAQ Total Cost = \$42,000; MPC Construction; CMAQ Total Cost = \$100,000;
2021	510/00	Boston Region	Concora	BRUCE FREEMAN RAIL TRAIL BIRE SHELTERS		CIVIAQ	\$100,000	\$100,000	\$80,000	\$20,000 20				Concord	MPO Evaluation Score = 20 ; Project funded
Bridge Off	-system							\$1,320,000	\$1,056,000	\$264,000					
2021	607434	Central Mass	Westborough	WESTBOROUGH- SUPERSTRUCTURE REPLACEMENT (PEDESTRIAN BRIDGE), W-24-010, FISHER STREET OVER CSX	3	STBG	\$1,320,000	\$1,320,000	\$1,056,000	\$264,000 8				MassDot	Construction, Total Project Cost = \$1,320,000, Design Status = Approved
Bicvcle an	d Pedestrian			FISHER STREET OVER CSA				\$4,639,993	\$3,711,994	\$927,999				1	
	608142	Martha's Vineyard	Oak Bluffs	OAK BLUFFS- CONSTRUCTION OF A SHARED USE PATH ALONG BEACH ROAD, FROM THE LAGOON POND BRIDGE NORTHERLY TO THE EASTVILLE AVENUE/COUNTY ROAD INTERSECTION	5	CMAQ	\$3,131,698	\$754,330	\$603,464	\$150,866	29	9.5		Oak Bluffs	
2021	608298	Merrimack Valley	Groveland	GROVELAND- GROVELAND COMMUNITY TRAIL, FROM MAIN STREET TO KING STREET	4	STBG	\$1,984,861	\$1,984,861	\$1,587,889	\$396,972 4.8	37			Groveland	
2021	610663	Merrimack	Newburyport	NEWBURYPORT- RIVERFRONT CLIPPER CITY	4	STBG	\$1,900,802	\$1,900,802	\$1,520,642	\$380,160 7.0	00			Newburyport	
Bridae On	-system NHS	Valley		RAIL TRAIL CONSTRUCTION				\$1,493,800	\$1,195,040	\$298,760					
-	608657	Montachusett	Lunenburg	LUNENBURG- BRIDGE REHABILITATION, L-17-009,	3	NHPP	\$1,493,800	\$1,493,800	\$1,195,040	\$298,760 N/A	Ą			MassDOT	Construction; STBG; FFY 2021
				ROUTE 2A OVER PEARL HILL BROOK			÷ ,,								
	state Pavemer							\$5,991,202	\$4,792,962	\$1,198,240				. <u> </u>	
2021	608297	Northern Middlesex	Tewksbury	TEWKSBURY- RESURFACING AND SIDEWALK RECONSTRUCTION ON ROUTE 38 BEGINNING AT COLONIAL DRIVE NORTH TO THE INTERSECTION OF OLD BOSTON ROAD APPROXIMATELY 1.5 MILES.	4	NHPP	\$4,200,000	\$4,200,000	\$3,360,000	\$840,000 5.0	00			Tewksbury	N/A
2021	608891	Montachusett	Gardner	GARDNER- RESURFACING AND RUMBLE STRIP	3	STBG	\$1,791,202	\$1,791,202	\$1,432,962	\$358,240 12	36	6.5		Gardner	Construction; STBG; FFY 2021
Soadway	Improvements			INSTALLATION ON ROUTE 140				\$4,500,531	\$3,600,425	\$900,106					
	608603	Northern Middlesex	Dunstable	DUNSTABLE- IMPROVEMENTS ON MAIN STREET (ROUTE 113), FROM PLEASANT STREET TO 750 FT EAST OF WESTFORD STREET		CMAQ	\$4,500,531	\$1,021,080	\$816,864	\$204,216 6.6	60			Dunstable	
2021	608603	Northern Middlesex	Dunstable	DUNSTABLE- IMPROVEMENTS ON MAIN STREET (ROUTE 113), FROM PLEASANT STREET TO 750 FT EAST OF WESTFORD STREET		STBG	\$4,500,531	\$3,197,542	\$2,558,034	\$639,508 6.6	60			Dunstable	
2021	608603	Northern Middlesex	Dunstable	DUNSTABLE- IMPROVEMENTS ON MAIN STREET (ROUTE 113), FROM PLEASANT STREET TO 750 FT EAST OF WESTFORD STREET		TAP	\$4,500,531	\$281,909	\$225,527	\$56,382 6.6	50			Dunstable	
Safety Imr	orovements							\$15,289,350	\$12,231,480	\$3,057,870					
• •	608267	Southeastern	Raynham	RAYNHAM- RESURFACING AND RELATED WORK	5	CMAQ	\$18,094,226	\$3,593,313	\$2,874,650	\$718,663 64				MassDOT	a) Construction; b) Total Cost = \$18,094,226 -
	608267	Mass Southeastern	Raynham	ON ROUTE 138 RAYNHAM- RESURFACING AND RELATED WORK		STBG	\$18,094,226	\$11,696,037	\$9,356,830	\$2,339,207 64				MassDOT	STBG (\$11,696,037) / CMAQ (\$3,593,313) / a) Construction; b) Total Cost = \$18,094,226 -
		Mass		ON ROUTE 138											STBG (\$11,696,037) / CMAQ (\$3,593,313) /
	R / Farmark or		ant Funded Project	rts				\$110,917,872	\$88,734,298	\$22,183,574					



							Total			MDO				STIP: 2021 - 2025
Year MassDOT Project ID		Municipality	MassDOT Project Description	District	Funding Source	Adjusted TFPC	Total Programmed Funds	Federal Funds	Non Federal Funds	MPO Project Score	PSAC Score	Earmark Details	Proponent	Other Information
2021 605888	Southeastern Mass	Taunton	TAUNTON- INTERCHANGE IMPROVEMENTS AT ROUTES 24 & 140, INCLUDING REPLACING T-01- 045 AND T-01-046	5	HIP	\$126,517,047	\$42,304,805	\$33,843,844	\$8,460,961		61.5	MA113 & MA 205 (Total \$21,281,345)	MassDOT	Project AC'd over 2020-2022; TFPC: \$126,517,047; HIP (SW): \$24,328,985; HIP (BOS-Flex): \$17,975,820; HIP BR (2020):
2021 605888	Southeastern Mass	Taunton	TAUNTON- INTERCHANGE IMPROVEMENTS AT ROUTES 24 & 140, INCLUDING REPLACING T-01- 045 AND T-01-046	5	HIP-BR	\$126,517,047	\$14,994,841	\$11,995,873	\$2,998,968		61.5	MA113 & MA 205 (Total \$21,281,345)	MassDOT	Project AC'd over 2020-2022; TFPC: \$126,517,047; HIP (SW): \$24,328,985; HIP (BOS-Flex): \$17,975,820; HIP BR (2020):
2021 606476	Boston Region	Boston	BOSTON- ROADWAY, CEILING & WALL RECONSTRUCTION, NEW JET FANS, AND OTHER CONTROL SYSTEMS IN SUMNER TUNNEL	6	HIP	\$121,677,818	\$30,485,199	\$24,388,159	\$6,097,040	N/A			MassDOT	Construction; NHPP+HSIP+Other Federal Ai Total Cost = \$126,544,931; Total MPO Contribution = \$22,115,687; AC schedule over years (2021-2023). MPO funding now has 2-
2021 606501	Boston Region	Holbrook	HOLBROOK- RECONSTRUCTION OF UNION STREET (ROUTE 139), FROM LINFIELD STREET TO CENTRE STREET/WATER STREET	5	HPP	\$4,563,878	\$1,527,250	\$1,221,800	\$305,450	45	41		Holbrook	Construction; TAP+STBG+Earmark Total Co = \$4,563,878; MPO Evaluation Score = 45; T Proponent = Holbrook
2021 606552	Pioneer Valley	Northampton	NORTHAMPTON- BRIDGE REPLACEMENT, N-19- 059, I-91 OVER US ROUTE 5 AND B&MRR, BRIDGE REPLACEMENT, N-19-060, I-91 OVER HOCKANUM ROAD AND IMPROVEMENTS TO I- 91/INTERCHANGE 18	2	HIP-BR	\$60,423,296	\$21,605,777	\$17,284,622	\$4,321,155				MassDOT	AC'd over 2020-2024; TFPC: \$60,423,296; NHPP + HIP Bridge (2019)
ection 2A / State Prior	ritized Reliability P	rojects					\$312,725,724	\$253,081,384	\$59,644,340					
on-Interstate Paveme							\$64,047,337	\$51,237,870	\$12,809,467					
2021 607477	Boston Region		LYNNFIELD- PEABODY- RESURFACING & RELATED WORK ON ROUTE 1	4	NHPP	\$9,004,937	\$9,004,937	\$7,203,950	\$1,800,987				MassDOT	
2021 608467	Boston Region	Marlborough	MARLBOROUGH- RESURFACING AND RELATED WORK ON ROUTE 20 SEEKONK- RESURFACING AND RELATED WORK		NHPP	\$11,744,328	\$11,744,328 \$4,527,644	\$9,395,462 \$3,622,115	\$2,348,866 \$905,529				MassDOT MassDOT	
2021 608482	Mass Boston Region		ON ROUTE 44 CAMBRIDGE- SOMERVILLE- RESURFACING AND	4	NHPP	\$8,585,362	\$8,585,362	\$6,868,290	\$1,717,072				MassDOT	
2021 608485	Berkshire Region	Multiple	RELATED WORK ON ROUTE 28 PITTSFIELD- LANESBOROUGH- RESURFACING AND RELATED WORK ON ROUTE 8 (FROM MM	1	NHPP	\$4,658,134	\$3,721,977	\$2,977,582	\$744,395				MassDOT	
2021 608817	Boston Region	Multiple	44.43 TO MM 47.77) SALEM- LYNN- RESURFACING AND RELATED	4	NHPP	\$2,250,000	\$2,250,000	\$1,800,000	\$450,000				MassDOT	
2021 609102	Boston Region	Multiple	WORK ON ROUTE 107 GLOUCESTER- ESSEX- MANCHESTER-BY-THE- SEA- WENHAM- PAVEMENT PRESERVATION AND RELATED WORK ON ROUTE 128	4	NHPP	\$14,892,926	\$14,892,926	\$11,914,341	\$2,978,585				MassDOT	
2021 609105	Berkshire Region	Windsor	WINDSOR- PAVEMENT PRESERVATION AND RELATED WORK ON ROUTE 9	1	NHPP	\$9,320,163	\$9,320,163	\$7,456,130	\$1,864,033				MassDOT	
idge Off-system	Region		RELATED WORK ON ROUTE 9			1	\$32,659,726	\$26,127,781	\$6,531,945					
2021 608079	Boston Region	Sharon	SHARON- BRIDGE REPLACEMENT, S-09-003 (40N), MASKWONICUT STREET OVER AMTRAK/MBTA	5	STBG-BR-Off	\$6,736,333	\$6,736,333	\$5,389,066	\$1,347,267				MassDOT	
2021 608618	Southeastern Mass	Rehoboth	REHOBOTH- BRIDGE REPLACEMENT, R-04-004, REED STREET OVER PALMER RIVER	5	STBG-BR-Off	\$3,975,881	\$3,975,881	\$3,180,705	\$795,176				MassDOT	
2021 608619	Southeastern Mass	Fall River	FALL RIVER- BRIDGE REPLACEMENT, F-02-019, WEAVER STREET OVER MASSACHUSETTS COASTAL RAILROAD	5	STBG-BR-Off	\$6,962,373	\$6,962,373	\$5,569,898	\$1,392,475				MassDOT	
2021 608636	Berkshire Region	Lenox	LENOX- SUPERSTRUCTURE REPLACEMENT, L-07- 006, ROARING BROOK ROAD OVER ROARING BROOK	1	STBG-BR-Off	\$1,450,658	\$1,450,658	\$1,160,526	\$290,132				MassDOT	
2021 608637	Boston Region	Maynard	MAYNARD- BRIDGE REPLACMENT, M-10-006, CARRYING FLORIDA ROAD OVER THE ASSABET RIVER	3	STBG-BR-Off	\$2,661,282	\$2,661,282	\$2,129,026	\$532,256				MassDOT	
2021 608642	Berkshire Region	New Marlborough	NEW MARLBOROUGH- SUPERSTRUCURE REPLACEMENT OF N-08-001, NORFOLK ROAD, N- 08-017, LUMBERT ROAD, N-08-018, CANAAN SOUTHFIELD ROAD OVER UMPACHENE BROOK	1	STBG-BR-Off	\$7,631,387	\$7,631,387	\$6,105,110	\$1,526,277				MassDOT	
2021 608647	Berkshire Region	Savoy	SAVOY- BRIDGE SUPERSTRUCTURE REPLACEMENT, S-06-003, CENTER ROAD OVER CENTER BROOK	1	STBG-BR-Off	\$1,465,040	\$1,465,040	\$1,172,032	\$293,008				MassDOT	
2021 608854	Berkshire Region	Pittsfield	PITTSFIELD- BRIDGE REPLACEMENT, P-10-034, MILL STREET OVER W. BRANCH OF HOUSATONIC RIVER	1	STBG-BR-Off	\$1,776,772	\$1,776,772	\$1,421,418	\$355,354				MassDOT	
idge Systematic Mair	ntenance	1					\$6,969,897	\$5,575,918	\$1,393,979			1		· · · · · · · · · · · · · · · · · · ·
2021 608551	Statewide		DISTRICT 2- SYSTEMATIC BRIDGE MAINTENANCE AT VARIOUS LOCATIONS (2021)	2	NHPP	\$1,325,862	\$1,325,862	\$1,060,690	\$265,172					
2021 608590	Statewide		DISTRICT 3- CLEAN AND PAINT STRUCTURAL STEEL BRIDGES ON I-190 AND I-290	3	NHPP	\$1,105,173	\$1,105,173	\$884,138	\$221,035					
2021 608593	Statewide		DISTRICT 5- SYSTEMATIC BRIDGE PRESERVATION ALONG THE I-195 CORRIDOR	5	NHPP	\$1,708,662	\$1,708,662	\$1,366,930	\$341,732					



							Total			MPO				STIP: 2021 - 2025
Year MassDOT Project ID	МРО	Municipality	MassDOT Project Description	District	Funding Source	Adjusted TFPC		Federal Funds	Non Federal Funds	Project Score	PSAC Score	Earmark Details	Proponent	Other Information
2021 608610	Boston Region	Newton	NEWTON- STEEL SUPERSTRUCTURE CLEANING (FULL REMOVAL) AND PAINTING OF N-12-055	6	NHPP	\$2,308,000	\$2,308,000	\$1,846,400	\$461,600				MassDOT	
2021 609164	Berkshire Region	North Adams	NORTH ADAMS- SYSTEMATIC BRIDGE MAINTENANCE, N-14-017, ROUTE 2 OVER HOOSIC	1	NHPP	\$522,200	\$522,200	\$417,760	\$104,440				MassDOT	
idge On-system NHS			RIVER				\$157,523,689	\$126,018,951	\$31,504,738					
2021 604173	Boston Region	Boston	BOSTON- BRIDGE REPLACEMENT, B-16-016,	6	NHPP	\$176,318,433	\$30,389,654	\$24,311,723	\$6,077,931				Boston	Project ACd over 2017-2022.
			NORTH WASHINGTON STREET OVER THE BOSTON INNER HARBOR											
2021 604952	Boston Region	Multiple	LYNN- SAUGUS- BRIDGE REPLACEMENT, L-18- 016=S-05-008, ROUTE 107 OVER THE SAUGUS RIVER (AKA - BELDEN G. BLY BRIDGE)	4	NHPP	\$98,962,749	\$22,969,788	\$18,375,830	\$4,593,958				MassDOT	Project ACd over 2019-2023.
2021 605287	Boston Region	Chelsea	CHELSEA- ROUTE 1 VIADUCT REHABILITATION (SB/NB) ON C-09-007 & C-09-011	6	NHPP	\$210,617,533	\$29,992,990	\$23,994,392	\$5,998,598				MassDOT	Project ACd over 2018-2021.
2021 605306	Merrimack Valley	Haverhill	HAVERHILL- BRIDGE REPLACEMENT, H-12-039, I- 495 (NB & SB) OVER MERRIMACK RIVER	4	NHPP	\$108,833,832	\$15,305,880	\$12,244,704	\$3,061,176					Project ACd over 2018-2023.
2021 605888	Southeastern Mass	Taunton	TAUNTON- INTERCHANGE IMPROVEMENTS AT ROUTES 24 & 140, INCLUDING REPLACING T-01-	5	NHPP	\$126,517,047	\$21,605,777	\$17,284,622	\$4,321,155		61.5	MA113 & MA 205 (Total	MassDOT	Project AC'd over 2020-2022; TFPC: \$126,517,047; HIP (SW): \$24,328,985; HIP
2021 606528	Boston Region	Somerville	045 AND T-01-046 SOMERVILLE- BRIDGE REHABILITATION/RECONSTRUCTION, S-17-031, I- 93 NB AND SB FROM ROUTE 28 TO TEMPLE	4	NHPP	\$37,259,600	\$37,259,600	\$29,807,680	\$7,451,920			\$21,281,345)	MassDOT	(BOS-Flex): \$17,975,820; HIP BR (2020):
0001 000550			STREET	0		\$ 00.040.000	* 2	* 2					Marbot	A OLI
2021 606552	Pioneer Valley	Northampton	NORTHAMPTON- BRIDGE REPLACEMENT, N-19- 059, I-91 OVER US ROUTE 5 AND B&MRR, BRIDGE REPLACEMENT, N-19-060, I-91 OVER HOCKANUM ROAD AND IMPROVEMENTS TO I- 91/INTERCHANGE 18	2	NHPP	\$62,840,228	\$0	\$0	\$0				MassDOT	AC'd over 2020-2024; TFPC: \$60,423,296; NHPP + HIP Bridge (2019)
idge On-system Non-	NHS						\$5,695,162	\$4,556,130	\$1,139,032					
2021 608596		Essex	ESSEX- SUPERSTRUCTURE REPLACEMENT, E-11- 001 (2TV), ROUTE 133\MAIN STREET OVER ESSEX RIVER	4	NHPP	\$5,695,162	\$5,695,162	\$4,556,130	\$1,139,032				MassDOT	
terstate Pavement						1	\$25,997,533	\$23,397,780	\$2,599,753					
2021 608210	Statewide	Multiple	FOXBOROUGH- PLAINVILLE- WRENTHAM- FRANKLIN- INTERSTATE MAINTENANCE & RELATED WORK ON I-495 NORTHBOUND	5	NHPP-I	\$6,612,511	\$6,612,511	\$5,951,260	\$661,251					
2021 610723	Statewide	Multiple	BOLTON- BOXBOROUGH- HARVARD- LITTLETON- PAVEMENT PRESERVATION ON I-495	3	NHPP-I	\$15,065,011	\$15,065,011	\$13,558,510	\$1,506,501					
2021 610724	Boston Region	Multiple	DISTRICT 4 - INTERSTATE PAVEMENT PRESERVATION	4	NHPP-I	\$4,320,011	\$4,320,011	\$3,888,010	\$432,001				MassDOT	
fety Improvements							\$16,409,830	\$13,428,916	\$2,980,915					
2021 608267	Southeastern Mass	Raynham	RAYNHAM- RESURFACING AND RELATED WORK ON ROUTE 138	5	HSIP	\$18,094,226	\$512,390	\$461,151	\$51,239	64			MassDOT	a) Construction; b) Total Cost = \$18,094,22 STBG (\$11,696,037) / CMAQ (\$3,593,313) /
2021 608574	Statewide	Multiple	BURLINGTON TO TYNGSBOROUGH- GUIDE AND TRAFFIC SIGN REPLACEMENT ON A SECTION OF	4	NHPP	\$6,279,568	\$6,279,568	\$5,023,654	\$1,255,914					
2021 608620	Statewide	Multiple	US 3 ANDOVER- TEWKSBURY- HIGHWAY LIGHTING SYSTEM REHABILITATION AND REPAIR AT THE INTERCHANGE OF INTERSTATE ROUTES 93 AND 495	4	NHPP	\$7,119,747	\$7,119,747	\$5,695,798	\$1,423,949					
2021 609417	Statewide		DISTRICT 4- DISTRICT 5- DISTRICT 6- INSTALLATION OF HORIZONTAL CURVE WARNING SIGNS, PAVEMENT MARKINGS, DELINEATORS & SURFACE TREATMENTS		HSIP	\$998,125	\$998,125	\$898,313	\$99,813					
2021 609418	Statewide		DISTRICT 1- DISTRICT 2- DISTRICT 3- INSTALLATION OF HORIZONTAL CURVE WARNING SIGNS, PAVEMENT MARKINGS, DELINEATORS & SURFACE TREATMENTS		HSIP	\$1,500,000	\$1,500,000	\$1,350,000	\$150,000					
badway Improvements							\$3,422,550	\$2,738,040	\$684,510					
2021 608597	Southeastern Mass	Attleboro	ATTLEBORO- STORMWATER IMPROVEMENTS ALONG INTERSTATE 95	5	STBG	\$3,422,550	\$3,422,550	\$2,738,040	\$684,510				MassDOT	
ection 2B / State Priori		on Projects					\$50,839,018 \$24,791,334	\$42,361,740 \$20,333,067	\$8,477,278 \$4,458,267					
oadway Reconstructio 2021 606476	n Boston Region	Boston	BOSTON- ROADWAY, CEILING & WALL RECONSTRUCTION, NEW JET FANS, AND OTHER CONTROL SYSTEMS IN SUMNER TUNNEL	6	HSIP	\$121,677,818	\$24,791,334 \$5,000,000	\$20,333,067 \$4,500,000	\$4,458,267 \$500,000	N/A			MassDOT	Construction; NHPP+HSIP+Other Federal Aid Total Cost = \$126,544,931; Total MPO Contribution = \$22,115,687; AC schedule over years (2021-2023). MPO funding now has 2-



															, ,
Year	MassDOT Project ID	MPO	Municipality	MassDOT Project Description	District	Funding Source	Adjusted TFPC	Total Programmed Funds	Federal Funds	Non Federal Funds	MPO Project Score	PSAC Score	Earmark Details	Proponent	Other Information
2021	606476	Boston Region	Boston	BOSTON- ROADWAY, CEILING & WALL	6	NHPP	\$121,677,818	\$12,383,707	\$9,906,966	\$2,476,741				MassDOT	Construction; NHPP+HSIP+Other Federal Aid
				RECONSTRUCTION, NEW JET FANS, AND OTHER CONTROL SYSTEMS IN SUMNER TUNNEL											Total Cost = \$126,544,931; Total MPO Contribution = \$22,115,687; AC schedule over 3
2021	607901	Boston Region	Dedham	DEDHAM- PEDESTRIAN IMPROVEMENTS ALONG	6	CMAQ	\$2,706,712	\$2,706,712	\$2,165,370	\$541,342		49.5		Dedham	years (2021-2023). MPO funding now has 2-
				ELM STREET & RUSTCRAFT ROAD CORRIDORS			+-,,	· · · · · · · · · · · · · · · · · · ·	<i>,</i> ,	<i>•••••••••••••••••••••••••••••••••••••</i>					
2021	608829	Old Colony	Stoughton	STOUGHTON- IMPROVEMENTS AT WEST	5	TAP	\$3,171,443	\$3,171,443	\$2,537,154	\$634,289	44.17			Stoughton	
2021	608911	Boston Region	Belmont	ELEMENTARY SCHOOL (SRTS) BELMONT- IMPROVEMENTS AT WELLINGTON	4	ТАР	\$1,529,472	\$1,529,472	\$1,223,578	\$305,894				Belmont	
Intersectiv	on Improveme	inte		ELEMENTARY SCHOOL (SRTS)				\$16,874,266	\$14,689,939	\$2,184,327					
	607761	Boston Region	Swampscott	SWAMPSCOTT- INTERSECTION & SIGNAL	4	HSIP	\$1,337,074	\$1,337,074	\$1,203,367	\$133,707				MassDOT	
2021		Doctorr region	owampoood	IMPROVEMENTS AT SR 1A (PARADISE ROAD) AT SWAMPSCOTT MALL			¢1,001,011	¢1,007,071	¢1,200,001	\$100,101					
2021	608086	Old Colony	Avon	AVON- INTERSECTION IMPROVEMENTS AT HARRISON BOULEVARD AND POND STREET	5	CMAQ	\$4,969,007	\$4,969,007	\$3,975,206	\$993,801	45.56	55		MassDOT	
2021	608267	Southeastern	Raynham	RAYNHAM- RESURFACING AND RELATED WORK	5	HSIP	\$18,094,226	\$2,292,486	\$2,063,237	\$229,249	64			MassDOT	a) Construction; b) Total Cost = \$18,094,226 -
		Mass		ON ROUTE 138	•		* •• • •• •	* ••• • ••••••	A- 440 400	* ~~ - ~					STBG (\$11,696,037) / CMAQ (\$3,593,313) /
2021	608561	Montachusett	Leominster	LEOMINSTER- IMPROVEMENTS AT ROUTE 12 (NORTH MAIN STREET) AT HAMILTON STREET; ROUTE 12 (NORTH MAIN STREET) AT NELSON STREET	3	HSIP	\$8,275,699	\$8,275,699	\$7,448,129	\$827,570		53.5		MassDOT	
ADA Retr	ofits	1	1			1	1 1	\$1,613,420	\$1,290,736	\$322,684				1	
2021	608605	Statewide		DISTRICT 4- ADA RETROFITS AT VARIOUS LOCATIONS	4	STBG	\$840,000	\$840,000	\$672,000	\$168,000					
2021	608606	Statewide		DISTRICT 5- ADA RETROFITS AT VARIOUS	5	STBG	\$773,420	\$773,420	\$618,736	\$154,684					
Intelligent	t Transportatio	n Systems		LOCATIONS				\$7,559,998	\$6,047,998	\$1,512,000					
0	610791	Statewide			6	NHPP	\$3,119,999	\$3,119,999	\$2,495,999	\$624,000					
2021	610792	Statewide			3	NHPP	\$3,119,999	\$3,119,999	\$2,495,999	\$624,000					
2021	S10711	Statewide	Multiple	HIGHWAY OPERATIONS STATEWIDE- COMPUTER HARDWARE AND		NHPP	\$1,320,000	\$1,320,000	\$1,056,000	\$264,000					
				SOFTWARE TO SUPPORT HIGHWAY OPERATIONS											
		itized Expansion F	Projects					\$33,219,075	\$26,575,260	\$6,643,815		·			
•	nd Pedestrian							\$33,219,075	\$26,575,260	\$6,643,815					
2021	607588	Franklin Region	Northfield	NORTHFIELD- BIKE/PED BRIDGE CONSTRUCTION TO REPLACE N-22-002, SCHELL BRIDGE OVER THE CONNECTICUT RIVER	2	CMAQ	\$22,007,915	\$22,007,915	\$17,606,332	\$4,401,583		36		MassDOT	
2021	607888	Boston Region	Boston	BOSTON- MULTI-USE PATH CONSTRUCTION ON NEW FENWAY (PHASE I)	6	CMAQ	\$957,509	\$957,509	\$766,007	\$191,502		50		Boston	
2021	609411	Montachusett	Multiple	FITCHBURG- LEOMINSTER- TWIN CITIES RAIL TRAIL CONSTRUCTION (PHASE II)	3	CMAQ	\$10,253,651	\$10,253,651	\$8,202,921	\$2,050,730		43.5		Fitchburg and Leominster	
Section 3	/ Planning/Adj	justments/Pass-th	roughs					\$160,513,640	\$145,132,915	\$15,380,725			1	Loominotor	
Award Ac	ljustments, Ch	ange Orders, etc.						\$30,000,000	\$24,247,003	\$5,752,997					
2021	S10685	Statewide		Award Adjustments, change orders, etc. (FFY 2021)		STBG-BR-Off	\$30,000,000	\$1,587,878	\$1,270,302	\$317,576					
2021	S10685	Statewide		Award Adjustments, change orders, etc. (FFY 2021)		CMAQ	\$30,000,000	\$1,190,908	\$952,726	\$238,182					
2021	S10685	Statewide		Award Adjustments, change orders, etc. (FFY 2021)		HSIP	\$30,000,000	\$2,470,032	\$2,223,029	\$247,003					
2021	S10685	Statewide		Award Adjustments, change orders, etc. (FFY 2021)		NHPP	\$30,000,000	\$19,987,550	\$15,990,040	\$3,997,510					
2021	S10685	Statewide		Award Adjustments, change orders, etc. (FFY 2021)		STBG	\$30,000,000	\$4,366,663	\$3,493,330	\$873,333					
2021	S10685	Statewide		Award Adjustments, change orders, etc. (FFY 2021)		ТАР	\$30,000,000	\$396,969	\$317,575	\$79,394					
State Pla	nning & Resea	Irch						\$25,538,819	\$20,431,055	\$5,107,764					
	S10690	Statewide		State Planning and Research Work Program I (SPR I),		PL	\$18,540,311	\$18,540,311	\$14,832,249	\$3,708,062					
	S10691	Statewide		Planning (FFY 2022) State Planning and Research Work Program II (SPR		PL	\$6,998,508	\$6,998,508	\$5,598,806	\$1,399,702					
Metropoli	tan Planning			II), Research (FFY 2022)				\$12,511,095	\$10,008,876	\$2,502,219					
•	S10700	Statewide		Metropolitan Planning (FFY 2022 UPWPs) - PL		PL	\$11,087,375		\$8,869,900	\$2,502,219					
	S10700	Statewide		Metropolitan Planning (FFY 2022 UPWPs) - SPR		PL	\$1,423,720		\$1,138,976	\$284,744					
	lan Flex to Rai						÷., 120,120	\$2,807,340	\$2,245,872	\$561,468				I	
0	S10724	Statewide		Flex to Rail & Transit for Freight Plan Implementation (FFY 2021)		NFP	\$2,807,340	\$2,807,340	\$2,245,872	\$561,468					
													-		



														STIP: 2021 - 2025 (D)
Year MassDOT Project ID	MPO	Municipality	MassDOT Project Description	District	Funding Source	Adjusted TFPC	Total Programmed Funds	Federal Funds	Non Federal Funds	MPO Project Score	PSAC Score	Earmark Details	Proponent	Other Information
2021 S10726	Statewide	Re	ecreational Trails (FFY 2021)		REC	\$1,483,411	\$1,483,411	\$1,186,729	\$296,682					
Railroad Grade Crossin	ngs						\$2,222,222	\$1,777,778	\$444,444					
2021 S10731	Statewide	Ra	ailroad Grade Crossings (FFY 2021)		RRHE	\$2,222,222	\$1,111,111	\$888,889	\$222,222					
2021 S10731	Statewide	Ra	ailroad Grade Crossings (FFY 2021)		RRPD	\$2,222,222	\$1,111,111	\$888,889	\$222,222					
SRTS Education							\$1,600,753	\$1,280,602	\$320,151					
2021 S10736	Statewide	SI	RTS Education (FFY 2021)		TAP	\$1,600,753	\$1,600,753	\$1,280,602	\$320,151					
Transit Grant Program							\$1,975,000	\$1,580,000	\$395,000					
2021 S10741	Statewide	Tr	ansit Grant Program (FFY 2021)		CMAQ	\$1,975,000	\$1,975,000	\$1,580,000	\$395,000					
ABP GANS Repaymen	t						\$82,375,000	\$82,375,000	\$0					
2021 S10772	Statewide	A	BP GANS FFY 2021		NHPP-G	\$82,375,000	\$82,375,000	\$82,375,000	\$0					



															STIP: 2021 - 2025 (D)
Year	MassDOT Project ID	MPO	Municipality	MassDOT Project Description	District	Funding Source	Adjusted TFPC	Funds	Federal Funds	Non Federal Funds	MPO Project Score	PSAC Score	Earmark Details	Proponent	Other Information
	scal Year 202							\$845,548,062	\$702,213,920						
	Reconstructio	Prioritized Projects	; 					\$232,316,744 \$152,067,413	\$186,724,131 \$121,948,035	\$45,592,613 \$30,119,378					
-	600380	Old Colony	Pembroke	PEMBROKE- REHABILITATION OF ROUTE 36 (CENTER STREET) FROM ROUTE 27 TO ROUTE 14	5	CMAQ	\$10,088,920	\$1,139,886	\$911,909	\$227,977		41.75	Per	nbroke	a) Construction; b) Total Project Cost = \$10,088,920 w/ \$8,604,226 of STBG funding, \$1,139,886 of CMAQ funding, \$344,808 of TAP
2022	600380	Old Colony	Pembroke	PEMBROKE- REHABILITATION OF ROUTE 36 (CENTER STREET) FROM ROUTE 27 TO ROUTE 14	5	STBG	\$10,088,920	\$8,604,226	\$6,883,381	\$1,720,845	34.11	41.75	Per	nbroke	a) Construction; b) Total Project Cost = \$10,088,920 w/ \$8,604,226 of STBG funding, \$1,139,886 of CMAQ funding, \$344,808 of TAP
2022	600380	Old Colony	Pembroke	PEMBROKE- REHABILITATION OF ROUTE 36 (CENTER STREET) FROM ROUTE 27 TO ROUTE 14	-	TAP	\$10,088,920	\$344,808	\$275,846	\$68,962	34.11	41.75	Per	mbroke	a) Construction; b) Total Project Cost = \$10,088,920 w/ \$8,604,226 of STBG funding, \$1,139,886 of CMAQ funding, \$344,808 of TAP
2022	602077	Boston Region	Lynn	LYNN- RECONSTRUCTION ON ROUTE 129 (LYNNFIELD STREET), FROM GREAT WOODS ROAD TO WYOMA SQUARE	4	CMAQ	\$6,484,734	\$1,000,000	\$800,000	\$200,000	38	45	Lyn	in	Construction; CMAQ+STBG Total Cost = \$6,484,734; MPO Evaluation Score = 38
2022	602077	Boston Region	Lynn	LYNN- RECONSTRUCTION ON ROUTE 129 (LYNNFIELD STREET), FROM GREAT WOODS ROAD TO WYOMA SQUARE	4	STBG	\$6,484,734	\$5,484,734	\$4,387,787	\$1,096,947	38	45	Lyn	in	Construction; CMAQ+STBG Total Cost = \$6,484,734; MPO Evaluation Score = 38
	602659	Central Mass	Multiple	CHARLTON- OXFORD- RECONSTRUCTION ON ROUTE 20, FROM RICHARDSON'S CORNER EASTERLY TO ROUTE 12, INCLUDES REHAB OF C- 06-023 & REPLACEMENT OF O-06-002	3	STBG	\$74,197,812	\$3,120,000	\$2,496,000	\$624,000		50.3		ssDOT	Construction, Total Project Cost = \$74,197,812, Project is AC'd between 2022 and 2024, Design Status = 25%, 4% YOE
2022	605178	Northern Middlesex	Billerica	BILLERICA- REHABILITATION ON BOSTON ROAD (ROUTE 3A) FROM BILLERICA TOWN CENTER TO FLOYD STREET	4	STBG	\$11,347,258	\$1,428,210	\$1,142,568	\$285,642	6.40		Bille	erica	
2022	605377	Central Mass	Millbury	MILLBURY- RECONSTRUCTION ON MCCRACKEN ROAD & GREENWOOD STREET, INCLUDES REHAB OF M-22-058, MCCRACKEN ROAD OVER ACCESS ROAD	3	STBG	\$11,672,575	\$11,672,575	\$9,338,060	\$2,334,515	16	51	Mill	bury	Construction, Total Project Cost = \$11,672,575, Design Status = 75%, YOE = 4%
2022	606024	Southeastern Mass	Taunton	TAUNTON- RECONSTRUCTION OF ROUTE 44 (DEAN STREET), FROM ARLINGTON STREET TO ROUTE 104 (SOUTH MAIN STREET)	5	STBG	\$8,275,672	\$8,275,672	\$6,620,538	\$1,655,134	90	40	Ma	ssDOT	a) Construction; b) Total Cost = \$8,275,672 STBG; d) EC Score 90 of 100; i) Status 25%; Anticipating CMAQ Eligibility
2022	606226	Boston Region	Boston	BOSTON- RECONSTRUCTION OF RUTHERFORD AVENUE, FROM CITY SQUARE TO SULLIVAN SQUARE	6	NHPP	\$146,377,974	\$1,477,542	\$1,182,034	\$295,508	59	51	Bos	ston	Construction; NHPP+STBG+TAP Total Cost = \$146,377,974; AC schedule over 5 years (2022- 2026); Total funding in this TIP = \$111,685,278
2022	606226	Boston Region	Boston	BOSTON- RECONSTRUCTION OF RUTHERFORD AVENUE, FROM CITY SQUARE TO SULLIVAN SQUARE	6	STBG	\$146,377,974	\$7,609,193	\$6,087,354	\$1,521,839	59	51	Bos	ston	Construction; NHPP+STBG+TAP Total Cost = \$146,377,974; AC schedule over 5 years (2022- 2026); Total funding in this TIP = \$111,685,278
2022	606226	Boston Region	Boston	BOSTON- RECONSTRUCTION OF RUTHERFORD AVENUE, FROM CITY SQUARE TO SULLIVAN SQUARE	6	TAP	\$146,377,974	\$1,282,990	\$1,026,392	\$256,598	59	51	Bos	ston	Construction; NHPP+STBG+TAP Total Cost = \$146,377,974; AC schedule over 5 years (2022- 2026); Total funding in this TIP = \$111,685,278
2022	606463	Franklin Region	Buckland	BUCKLAND- RECONSTRUCTION & MINOR WIDENING ON CONWAY STREET, SUMMER STREET, SOUTH STREET & CONWAY ROAD	1	STBG	\$7,868,506	\$4,980,693	\$3,984,554	\$996,139	9.1	34.5	Buc	ckland	Construction. Total project cost \$7,868,506. A/C over 2 years. TEC score 9.1.
2022	606476	Boston Region	Boston	BOSTON- ROADWAY, CEILING & WALL RECONSTRUCTION, NEW JET FANS, AND OTHER CONTROL SYSTEMS IN SUMNER TUNNEL	6	STBG	\$121,677,818	\$6,313,775	\$5,051,020	\$1,262,755	N/A		Ma	ssDOT	Construction; NHPP+HSIP+Other Federal Aid Total Cost = \$126,544,931; Total MPO Contribution = \$22,115,687; AC schedule over 3
2022	607319	Cape Cod	Mashpee	MASHPEE- CORRIDOR IMPROVEMENTS & RELATED WORK ON NATHAN ELLIS HIGHWAY (ROUTE 151), FROM MASHPEE ROTARY TO FALMOUTH T.L.	5	CMAQ	\$15,934,387	\$0	\$0	\$0	81	54	Ma	shpee	years (2021-2023). MPO funding now has 2- AC over 2021-2023; Municipality is TAP proponent; RSA conducted; CMAQ analysis approved October 2019
2022	607319	Cape Cod	Mashpee	MASHPEE- CORRIDOR IMPROVEMENTS & RELATED WORK ON NATHAN ELLIS HIGHWAY (ROUTE 151), FROM MASHPEE ROTARY TO FALMOUTH T.L.	5	HSIP	\$15,934,387	\$458,514	\$412,663	\$45,851	81	54	Ma	shpee	AC over 2021-2023; Municipality is TAP proponent; RSA conducted; CMAQ analysis approved October 2019
2022	607319	Cape Cod	Mashpee	MASHPEE- CORRIDOR IMPROVEMENTS & RELATED WORK ON NATHAN ELLIS HIGHWAY (ROUTE 151), FROM MASHPEE ROTARY TO FALMOUTH T.L.	5	STBG	\$15,934,387	\$4,704,098	\$3,763,278	\$940,820	81	54	Ma	shpee	AC over 2021-2023; Municipality is TAP proponent; RSA conducted; CMAQ analysis approved October 2019
2022	607319	Cape Cod	Mashpee	MASHPEE- CORRIDOR IMPROVEMENTS & RELATED WORK ON NATHAN ELLIS HIGHWAY (ROUTE 151), FROM MASHPEE ROTARY TO FALMOUTH T.L.	5	TAP	\$15,934,387	\$205,809	\$164,647	\$41,162	81	54	Ma	shpee	AC over 2021-2023; Municipality is TAP proponent; RSA conducted; CMAQ analysis approved October 2019
	607652	Boston Region	Everett	EVERETT- RECONSTRUCTION OF FERRY STREET, SOUTH FERRY STREET AND A PORTION OF ELM STREET	4	STBG	\$31,830,657	\$8,403,593	\$6,722,874	\$1,680,719		61	Eve	erett	Construction; CMAQ+STBG+HSIP+TAP Total Cost = \$25,000,000; 2-year AC schedule (2021 2022); MPO Evaluation Score = 73; TAP
2022	607777	Boston Region		WATERTOWN- REHABILITATION OF MOUNT AUBURN STREET (ROUTE 16)	6	CMAQ	\$28,340,090	\$1,000,000	\$800,000	\$200,000	75	52	Wa	tertown	Construction; HSIP+CMAQ+STBG Total Cost = \$28,340,090; 2-year AC schedule (2021-2022);
2022	607777	Boston Region		WATERTOWN- REHABILITATION OF MOUNT AUBURN STREET (ROUTE 16)	6	HSIP	\$28,340,090	\$2,000,000	\$1,800,000		75	52	Wa	tertown	Construction; HSIP+CMAQ+STBG Total Cost = \$28,340,090; 2-year AC schedule (2021-2022);
2022	607777	Boston Region	Watertown	WATERTOWN- REHABILITATION OF MOUNT AUBURN STREET (ROUTE 16)	6	STBG	\$28,340,090	\$7,548,548	\$6,038,838	\$1,509,710	75	52	Wa	tertown	Construction; HSIP+CMAQ+STBG Total Cost = \$28,340,090; 2-year AC schedule (2021-2022);



															STIP: 2021 - 2025 (D
Year	MassDOT Project ID	MPO	Municipality	MassDOT Project Description	District	Funding Source	Adjusted TFPC	Total Programmed Funds	Federal Funds	Non Federal Funds	MPO Project Score	PSAC Score	Earmark Details	Proponent	Other Information
2022	608078	Boston Region		CHELSEA- RECONSTRUCTION ON BROADWAY (ROUTE 107), FROM CITY HALL AVENUE TO THE REVERE C.L.	6	CMAQ	\$10,278,940	\$1,000,000	\$800,000	\$200,000	61	56.5		Chelsea	Construction; CMAQ+STBG Total Cost = \$10,278,940; MPO Evaluation Score = 61
2022	608078	Boston Region	Chelsea	CHELSEA- RECONSTRUCTION ON BROADWAY (ROUTE 107), FROM CITY HALL AVENUE TO THE REVERE C.L.	6	STBG	\$10,278,940	\$9,278,940	\$7,423,152	\$1,855,788	61	56.5		Chelsea	Construction; CMAQ+STBG Total Cost = \$10,278,940; MPO Evaluation Score = 61
2022	608229	Boston Region		ACTON- INTERSECTION & SIGNAL IMPROVEMENTS AT KELLEY'S CORNER, ROUTE 111 (MASSACHUSETTS AVENUE) AND ROUTE 27 (MAIN STREET)	3	CMAQ	\$14,687,418	\$3,000,000	\$2,400,000	\$600,000	45	53		Acton	Construction; CMAQ+TAP+STBG Total Cost = \$14,687,418; MPO Evaluation Score = 45; TAP Proponent = Acton
2022	608229	Boston Region	Acton	ACTON- INTERSECTION & SIGNAL IMPROVEMENTS AT KELLEY'S CORNER, ROUTE 111 (MASSACHUSETTS AVENUE) AND ROUTE 27 (MAIN STREET)	3	STBG	\$14,687,418	\$11,487,418	\$9,189,934	\$2,297,484	45	53		Acton	Construction; CMAQ+TAP+STBG Total Cost = \$14,687,418; MPO Evaluation Score = 45; TAP Proponent = Acton
2022	608229	Boston Region		ACTON- INTERSECTION & SIGNAL IMPROVEMENTS AT KELLEY'S CORNER, ROUTE 111 (MASSACHUSETTS AVENUE) AND ROUTE 27 (MAIN STREET)	3	TAP	\$14,687,418	\$200,000	\$160,000	\$40,000	45	53		Acton	Construction; CMAQ+TAP+STBG Total Cost = \$14,687,418; MPO Evaluation Score = 45; TAP Proponent = Acton
2022	608350	Northern	Dracut	DRACUT- IMPROVEMENTS ON NASHUA ROAD	4	STBG	\$5,418,812	\$5,136,902	\$4,109,522	\$1,027,380	7.42			Dracut	N/A
2022	608350	Northern	Dracut	DRACUT- IMPROVEMENTS ON NASHUA ROAD	4	TAP	\$5,418,812	\$281,909	\$225,527	\$56,382	7.42			Dracut	N/A
2022	608374	Pioneer Valley	West Springfield		2	STBG	\$24,924,840	\$1,751,036	\$1,400,829	\$350,207		69		Municipality	Construction / (YOE \$24,924,840) 3 years of A funding FFY 2022 \$1,751,036 FFY2023 \$19,500,238 FFY2024 \$3,673,566 / 70 TEC / 25% / STBG 75% due May
2022	608432	Central Mass		RUTLAND- RECONSTRUCTION OF ROUTE 56 (POMMOGUSSETT ROAD)	3	STBG	\$6,483,870	\$6,483,870	\$5,187,096			38.5		Rutland	Construction, Total Project Cost = \$6,483,870, Design Status = 25%, YOE = 4%
2022	608577	Pioneer Valley	Easthampton	EASTHAMPTON- IMPROVEMENTS AND RELATED WORK ON UNION STREET (ROUTE 141) FROM PAYSON AVENUE TO HIGH STREET (0.36 MILES)	2	STBG	\$3,380,112	\$3,380,112	\$2,704,090	\$676,022	60	61.5		Easthampton	Construction / (YOE \$3,380,111) / 60 TEC / 25% STBG
2022	608666	Cape Cod	Orleans	ORLEANS- INTERSECTION IMPROVEMENTS AT ROUTE 28 (SOUTH ORLEANS ROAD), ROUTE 39 (HARWICH ROAD) AND QUANSET ROAD	5	STBG	\$4,821,582	\$4,821,582	\$3,857,266	\$964,316	64	37		Orleans	CMAQ analysis completed October 2019;
2022	608767	Berkshire Region	Egremont	EGREMONT- RECONSTRUCTION AND RELATED WORK ON ROUTE 23/41, FROM CREAMERY ROAD TO NORTH UNDERMOUNTAIN ROAD	1	CMAQ	\$3,006,744	\$858,128	\$686,502	\$171,626	6 of 8	31.5		MassDOT	STBG + CMAQ; Total project cost = \$3,006,74 YOE = 4%
2022	608767	Berkshire Region	Egremont	EGREMONT- RECONSTRUCTION AND RELATED WORK ON ROUTE 23/41, FROM CREAMERY ROAD TO NORTH UNDERMOUNTAIN ROAD	1	STBG	\$3,006,744	\$2,148,616	\$1,718,893	\$429,723	6 of 8	31.5		MassDOT	STBG + CMAQ; Total project cost = \$3,006,74 YOE = 4%
2022	608768	Berkshire Region		PITTSFIELD- RESURFACING AND RELATED WORK ON MERRILL ROAD, INCLUDING CONSTRUCTION OF SHARED-USE PATH	1	HSIP	\$4,550,000	\$482,528	\$434,275	\$48,253	6 of 8	35.5		MassDOT	STBG + HSIP; Total Project Score = \$4,550,000; YOE = 4%
2022	608768	Berkshire Region	Pittsfield	PITTSFIELD- RESURFACING AND RELATED WORK ON MERRILL ROAD, INCLUDING CONSTRUCTION OF SHARED-USE PATH	1	STBG	\$4,550,000	\$4,067,472	\$3,253,978	\$813,494	6 of 8	35.5		MassDOT	STBG + HSIP; Total Project Score = \$4,550,000; YOE = 4%
2022	608793	Montachusett	Hubbardston	HUBBARDSTON- HIGHWAY RECONSTRUCTION OF ROUTE 68 (MAIN STREET), FROM 1,000 FT NORTH OF WILLIAMSVILLE ROAD TO ELM STREET	3	STBG	\$4,501,440	\$4,501,440	\$3,601,152	\$900,288	25	39		Hubbardston	Construction; STBG; FFY 2022
2022	608887	Boston Region	Bellingham	BELLINGHAM- REHABILITATION AND RELATED WORK ON ROUTE 126, FROM DOUGLAS DRIVE TO ROUTE 140	3	CMAQ	\$6,132,594	\$2,000,000	\$1,600,000	\$400,000	45	50.5		Bellingham	Construction; CMAQ+STBG+TAP Total Cost = \$6,132,594; MPO Evaluation Score = 45; TAP Proponent = Bellingham
2022	608887	Boston Region		BELLINGHAM- REHABILITATION AND RELATED WORK ON ROUTE 126, FROM DOUGLAS DRIVE TO ROUTE 140	3	STBG	\$6,132,594	\$3,251,766	\$2,601,413	\$650,353	45	50.5		Bellingham	Construction; CMAQ+STBG+TAP Total Cost = \$6,132,594; MPO Evaluation Score = 45; TAP Proponent = Bellingham
	608887	Boston Region		BELLINGHAM- REHABILITATION AND RELATED WORK ON ROUTE 126, FROM DOUGLAS DRIVE TO ROUTE 140	3	ТАР	\$6,132,594	\$880,828	\$704,662		45	50.5		Bellingham	Construction; CMAQ+STBG+TAP Total Cost = \$6,132,594; MPO Evaluation Score = 45; TAP Proponent = Bellingham
	on Improveme						.	\$44,228,194	\$35,959,186						
2022	605857	Boston Region		NORWOOD- INTERSECTION IMPROVEMENTS @ ROUTE 1 & UNIVERSITY AVENUE/EVERETT STREET	5	CMAQ	\$9,789,988	\$3,000,000	\$2,400,000	\$600,000	55	59		Norwood	Construction; HSIP+CMAQ+STBG+NHPP Tot Cost = \$9,789,988; MPO Evaluation Score = 5
2022	605857	Boston Region	Norwood	NORWOOD- INTERSECTION IMPROVEMENTS @ ROUTE 1 & UNIVERSITY AVENUE/EVERETT STREET	5	HSIP	\$9,789,988	\$631,724	\$568,552	\$63,172	55	59		Norwood	Construction; HSIP+CMAQ+STBG+NHPP Tota Cost = \$9,789,988; MPO Evaluation Score = 5
2022	605857	Boston Region		NORWOOD- INTERSECTION IMPROVEMENTS @ ROUTE 1 & UNIVERSITY AVENUE/EVERETT STREET	5	NHPP	\$9,789,988	\$2,873,029	\$2,298,423	\$574,606	55	59		Norwood	Construction; HSIP+CMAQ+STBG+NHPP Tot Cost = \$9,789,988; MPO Evaluation Score = 5
2022	605857	Boston Region		NORWOOD- INTERSECTION IMPROVEMENTS @ ROUTE 1 & UNIVERSITY AVENUE/EVERETT STREET	5	STBG	\$9,789,988	\$3,285,235	\$2,628,188	\$657,047	55	59		Norwood	Construction; HSIP+CMAQ+STBG+NHPP Tota Cost = \$9,789,988; MPO Evaluation Score = 55



							Total					STIP: 2021 - 2025 (E
Year MassDOT Project ID	МРО	Municipality	MassDOT Project Description	District	Funding Source	Adjusted TFPC	Total Programmed Funds	Federal Funds	Non Federal Funds Scor	ct Score	Earmark Details Propo	nent Other Information
2022 606130	Boston Region	Norwood	NORWOOD- INTERSECTION IMPROVEMENTS @ ROUTE 1A & UPLAND ROAD/WASHINGTON STREET & PROSPECT STREET/FULTON STREET	5	CMAQ	\$8,270,371	\$1,000,000	\$800,000	\$200,000 53	47	Norwood	Construction; CMAQ+STBG Total Cost = \$8,270,371; MPO Evaluation Score = 53
2022 606130	Boston Region	Norwood	NORWOOD- INTERSECTION IMPROVEMENTS @ ROUTE 1A & UPLAND ROAD/WASHINGTON STREET & PROSPECT STREET/FULTON STREET	5	STBG	\$8,270,371	\$7,270,371	\$5,816,297	\$1,454,074 53	47	Norwood	Construction; CMAQ+STBG Total Cost = \$8,270,371; MPO Evaluation Score = 53
2022 606450	Pioneer Valley	Holyoke	HOLYOKE- TRAFFIC SIGNAL UPGRADES AT 15 INTERSECTIONS ALONG HIGH & MAPLE STREETS	2	STBG	\$10,373,981	\$4,948,087	\$3,958,470	\$989,617 66	60.5	Holyoke	Construction / (YOE \$10,373,938 (\$5,425,894 i statewide funding) = \$4,948,087) / 63 TEC / 25 STBG
2022 607339	Southeastern Mass	Attleboro	ATTLEBORO– INTERSECTION IMPROVEMENTS AT ROUTE 1 (WASHINGTON STREET)/ROUTE 1A (NEWPORT AVENUE) AND ROUTE 123 (HIGHLAND AVENUE)	5	CMAQ	\$6,956,144	\$4,767,728	\$3,814,182	\$953,546 64	60.5	MassDO	
2022 607339	Southeastern Mass	Attleboro	ATTLEBORO– INTERSECTION IMPROVEMENTS AT ROUTE 1 (WASHINGTON STREET)/ROUTE 1A (NEWPORT AVENUE) AND ROUTE 123 (HIGHLAND AVENUE)	5	STBG	\$6,956,144	\$2,188,416	\$1,750,733	\$437,683 64	60.5	MassDO	
2022 608230	Southeastern Mass	Rehoboth	REHOBOTH- INTERSECTION IMPROVEMENTS & RELATED WORK AT WINTHROP STREET (ROUTE 44) AND ANAWAN STREET (ROUTE 118)	5	CMAQ	\$1,943,534	\$1,943,534	\$1,554,827	\$388,707 48	45.5	MassDO	
2022 608414	Franklin Region	Greenfield	GREENFIELD- INTERSECTION IMPROVEMENTS AT TWO LOCATIONS, ROUTE 2 AND COLRAIN ROAD & ROUTE 2 AND BIG Y ENTRANCE	2	HSIP	\$2,248,369	\$0	\$0	\$0 9.2	56.5	MassDO	T Construction; total project cost of \$2,081,823 inflated 4% per year. Funding source HSIP & STBG. TEC score 9.2.
2022 608414	Franklin Region	Greenfield	GREENFIELD- INTERSECTION IMPROVEMENTS AT TWO LOCATIONS, ROUTE 2 AND COLRAIN ROAD & ROUTE 2 AND BIG Y ENTRANCE	2	STBG	\$2,248,369	\$0	\$0	\$0 9.2	56.5	MassDO	T Construction; total project cost of \$2,081,823 inflated 4% per year. Funding source HSIP & STBG. TEC score 9.2.
2022 608563	Southeastern Mass	Swansea	SWANSEA- IMPROVEMENTS ON ROUTE 6 (GRAND ARMY OF THE REPUBLIC HIGHWAY) AT GARDNERS NECK ROAD	5	HSIP	\$2,974,644	\$2,974,644	\$2,677,180	\$297,464 48		MassDO	a) Construction; b) Total Cost = \$2,974,644 HSIP; d) EC Score 48 of 100; i) Status Pre 259
2022 608779	Montachusett	Lancaster	LANCASTER- INTERSECTION IMPROVEMENTS ON ROUTE 117/ROUTE 70 AT LUNENBURG ROAD AND ROUTE 117/ROUTE 70 AT MAIN STREET	3	CMAQ	\$5,399,860	\$2,159,944	\$1,727,955	\$431,989 31	54	Lancaste	r Construction; STBG, CMAQ, HSIP; FFY 2022
2022 608779	Montachusett	Lancaster	LANCASTER- INTERSECTION IMPROVEMENTS ON ROUTE 117/ROUTE 70 AT LUNENBURG ROAD AND ROUTE 117/ROUTE 70 AT MAIN STREET		HSIP	\$5,399,860	\$2,159,944	\$1,943,950	\$215,994 31	54	Lancaste	r Construction; STBG, CMAQ, HSIP; FFY 2022
2022 608779	Montachusett	Lancaster	LANCASTER- INTERSECTION IMPROVEMENTS ON ROUTE 117/ROUTE 70 AT LUNENBURG ROAD AND ROUTE 117/ROUTE 70 AT MAIN STREET		STBG	\$5,399,860	\$1,079,972	\$863,978	\$215,994 31	54	Lancaste	r Construction; STBG, CMAQ, HSIP; FFY 2022
2022 609201	Southeastern Mass	New Bedford	NEW BEDFORD- INTERSECTION IMPROVEMENTS ON ACUSHNET AVENUE AT PECKHAM ROAD/SASSAQUIN AVENUE	5	STBG	\$1,367,407	\$1,367,406	\$1,093,925	\$273,481 39	39	New Bed	ford a) Construction; b) Total Cost = \$1,367,406 STBG; d) EC Score 39 of 100; i) Status Pre 25%
2022 609509	Merrimack Valley	Lawrence	LAWRENCE- INTERSECTION IMPROVEMENTS AT MERRIMACK STREET AND SOUTH BROADWAY (ROUTE 28)	4	STBG	\$1,610,960	\$1,610,960	\$1,288,768	\$322,192 10.7		Lawrence	
2022 610658	Merrimack Valley	Methuen	METHUEN- INTERSECTION IMPROVEMENTS AT RIVERSIDE DRIVE AND BURNHAM ROAD	4	STBG	\$967,200	\$967,200	\$773,760	\$193,440 6.52		MassDO	г
cycle and Pedestrian							\$15,366,049	\$12,292,839	\$3,073,210			
2022 608142	Martha's Vineyard	Oak Bluffs	OAK BLUFFS- CONSTRUCTION OF A SHARED USE PATH ALONG BEACH ROAD, FROM THE LAGOON POND BRIDGE NORTHERLY TO THE EASTVILLE AVENUE/COUNTY ROAD INTERSECTION	5	CMAQ	\$3,131,698	\$769,690	\$615,752	\$153,938	29.5	Oak Bluf	S
2022 608164	Boston Region	Sudbury	SUDBURY- BIKE PATH CONSTRUCTION (BRUCE FREEMAN RAIL TRAIL)		CMAQ	\$13,402,143	\$8,834,137	\$7,067,310	\$1,766,827 40	24.5	Sudbury	Construction; CMAQ+TAP Total Cost = \$13,402,143; MPO Evaluation Score = 40; TAP
2022 608164		Sudbury	SUDBURY- BIKE PATH CONSTRUCTION (BRUCE FREEMAN RAIL TRAIL)		STBG	\$13,402,143	\$4,068,006	\$3,254,405		24.5	Sudbury	Construction; CMAQ+TAP Total Cost = \$13,402,143; MPO Evaluation Score = 40; TAP
2022 608164	Boston Region	Sudbury	SUDBURY- BIKE PATH CONSTRUCTION (BRUCE FREEMAN RAIL TRAIL)	კ	TAP	\$13,402,143	\$500,000	\$400,000	\$100,000 40	24.5	Sudbury	Construction; CMAQ+TAP Total Cost = \$13,402,143; MPO Evaluation Score = 40; TAP
2022 609067	Cape Cod	Barnstable	BARNSTABLE- CONSTRUCTION OF A SHARED USE PATH ALONG BEARSES WAY, FROM ROUTE 28 TO PITCHERS WAY	5	CMAQ	\$1,194,216	\$1,146,285	\$917,028	\$229,257 77	31	Barnstab	
2022 609067	Cape Cod	Barnstable	BARNSTABLE- CONSTRUCTION OF A SHARED USE PATH ALONG BEARSES WAY, FROM ROUTE 28 TO PITCHERS WAY	5	STBG	\$1,194,216	\$47,931	\$38,345	\$9,586 77	31	Barnstab	le CMAQ approved October 2019
ransit Grant Program							\$2,000,000	\$1,600,000	\$400,000			
2022 S10782	Boston Region		COMMUNITY CONNECTIONS PROGRAM		CMAQ	\$8,320,000	\$2,000,000	\$1,600,000	\$400,000 N/A		Regionw	de Planning, Design, or Construction; Set Aside fo



Year MassDOT Project ID							Total			1 1 1 1 1				
	MPO	Municipality	MassDOT Project Description	District	Funding Source	Adjusted TFPC	Total Programmed Funds	Federal Funds	Non Federal Funds	MPO Project Score	PSAC Score	Earmark Details	Proponent	Other Information
lge Off-system							\$1,894,472	\$1,515,578	\$378,894					
2022 608830	Northern Middlesex	Westford	WESTFORD- BRIDGE REHABILITATION BEAVER BROOK ROAD OVER BEAVER BROOK (W-26-014)	3	STBG-BR-Off	\$1,894,472	\$1,894,472	\$1,515,578	\$378,894	6.07			Westford	N/A
pacity							\$16,760,616		\$3,352,123					
2022 605032	Pioneer Valley	Hadley	HADLEY- RECONSTRUCTION ON ROUTE 9, FROM MIDDLE STREET TO MAPLE/SOUTH MAPLE STREET	2	STBG	\$25,553,642	\$16,760,616	\$13,408,493	\$3,352,123	61	68		MassDOT	Construction / (YOE \$25,553,642) Project A/C over 2 years FFY 2021 \$8,793,026, FFY 2022 \$16,760,616 /61 TEC / 75% / STBG
ction 1B / Earmark or	Discretionary Gra	int Funded Projec	ts				\$40,807,769	\$32,646,215	\$8,161,554					
rmark Discretionary							\$40,807,769	\$32,646,215	\$8,161,554					
2022 606476	Boston Region	Boston	BOSTON- ROADWAY, CEILING & WALL RECONSTRUCTION, NEW JET FANS, AND OTHER CONTROL SYSTEMS IN SUMNER TUNNEL	6	NHPP-E	\$121,677,818	\$34,823,424	\$27,858,739	\$6,964,685	N/A			MassDOT	Construction; NHPP+HSIP+Other Federal Ai Total Cost = \$126,544,931; Total MPO Contribution = \$22,115,687; AC schedule over years (2021-2023). MPO funding now has 2-
2022 606552	Pioneer Valley	Northampton	NORTHAMPTON- BRIDGE REPLACEMENT, N-19- 059, I-91 OVER US ROUTE 5 AND B&MRR, BRIDGE REPLACEMENT, N-19-060, I-91 OVER HOCKANUM ROAD AND IMPROVEMENTS TO I- 91/INTERCHANGE 18	2	HIP-BR	\$60,423,296	\$5,984,345	\$4,787,476	\$1,196,869				MassDOT	AC'd over 2020-2024; TFPC: \$60,423,296; NHPP + HIP Bridge (2019)
ection 2A / State Priori		ojects					\$283,153,704	\$229,787,329	\$53,366,376					
on-Interstate Pavemer		NA 121 1		2		* • • • • • • •	\$60,049,204	\$48,039,363	\$12,009,841				N4 5.55	
2022 608466	Pioneer Valley	Multiple	GRANBY- RESURFACING AND RELATED WORK ON ROUTE 202 FROM KENDALL STREET TO SCHOOL STREET	2	NHPP	\$4,434,310	\$4,434,310	\$3,547,448	\$886,862				MassDOT	
2022 608473	Pioneer Valley	South Hadley	SOUTH HADLEY- RESURFACING AND RELATED WORK ON ROUTE 116	2	NHPP	\$6,040,899	\$6,040,899	\$4,832,719	\$1,208,180				MassDOT	
2022 608480	Boston Region	Multiple	FOXBOROUGH- WALPOLE- RESURFACING AND	5	NHPP	\$8,016,840	\$8,016,840	\$6,413,472	\$1,603,368				MassDOT	
2022 608487	Pioneer Valley	Westfield	RELATED WORK ON ROUTE 1 WESTFIELD- RESURFACING AND RELATED WORK ON ROUTE 10 AND 202	2	NHPP	\$2,745,600	\$2,745,600	\$2,196,480	\$549,120				MassDOT	
2022 608491	Central Mass	Mendon	MENDON- RESURFACING AND RELATED WORK ON ROUTE 16	3	NHPP	\$6,947,314	\$6,947,314	\$5,557,851	\$1,389,463				MassDOT	Construction, Total Project Cost = \$6,947,314 Design Status = Approved, YOE = 4%
2022 608494	Merrimack Valley	Multiple	NEWBURY- NEWBURYPORT- SALISBURY- RESURFACING AND RELATED WORK ON ROUTE 1	4	NHPP	\$9,807,200	\$9,807,200	\$7,845,760	\$1,961,440					a) Construction; b) 9,807,200 NHPP (inflated 4% from 2021 cost).
2022 608495	Boston Region	Multiple	CONCORD- LEXINGTON- LINCOLN- RESURFACING AND RELATED WORK ON ROUTE	4	NHPP	\$3,276,000	\$3,276,000	\$2,620,800	\$655,200				MassDOT	
2022 608496	Old Colony	Multiple	AVON- STOUGHTON- RESURFACING AND RELATED WORK ON ROUTE 24	5	NHPP	\$6,314,880	\$6,314,880	\$5,051,904	\$1,262,976				MassDOT	
2022 608813	Berkshire Region	Lanesborough	LANESBOROUGH- RESURFACING AND RELATED WORK ON ROUTE 7	1	NHPP	\$2,206,966	\$2,206,966	\$1,765,573	\$441,393				MassDOT	
2022 608815	Central Mass	Holden	HOLDEN- RESURFACING AND RELATED WORK ON ROUTE 122A	3	NHPP	\$3,097,150	\$3,097,150	\$2,477,720	\$619,430				MassDOT	Construction, Total Project Cost = \$3,097,150 Design Status = 75%, YOE = 4%
2022 608818	Boston Region Berkshire	Danvers	DANVERS- RESURFACING AND RELATED WORK ON ROUTE 114 FLORIDA- NORTH ADAMS- RESURFACING AND	4	NHPP	\$1,133,382	\$1,133,382 \$6,028,663	\$906,706	\$226,676 \$1,205,733				MassDOT MassDOT	
2022 009103	Region	Multiple	RELATED WORK ON ROUTE 2	1		ψ0,020,000	ψ0,020,003	ψ+,022,930	ψ1,200,700				Massbor	
idge Off-system	J						\$20,514,699	\$16,411,759	\$4,102,940					
2022 605296	Montachusett	Fitchburg	FITCHBURG- BRIDGE PRESERVATION, F-04-011, CIRCLE STREET OVER NORTH NASHUA RIVER	3	STBG-BR-Off	\$3,438,127	\$3,438,127	\$2,750,502	\$687,625				MassDOT	
2022 608617	Cape Cod	Harwich	HARWICH- BRIDGE REPLACEMENT, H-10-019, AZALEA DRIVE OVER HERRING RIVER	5	STBG-BR-Off	\$1,787,467	\$1,787,467	\$1,429,974	\$357,493	36			MassDOT	
2022 608850	Montachusett	Petersham	PETERSHAM- BRIDGE REPLACEMENT, P-08-002, GLEN VALLEY ROAD OVER EAST BRANCH OF SWIFT RIVER	2	STBG-BR-Off	\$4,526,848	\$4,526,848	\$3,621,478	\$905,370				MassDOT	
2022 608856	Berkshire Region	Otis	OTIS- BRIDGE REPLACEMENT, O-05-007, TANNERY ROAD OVER W. BRANCH OF FARMINGTON RIVER	1	STBG-BR-Off	\$1,320,390	\$1,320,390	\$1,056,312	\$264,078				MassDOT	
2022 608858	Franklin Region	Charlemont	CHARLEMONT- BRIDGE REPLACEMENT, C-05-042, EAST OXBOW ROAD OVER OXBOW BROOK	1	STBG-BR-Off	\$2,196,912	\$2,196,912	\$1,757,530	\$439,382				MassDOT	
2022 608860	Berkshire Region	Pittsfield	PITTSFIELD- BRIDGE REPLACEMENT, P-10-055, EAST NEW LENOX ROAD OVER SACKETT BROOK	1	STBG-BR-Off	\$3,044,403	\$3,044,403	\$2,435,522	\$608,881				MassDOT	
2022 608861	Northern Middlesex	Westford	WESTFORD- BRIDGE REPLACEMENT, W-26-002, STONY BROOK ROAD OVER THE STONY BROOK	3	STBG-BR-Off	\$2,620,936	\$2,620,936	\$2,096,749	\$524,187	5.23			MassDOT	N/A
2022 608907	Central Mass	Uxbridge	UXBRIDGE- SUPERSTRUCTURE REPLACEMENT, U-02-052, ROUTE 146 RAMP OVER EMVERSON BROOK	3	STBG-BR-Off	\$1,579,616	\$1,579,616	\$1,263,693	\$315,923				MassDOT	Construction, Total Project Cost = \$1,579,616 Design Status = Approved, YOE = 4%



								T			MDO				STIP: 2021 - 202
Year	MassDOT Project ID	MPO	Municipality	MassDOT Project Description	District	Funding Source	Adjusted TFPC	Total Programmed Funds	Federal Funds	Non Federal Funds	MPO Project Score	PSAC Score	Earmark Details	Proponent	Other Information
2022	608837	Statewide		DISTRICT 2- SYSTEMATIC BRIDGE MAINTENANCE AT VARIOUS LOCATIONS (2022)	2	NHPP	\$1,601,600	\$1,601,600	\$1,281,280	\$320,320					
2022	608863	Statewide		DISTRICT 5- SYSTEMATIC BRIDGE PRESERVATION ALONG THE ROUTE 24 CORRIDOR	5	NHPP	\$1,669,304	\$1,669,304	\$1,335,443	\$333,861					
2022	608865	Boston Region	Multiple	STONEHAM- WINCHESTER- DECK REPLACEMENT, S-27-008=W-40-030 (2M5), MARBLE STREET OVER I-93	4	NHPP	\$2,999,954	\$2,999,954	\$2,399,963	\$599,991				MassDOT	
2022	608866	Boston Region	Multiple	NEWTON- WESTON- STEEL SUPERSTRUCTURE CLEANING (FULL REMOVAL) AND PAINTING OF 3 BRIDGES: N-12-051, W-29-011 & W-29-028	6	NHPP	\$2,443,896	\$2,443,896	\$1,955,117	\$488,779				MassDOT	
2022	609162	Berkshire Region	Williamstown	WILLIAMSTOWN- SYSTEMATIC BRIDGE MAINTENANCE, W-37-013, ROUTE 7 (MOODY BRIDGE) OVER HOOSIC RIVER & PAN-AM RR	1	NHPP	\$484,900	\$484,900	\$387,920	\$96,980				MassDOT	
lge On	-system NHS			BRIDGE) OVER HOOSIC RIVER & PAIN-AW RR				\$116,720,566	\$93,376,453	\$23,344,113					
-	604173	Boston Region	Boston	BOSTON- BRIDGE REPLACEMENT, B-16-016, NORTH WASHINGTON STREET OVER THE BOSTON INNER HARBOR	6	NHPP	\$176,318,433	\$28,825,727	\$23,060,582	\$5,765,145				Boston	Project ACd over 2017-2022.
2022	604952	Boston Region	Multiple	LYNN- SAUGUS- BRIDGE REPLACEMENT, L-18- 016=S-05-008, ROUTE 107 OVER THE SAUGUS RIVER (AKA - BELDEN G. BLY BRIDGE)	4	NHPP	\$98,962,749	\$22,307,071	\$17,845,657	\$4,461,414				MassDOT	Project ACd over 2019-2023.
2022	605306	Merrimack Valley	Haverhill	HAVERHILL- BRIDGE REPLACEMENT, H-12-039, I- 495 (NB & SB) OVER MERRIMACK RIVER	4	NHPP	\$108,833,832	\$18,203,683	\$14,562,946	\$3,640,737					Project ACd over 2018-2023.
2022	605888	Southeastern Mass	Taunton	TAUNTON- INTERCHANGE IMPROVEMENTS AT ROUTES 24 & 140, INCLUDING REPLACING T-01- 045 AND T-01-046	5	NHPP	\$126,517,047	\$26,330,279	\$21,064,223	\$5,266,056		61.5	MA113 & MA 205 (Total \$21,281,345)	MassDOT	Project AC'd over 2020-2022; TFPC: \$126,517,047; HIP (SW): \$24,328,985; HIF (BOS-Flex): \$17,975,820; HIP BR (2020):
2022	606552	Pioneer Valley	Northampton	NORTHAMPTON– BRIDGE REPLACEMENT, N-19- 059, I-91 OVER US ROUTE 5 AND B&MRR, BRIDGE REPLACEMENT, N-19-060, I-91 OVER HOCKANUM ROAD AND IMPROVEMENTS TO I- 91/INTERCHANGE 18	2	NHPP	\$62,840,228	\$10,293,810	\$8,235,048	\$2,058,762				MassDOT	AC'd over 2020-2024; TFPC: \$60,423,296; NHPP + HIP Bridge (2019)
2022	607327	Boston Region	Wilmington	WILMINGTON- BRIDGE REPLACEMENT, W-38-002, ROUTE 38 (MAIN STREET) OVER THE B&M RAILROAD	4	NHPP	\$10,759,996	\$10,759,996	\$8,607,997	\$2,151,999				MassDOT	
fety Imp	provements			INILIOAD				\$18,318,850	\$15,530,165	\$2,788,685					
	607759	Boston Region	Boston	BOSTON- INTERSECTION & SIGNAL IMPROVEMENTS AT THE VFW PARKWAY & SPRING STREET	6	HSIP	\$3,788,711	\$1,496,330	\$1,346,697	\$149,633		39		MassDOT	
2022	609056	Statewide		HOLLAND TO STURBRIDGE- GUIDE AND TRAFFIC SIGN REPLACEMENT ON INTERSTATE 84	3	HSIP	\$471,952	\$471,952	\$424,757	\$47,195					
2022	609060	Boston Region	Multiple	LYNNFIELD- PEABODY- DANVERS- GUIDE AND TRAFFIC SIGN REPLACEMENT ON I-95/128 (TASK 'A' INTERCHANGE)	4	HSIP	\$455,208	\$455,208	\$409,687	\$45,521				MassDOT	
2022	609090	Boston Region	Multiple	BOSTON- MILTON- QUINCY- HIGHWAY LIGHTING SYSTEM REPLACEMENT ON I-93, FROM NEPONSET AVENUE TO THE BRAINTREE SPLIT	6	NHPP	\$9,568,001	\$9,568,001	\$7,654,401	\$1,913,600				MassDOT	
2022	609314	Montachusett	Ashby	ASHBY- INTERSECTION IMPROVEMENTS AT GREENVILLE ROAD (ROUTE 31) AND TURNPIKE ROAD	3	HSIPR	\$1,535,040	\$1,535,040	\$1,381,536	\$153,504		26		MassDOT	
2022	609410	Old Colony	Brockton	BROCKTON- INTERSECTION IMPROVEMENTS AND RELATED WORK AT CENTRE STREET (ROUTE 123), CARY STREET AND LYMAN STREET	5	HSIP	\$3,232,320	\$3,232,320	\$2,909,088	\$323,232	46.28			MassDOT	
2022	610793	Statewide		STATEWIDE- SYSTEMIC COUNTERMEASURES FOR SHSP IMPLEMENTATION (INTERSECTION IMPROVEMENTS)		HSIP	\$1,559,999	\$1,559,999	\$1,403,999	\$156,000					
rstate	Pavement							\$23,892,804	\$21,503,524	\$2,389,280					·
	608208	Boston Region	Multiple	QUINCY- MILTON- BOSTON- INTERSTATE MAINTENANCE & RELATED WORK ON I-93	6	NHPP-I	\$23,892,804	\$23,892,804	\$21,503,524	\$2,389,280				MassDOT	
adway	Improvements	S	·					\$976,439	\$781,151	\$195,288			·	·	
2022	608599	Boston Region	Multiple	CANTON- SHARON- FOXBOROUGH- NORWOOD- WALPOLE- STORMWATER IMPROVEMENTS ALONG ROUTE 1, ROUTE 1A & INTERSTATE 95	5	STBG	\$508,879	\$508,879	\$407,103	\$101,776				MassDOT	
2022	608740	Southeastern	Westport	WESTPORT- GUARDRAIL INSTALLATION ON I-195	5	STBG	\$467,560	\$467,560	\$374,048	\$93,512				MassDOT	



															STIP: 2021 - 2025 (E
Year	MassDOT Project ID	MPO	Municipality	MassDOT Project Description	District	Funding Source	Adjusted TFPC	Total Programmed Funds	Federal Funds	Non Federal Funds	MPO Project Score	PSAC Score	Earmark Details	Proponent	Other Information
Bridge On-sy	ystem Non-N	NHS						\$5,181,488	\$4,145,190	\$1,036,298					
2022 60		Boston Region	Wilmington	WILMINGTON- BRIDGE REPLACEMENT, W-38-003, BUTTERS ROW OVER MBTA	4	NHPP	\$5,181,488	\$5,181,488	\$4,145,190	\$1,036,298				MassDOT	
ridge Inspe								\$28,300,000	\$22,640,000	\$5,660,000					
2022 S1		Statewide	Multiple	Bridge Inspection 2022		STBG-BR-Off	\$28,912,000	\$8,340,000	\$6,672,000	\$1,668,000					
2022 S1		Statewide	Multiple	Bridge Inspection 2022		NHPP	\$28,912,000	\$19,460,000	\$15,568,000	\$3,892,000					
2022 S1		Statewide	Multiple	Tunnel Inspection 2022		NHPP	\$520,000	\$500,000	\$400,000	\$100,000					
		ized Modernizatio	on Projects					\$90,191,011	\$76,239,101	\$13,951,910					
2022 60	econstruction	Central Mass	Multiple	CHARLTON- OXFORD- RECONSTRUCTION ON	3	NHPP	\$74,197,812	\$65,170,462 \$15,138,806	\$54,889,239 \$12,111,045	\$10,281,223 \$3,027,761 2	2	50.3		MassDOT	Construction, Total Project Cost = \$74,197,812
				ROUTE 20, FROM RICHARDSON'S CORNER EASTERLY TO ROUTE 12, INCLUDES REHAB OF C- 06-023 & REPLACEMENT OF O-06-002							2	50.5			Project is AC'd between 2022 and 2024, Design Status = 25%, 4% YOE
2022 60)7977	Boston Region	Multiple	HOPKINTON- WESTBOROUGH- RECONSTRUCTION OF I-90/I-495 INTERCHANGE	3	NHPP-I	\$281,640,202	\$12,233,939	\$11,010,545	\$1,223,394				MassDOT	Project ACd over 2022-2027. TFPC = \$270,807,887. Total Construction Cost = \$395M. HIP-BR = \$40M. NHPP-I =
2022 60)7977	Boston Region	Multiple	HOPKINTON- WESTBOROUGH- RECONSTRUCTION OF I-90/I-495 INTERCHANGE	3	NFP-I	\$281,640,202	\$15,294,756	\$13,765,280	\$1,529,476				MassDOT	Project ACd over 2022-2027. TFPC = \$270,807,887. Total Construction Cost = \$395M. HIP-BR = \$40M, NHPP-I =
2022 60)8049	Southeastern	Fall River	FALL RIVER- CORRIDOR IMPROVEMENTS ON	5	NHPP	\$101,699,000	\$800,000	\$640,000	\$160,000				MassDOT	Project ACd over 2022-2026. TFPC=
		Mass		ROUTE 79/DAVOL STREET											\$101,699,000
2022 60		Southeastern Mass	Fall River	FALL RIVER- CORRIDOR IMPROVEMENTS ON ROUTE 79/DAVOL STREET	5	STBG	\$101,699,000	\$14,294,756	\$11,435,805	\$2,858,951				MassDOT	Project ACd over 2022-2026. TFPC= \$101,699,000
2022 60		Southeastern Mass	Fall River	FALL RIVER- CORRIDOR IMPROVEMENTS ON ROUTE 79/DAVOL STREET	5	TAP	\$101,699,000	\$2,335,335	\$1,868,268	\$467,067		07		MassDOT	Project ACd over 2022-2026. TFPC= \$101,699,000
2022 60)9515	Pioneer Valley	Northampton	NORTHAMPTON- BRIDGE STREET ELEMENTARY SCHOOL IMPROVEMENTS (SRTS)	2	TAP	\$920,913	\$920,913	\$736,730	\$184,183		27		Northampton	
2022 60)9529	Montachusett	Leominster	LEOMINSTER- VISCOLOID AVENUE IMPROVEMENTS (SRTS)	3	ТАР	\$1,124,916	\$1,124,916	\$899,933	\$224,983				Leominster	
2022 61	10546	Berkshire Region	North Adams	NORTH ADAMS- BRAYTON ELEMENTARY SCHOOL IMPROVEMENTS (SRTS)	1	ΤΑΡ	\$622,185	\$622,185	\$497,748	\$124,437				North Adams	
2022 61	10652	Pioneer Valley		AGAWAM- ROBINSON PARK ELEMENTARY SCHOOL IMPROVEMENTS (SRTS)	2	TAP	\$1,234,856	\$1,234,856	\$987,885	\$246,971		36.5		Agawam	
2022 61		Montachusett	Gardner	GARDNER- ELM STREET RESURFACING AND SIDEWALK IMPROVEMENTS - SRTS	3	TAP	\$1,170,000	\$1,170,000	\$936,000	\$234,000		40.5		Gardner	
	Improvemer							\$15,626,608	\$13,834,709	\$1,791,899			1		
2022 60)6450	Pioneer Valley	Holyoke	HOLYOKE- TRAFFIC SIGNAL UPGRADES AT 15 INTERSECTIONS ALONG HIGH & MAPLE STREETS	2	HSIP	\$10,373,981	\$5,425,894	\$4,883,305	\$542,589 6	6	60.5		Holyoke	Construction / (YOE \$10,373,938 (\$5,425,894 statewide funding) = \$4,948,087) / 63 TEC / 25 STBG
2022 60)7342	Boston Region	Milton	MILTON- INTERSECTION & SIGNAL IMPROVEMENTS @ ROUTE 28 (RANDOLPH AVENUE) & CHICKATAWBUT ROAD	6	HSIP	\$5,384,060	\$5,384,060	\$4,845,654	\$538,406		43		MassDOT	
2022 60)7759	Boston Region	Boston	BOSTON- INTERSECTION & SIGNAL IMPROVEMENTS AT THE VFW PARKWAY & SPRING STREET	6	STBG	\$3,788,711	\$2,292,381	\$1,833,905	\$458,476		39		MassDOT	
2022 60)8568	Cape Cod	Yarmouth	YARMOUTH- IMPROVEMENTS AT MAIN STREET (ROUTE 28) AT NORTH MAIN STREET AT OLD MAIN STREET	5	HSIP	\$2,524,273	\$2,524,273	\$2,271,846	\$252,427 7	6			MassDOT	RSA conducted;
telligent Tr	ansportation	Systems				1	1 1	\$9,393,941	\$7,515,153	\$1,878,788			1		
2022 60	08839	Statewide		STATEWIDE- INTELLIGENT TRANSPORTATION SYSTEMS (2022)		NHPP	\$9,769,699	\$9,393,941	\$7,515,153	\$1,878,788					
		tized Expansion F	Projects					\$32,832,909	\$26,266,327	\$6,566,582					
	Pedestrian							\$32,832,909	\$26,266,327	\$6,566,582					
2022 60)7541	Merrimack Valley	Multiple	GEORGETOWN- BOXFORD- BORDER TO BOSTON TRAIL, FROM GEORGETOWN ROAD TO WEST	4	CMAQ	\$2,520,436	\$2,520,436	\$2,016,349	\$504,087 5	.22			Georgetown	
2022 60)7822	Southeastern Mass	Multiple	MAIN STREET (ROUTE 97) NORTON- MANSFIELD- RAIL TRAIL EXTENSION (WORLD WAR II VETERANS TRAIL)	5	CMAQ	\$3,826,301	\$3,826,301	\$3,061,041	\$765,260		24		Municipal	
2022 60)7885	Nass	Lowell	LOWELL- PEDESTRIAN WALKWAY & BICYCLE	4	CMAQ	\$2,650,859	\$2,650,859	\$2,120,687	\$530,172 6	.67			Lowell	
		Middlesex		CONNECTION AT PAWTUCKET FALLS OVERLOOK, FROM VANDENBERG ESPLANADE TO SCHOOL STREET				. ,,	. ,,	•••••					
2022 60	08142	Martha's Vineyard	Oak Bluffs	OAK BLUFFS- CONSTRUCTION OF A SHARED USE PATH ALONG BEACH ROAD, FROM THE LAGOON POND BRIDGE NORTHERLY TO THE EASTVILLE AVENUE/COUNTY ROAD INTERSECTION	5	CMAQ	\$3,256,966	\$1,607,678	\$1,286,142	\$321,536		29.5		Oak Bluffs	
2022 60	08157	Pioneer Valley	Springfield	SPRINGFIELD- MCKNIGHT COMMUNITY TRAIL CONSTRUCTION, FROM ARMORY STREET TO HAYDEN AVENUE (1.5 MILES)	2	CMAQ	\$3,557,786	\$3,557,786	\$2,846,229	\$711,557 4	2.5	30.5		Springfield	



															STIP: 2021 -
Year	MassDOT Project ID	MPO	Municipality	MassDOT Project Description	District	Funding Source	Adjusted TFPC	Total Programmed Funds	Federal Funds	Non Federal Funds	MPO Project Score	PSAC Score	Earmark Details	Proponent	Other Information
	608422	Cape Cod	Sandwich	PATH ALONG SERVICE ROAD FROM ROUTE 130 TO CHASE ROAD	5	CMAQ	\$8,662,877	\$8,662,877	\$6,930,302	\$1,732,575	78			Sandwich	CMAQ approved;
2022	608719	Pioneer Valley	Multiple	AMHERST- BELCHERTOWN- NORWOTTUCK RAIL TRAIL RESURFACING, FROM STATION ROAD IN AMHERST TO WARREN WRIGHT ROAD IN BELCHERTOWN (1.5 MILES)	2	CMAQ	\$1,560,001	\$1,560,001	\$1,248,001	\$312,000		21		MassDOT	
2022	608943	Boston Region	Boston	BOSTON- NEPONSET RIVER GREENWAY (PHASE	6	CMAQ	\$5,571,629	\$5,571,629	\$4,457,303	\$1,114,326		31		MassDOT	
2022	609066	Boston Region	Multiple	NEWTON- WESTON- MULTI-USE TRAIL CONNECTION, FROM RECREATION ROAD TO UPPER CHARLES RIVER GREENWAY INCLUDING RECONSTRUCTION OF PED BRIDGE N-12-078=W- 29-062	6	CMAQ	\$2,875,342	\$2,875,342	\$2,300,274	\$575,068				DCR	
ection 3	/ Planning/Adj	ustments/Pass-th	roughs					\$166,245,925	\$150,550,818	\$15,695,108					
ward Ad	justments, Cha	ange Orders, etc.						\$31,589,263	\$25,531,488	\$6,057,775					
2022	S10686	Statewide		Award Adjustments, change orders, etc. (FFY 2022)		STBG-BR-Off	\$32,852,834	\$1,671,927	\$1,337,542	\$334,385					
2022	S10686	Statewide		Award Adjustments, change orders, etc. (FFY 2022)		CMAQ	\$32,852,834	\$1,253,945	\$1,003,156	\$250,789					
2022	S10686	Statewide		Award Adjustments, change orders, etc. (FFY 2022)		HSIP	\$32,852,834	\$2,600,775	\$2,340,698	\$260,078					
2022	S10686	Statewide		Award Adjustments, change orders, etc. (FFY 2022)		NHPP	\$32,852,834	\$21,046,835	\$16,837,468	\$4,209,367					
2022	S10686	Statewide		Award Adjustments, change orders, etc. (FFY 2022)		STBG	\$32,852,834	\$4,597,799	\$3,678,239	\$919,560					
2022	S10686	Statewide		Award Adjustments, change orders, etc. (FFY 2022)		TAP	\$32,852,834	\$417,982	\$334,386	\$83,596					
tate Plar	ning & Resea	rch						\$25,538,819	\$20,431,055	\$5,107,764					
2022	S10692	Statewide		State Planning and Research Work Program I (SPR I), Planning (FFY 2023)		PL	\$19,281,923	\$18,540,311	\$14,832,249	\$3,708,062					
2022	S10693	Statewide		State Planning and Research Work Program II (SPR II), Research (FFY 2023)		PL	\$7,278,448	\$6,998,508	\$5,598,806	\$1,399,702					
etropolit	an Planning							\$12,511,095	\$10,008,876	\$2,502,219					
	S10702	Statewide		Metropolitan Planning (FFY 2023 UPWPs) - PL		PL	\$11,530,870	\$11,087,375	\$8,869,900	\$2,217,475					
	S10703	Statewide		Metropolitan Planning (FFY 2023 UPWPs) - SPR		PL	\$1,480,669	\$1,423,720	\$1,138,976	\$284,744					
•	an Flex to Rail							\$2,807,340	\$2,245,872	\$561,468					
	S10725	Statewide		Flex to Rail & Transit for Freight Plan Implementation (FFY 2022)		NFP	\$2,919,634	\$2,807,340	\$2,245,872	\$561,468					
	nal Trails							\$1,483,411	\$1,186,729	\$296,682					
	S10727	Statewide		Recreational Trails (FFY 2022)		REC	\$1,542,747	\$1,483,411	\$1,186,729	\$296,682					
	Grade Crossing	•						\$2,222,222	\$1,777,778	\$444,444					
	S10732	Statewide		Railroad Grade Crossings (FFY 2022)		RRHE	\$2,311,111	\$1,111,111	\$888,889	\$222,222					
	S10732	Statewide		Railroad Grade Crossings (FFY 2022)		RRPD	\$2,311,111	\$1,111,111	\$888,889	\$222,222					
RTS Ed						TAD	A i a i i a a i	\$1,648,775	\$1,319,020	\$329,755					
	S10737	Statewide		SRTS Education (FFY 2022)		TAP	\$1,714,726	\$1,648,775	\$1,319,020	\$329,755					
	ant Program					0144.0		\$1,975,000	\$1,580,000	\$395,000					
	S10742	Statewide		Transit Grant Program (FFY 2022)		CMAQ	\$2,054,000	\$1,975,000	\$1,580,000	\$395,000					
	S Repayment						A	\$86,470,000	\$86,470,000	\$0					
2022	S10773	Statewide		ABP GANS FFY 2022		NHPP-G	\$89,928,800	\$86,470,000	\$86,470,000	\$0					



															STIP: 2021 - 2025 (D
Year	MassDOT Project ID	MPO	Municipality	MassDOT Project Description	District	Funding Source	Adjusted TFPC	Total Programmed Funds		Non Federal Funds	MPO Project Score	PSAC Score	Earmark Details	Proponent	Other Information
	scal Year 202	23 Prioritized Project	<u> </u>					\$882,339,032 \$243,565,152	\$731,403,149 \$195,242,281	\$150,935,883 \$48,322,871					
	Reconstructio		5					\$205,214,813	\$195,242,261	\$40,322,071					
•	602202	Merrimack Valley	Salisbury	SALISBURY- RECONSTRUCTION OF ROUTE 1 (LAFAYETTE ROAD)	4	STBG	\$6,837,285	\$6,837,284	\$5,469,827	\$1,367,457	8.93		М	lassDOT	
2023	602659	Central Mass	Multiple	CHARLTON- OXFORD- RECONSTRUCTION ON ROUTE 20, FROM RICHARDSON'S CORNER EASTERLY TO ROUTE 12, INCLUDES REHAB OF C-		STBG	\$74,197,812	\$3,120,000	\$2,496,000	\$624,000	22	50.3	М	lassDOT	Construction, Total Project Cost = \$74,197,812 Project is AC'd between 2022 and 2024, Desig Status = 25%, 4% YOE
2023	604499	Montachusett	Leominster	06-023 & REPLACEMENT OF O-06-002 LEOMINSTER- RECONSTRUCTION/ REHABILITATION ON ROUTE 12 (CENTRAL STREET), INCLUDING REHABILITATION OF L-08-	3	CMAQ	\$14,345,666	\$284,044	\$227,235	\$56,809	38	55.5	М	lassDOT	Construction; Funding: STBG, CMAQ, HSIP, TAP; AC'd 3 Years (FFY 2023-2025)
2023	604499	Montachusett	Leominster	022 LEOMINSTER- RECONSTRUCTION/ REHABILITATION ON ROUTE 12 (CENTRAL STREET), INCLUDING REHABILITATION OF L-08- 022	3	HSIP	\$14,345,666	\$206,578	\$185,920	\$20,658	38	55.5	М	lassDOT	Construction; Funding: STBG, CMAQ, HSIP, TAP; AC'd 3 Years (FFY 2023-2025)
2023	604499	Montachusett	Leominster	LEOMINSTER- RECONSTRUCTION/ REHABILITATION ON ROUTE 12 (CENTRAL STREET), INCLUDING REHABILITATION OF L-08- 022	3	STBG	\$14,345,666	\$2,065,776	\$1,652,621	\$413,155	38	55.5	Μ	lassDOT	Construction; Funding: STBG, CMAQ, HSIP, TAP; AC'd 3 Years (FFY 2023-2025)
2023	604499	Montachusett	Leominster	LEOMINSTER- RECONSTRUCTION/ REHABILITATION ON ROUTE 12 (CENTRAL STREET), INCLUDING REHABILITATION OF L-08- 022	3	TAP	\$14,345,666	\$25,822	\$20,658	\$5,164	38	55.5	М	lassDOT	Construction; Funding: STBG, CMAQ, HSIP, TAP; AC'd 3 Years (FFY 2023-2025)
2023	605035	Central Mass	New Braintree	NEW BRAINTREE- RECONSTRUCTION & IMPROVEMENTS ON RAVINE ROAD AND HARDWICK ROAD FROM HARDWICK T.L. TO ROUTE 67 (BARRE RD) (2.6 MILES)	2	STBG	\$4,040,311	\$4,040,311	\$3,232,249	\$808,062	8	28.5	N	ew Braintree	Construction, Total Project Cost = \$4,040,311, Design Status = 100%, YOE = 8%
2023	605178	Northern Middlesex	Billerica	BILLERICA- REHABILITATION ON BOSTON ROAD (ROUTE 3A) FROM BILLERICA TOWN CENTER TO FLOYD STREET	4	CMAQ	\$11,347,258	\$2,555,300	\$2,044,240	\$511,060	6.40		Bi	illerica	
2023	605178	Northern Middlesex	Billerica	BILLERICA- REHABILITATION ON BOSTON ROAD (ROUTE 3A) FROM BILLERICA TOWN CENTER TO FLOYD STREET	4	STBG	\$11,347,258	\$7,081,839	\$5,665,471	\$1,416,368	6.40		Bi	illerica	
2023	605178	Northern Middlesex	Billerica	BILLERICA- REHABILITATION ON BOSTON ROAD (ROUTE 3A) FROM BILLERICA TOWN CENTER TO FLOYD STREET	4	ТАР	\$11,347,258	\$281,909	\$225,527	\$56,382	6.40		Bi	illerica	
2023	606226	Boston Region	Boston	BOSTON- RECONSTRUCTION OF RUTHERFORD AVENUE, FROM CITY SQUARE TO SULLIVAN SQUARE	6	NHPP	\$146,377,974	\$13,000,000	\$10,400,000	\$2,600,000	59	51	B	oston	Construction; NHPP+STBG+TAP Total Cost = \$146,377,974; AC schedule over 5 years (2022) 2026); Total funding in this TIP = \$111,685,278
2023	606226	Boston Region	Boston	BOSTON- RECONSTRUCTION OF RUTHERFORD AVENUE, FROM CITY SQUARE TO SULLIVAN SQUARE	6	STBG	\$146,377,974	\$20,231,698	\$16,185,358	\$4,046,340	59	51	B	oston	Construction; NHPP+STBG+TAP Total Cost = \$146,377,974; AC schedule over 5 years (2022) 2026); Total funding in this TIP = \$111,685,278
2023	606226	Boston Region	Boston	BOSTON- RECONSTRUCTION OF RUTHERFORD AVENUE, FROM CITY SQUARE TO SULLIVAN SQUARE	6	TAP	\$146,377,974	\$1,000,000	\$800,000	\$200,000	59	51	B	oston	Construction; NHPP+STBG+TAP Total Cost = \$146,377,974; AC schedule over 5 years (2022) 2026); Total funding in this TIP = \$111,685,278
2023	606233	Berkshire Region	Pittsfield	PITTSFIELD- INTERSECTION & SIGNAL IMPROVEMENTS AT FIRST STREET & NORTH STREET (NEAR BERKSHIRE MEDICAL CENTER)	1	CMAQ	\$7,040,196	\$681,210	\$544,968	\$136,242	6 of 8	64.5	Pi	ittsfield	STBG + CMAQ + HSIP; Total Project Cost = 7,040,196; YOE = 8%
2023	606233	Berkshire Region	Pittsfield	PITTSFIELD- INTERSECTION & SIGNAL IMPROVEMENTS AT FIRST STREET & NORTH STREET (NEAR BERKSHIRE MEDICAL CENTER)	1	HSIP	\$7,040,196	\$482,528	\$434,275	\$48,253	6 of 8	64.5	Pi	ittsfield	STBG + CMAQ + HSIP; Total Project Cost = 7,040,196; YOE = 8%
2023	606233	Berkshire Region	Pittsfield	PITTSFIELD- INTERSECTION & SIGNAL IMPROVEMENTS AT FIRST STREET & NORTH STREET (NEAR BERKSHIRE MEDICAL CENTER)	1	STBG	\$7,040,196	\$5,876,458	\$4,701,166	\$1,175,292	6 of 8	64.5	Pi	ittsfield	STBG + CMAQ + HSIP; Total Project Cost = 7,040,196; YOE = 8%
2023	606453	Boston Region	Boston	BOSTON- IMPROVEMENTS ON BOYLSTON STREET, FROM INTERSECTION OF BROOKLINE AVENUE & PARK DRIVE TO IPSWICH STREET	6	CMAQ	\$9,192,999	\$1,000,000	\$800,000	\$200,000	58	65	B	oston	Construction; CMAQ+TAP+STBG Total Cost = \$9,192,998; MPO Evaluation Score = 58; TAP Proponent = Boston
2023	606453	Boston Region	Boston	BOSTON- IMPROVEMENTS ON BOYLSTON STREET, FROM INTERSECTION OF BROOKLINE AVENUE & PARK DRIVE TO IPSWICH STREET	6	STBG	\$9,192,999	\$7,380,566	\$5,904,453	\$1,476,113	58	65	B	oston	Construction; CMAQ+TAP+STBG Total Cost = \$9,192,998; MPO Evaluation Score = 58; TAP Proponent = Boston
2023	606453	Boston Region	Boston	BOSTON- IMPROVEMENTS ON BOYLSTON STREET, FROM INTERSECTION OF BROOKLINE AVENUE & PARK DRIVE TO IPSWICH STREET	6	TAP	\$9,192,999	\$812,432	\$649,946	\$162,486	58	65	B	oston	Construction; CMAQ+TAP+STBG Total Cost = \$9,192,998; MPO Evaluation Score = 58; TAP Proponent = Boston
2023	606463	Franklin Region	Buckland	BUCKLAND- RECONSTRUCTION & MINOR WIDENING ON CONWAY STREET, SUMMER STREET, SOUTH STREET & CONWAY ROAD	1	STBG	\$7,868,506	\$0	\$0	\$0	9.1	34.5	B	uckland	Construction. Total project cost \$7,868,506. A/0 over 2 years. TEC score 9.1.



Year MassDOT Project ID	MPO	Municipality	MassDOT Project Description	District	Funding Source	Adjusted TFPC	Total Programmed Funds	Federal Funds	Non Federal Funds	MPO Project Score	PSAC Score	Earmark Details	Proponent	Other Information
2023 607244	Boston Region	Winthrop	WINTHROP- RECONSTRUCTION & RELATED WORK ALONG WINTHROP STREET & REVERE STREET CORRIDOR	6	CMAQ	\$6,323,116	\$2,000,000	\$1,600,000	\$400,000		40.5	1	Winthrop	Construction; CMAQ+STBG+TAP Total Cost \$6,323,116; MPO Evaluation Score = 54; TAP Proponent = Winthrop
2023 607244	Boston Region	Winthrop	WINTHROP- RECONSTRUCTION & RELATED WORK ALONG WINTHROP STREET & REVERE STREET CORRIDOR	6	STBG	\$6,323,116	\$3,763,116	\$3,010,493	\$752,623	54	40.5		Winthrop	Construction; CMAQ+STBG+TAP Total Cost \$6,323,116; MPO Evaluation Score = 54; TAP Proponent = Winthrop
2023 607244	Boston Region	Winthrop	WINTHROP- RECONSTRUCTION & RELATED WORK ALONG WINTHROP STREET & REVERE STREET CORRIDOR	6	TAP	\$6,323,116	\$560,000	\$448,000	\$112,000	54	40.5	١	Winthrop	Construction; CMAQ+STBG+TAP Total Cost \$6,323,116; MPO Evaluation Score = 54; TAI Proponent = Winthrop
2023 607319	Cape Cod	Mashpee	MASHPEE- CORRIDOR IMPROVEMENTS & RELATED WORK ON NATHAN ELLIS HIGHWAY (ROUTE 151), FROM MASHPEE ROTARY TO FALMOUTH T.L.	5	STBG	\$15,934,387	\$4,829,475	\$3,863,580	\$965,895	81	54	1	Mashpee	AC over 2021-2023; Municipality is TAP proponent; RSA conducted; CMAQ analysis approved October 2019
2023 607319	Cape Cod	Mashpee	MASHPEE- CORRIDOR IMPROVEMENTS & RELATED WORK ON NATHAN ELLIS HIGHWAY (ROUTE 151), FROM MASHPEE ROTARY TO FALMOUTH T.L.	5	ТАР	\$15,934,387	\$0	\$0	\$0	81	54	1	Mashpee	AC over 2021-2023; Municipality is TAP proponent; RSA conducted; CMAQ analysis approved October 2019
2023 607403	Old Colony	Stoughton		5	STBG	\$13,351,414	\$5,244,574	\$4,195,659	\$1,048,915	51.78	50	1	MassDOT	a) Construction; b) Total Project Cost = \$13,351,414 w/ \$13,351,414 of STBG fundin
2023 607432	Montachusett	Westminster	WESTMINSTER- REHABILITATION & BOX WIDENING ON ROUTE 140, FROM PATRICIA ROAD TO THE PRINCETON T.L.	3	STBG	\$6,281,907	\$6,281,907	\$5,025,526	\$1,256,381	33	33	N	Westminster	Construction; STBG; FFY 2023
2023 607777	Boston Region	Watertown	WATERTOWN- REHABILITATION OF MOUNT AUBURN STREET (ROUTE 16)	6	STBG	\$28,340,090	\$17,791,542	\$14,233,234	\$3,558,308	75	52	١	Watertown	Construction; HSIP+CMAQ+STBG Total Cos \$28,340,090; 2-year AC schedule (2021-2022
2023 607871	Southeastern Mass	Dartmouth	DARTMOUTH- REALIGNMENT OF TUCKER ROAD TO ROUTE 6 AND HATHAWAY ROAD, INCLUDING INTERSECTION SIGNALIZATION	5	CMAQ	\$6,136,555	\$1,500,000	\$1,200,000	\$300,000	63	56.5		Dartmouth/Mass DOT	 a) Construction; b) Total Cost = \$6,136,554 STBG (\$4,636,554) / CMAQ (\$1,500,000); d) EC Score 63 of 100; i) Status Pre 25%
2023 607871	Southeastern Mass	Dartmouth	DARTMOUTH- REALIGNMENT OF TUCKER ROAD TO ROUTE 6 AND HATHAWAY ROAD, INCLUDING INTERSECTION SIGNALIZATION	5	STBG	\$6,136,555	\$4,636,554	\$3,709,243	\$927,311	63	56.5		Dartmouth/Mass DOT	a) Construction; b) Total Cost = \$6,136,554 STBG (\$4,636,554) / CMAQ (\$1,500,000); d) EC Score 63 of 100; i) Status Pre 25%
2023 607899	Boston Region	Dedham	DEDHAM- PEDESTRIAN IMPROVEMENTS ALONG BUSSEY STREET, INCLUDING SUPERSTRUCTURE REPLACEMENT, D-05-010, BUSSEY STREET OVER MOTHER BROOK	-	STBG	\$5,355,932	\$4,828,736	\$3,862,989	\$965,747	35	39	[Dedham	Construction; STBG+TAP Total Cost = \$5,355,932; MPO Evaluation Score = 35; TA Proponent = Dedham
2023 607899	Boston Region	Dedham	DEDHAM- PEDESTRIAN IMPROVEMENTS ALONG BUSSEY STREET, INCLUDING SUPERSTRUCTURE REPLACEMENT, D-05-010, BUSSEY STREET OVER MOTHER BROOK		ТАР	\$5,355,932	\$527,196	\$421,757	\$105,439	35	39	[Dedham	Construction; STBG+TAP Total Cost = \$5,355,932; MPO Evaluation Score = 35; TA Proponent = Dedham
2023 608095	Merrimack Valley	North Andover	NORTH ANDOVER- CORRIDOR IMPROVEMENTS ON ROUTE 114, BETWEEN ROUTE 125 (ANDOVER STREET) & STOP & SHOP DRIVEWAY	4	STBG	\$27,061,794	\$4,401,056	\$3,520,845	\$880,211	11.32		1	MassDOT	
2023 608163	Pioneer Valley	Wales	WALES- RECONSTRUCTION & IMPROVEMENTS ON MONSON ROAD, FROM THE MONSON T.L. TO REED HILL ROAD (1.5 MILES)	2	STBG	\$4,413,043	\$4,413,043	\$3,530,434	\$882,609	39.5	20.5	N	Wales	Construction / YOE \$4,413,043 / 39.5 TEC / 25% STBG
2023 608171	Central Mass	Uxbridge	UXBRIDGE- RECONSTRUCTION OF ROUTE 122 (SOUTH MAIN STREET), FROM SUSAN PARKWAY TO ROUTE 16	3	STBG	\$7,245,280	\$6,738,110	\$5,390,488	\$1,347,622	11	37.5	l	Jxbridge	Construction, STBG + TAP Total Project Cos \$7,245,280, Design Status = 75%, YOE = 8%
2023 608171	Central Mass	Uxbridge	UXBRIDGE- RECONSTRUCTION OF ROUTE 122 (SOUTH MAIN STREET), FROM SUSAN PARKWAY TO ROUTE 16	3	ТАР	\$7,245,280	\$507,170	\$405,736	\$101,434	11	37.5	l	Jxbridge	Construction, STBG + TAP Total Project Cos \$7,245,280, Design Status = 75%, YOE = 8%
2023 608348	Boston Region	Beverly	BEVERLY- RECONSTRUCTION OF BRIDGE STREET	4	CMAQ	\$8,248,361	\$3,000,000	\$2,400,000	\$600,000	66	59	E	Beverly	Construction; CMAQ+STBG Total Cost = \$8,248,361; MPO Evaluation Score = 66
2023 608348	Boston Region	Beverly	BEVERLY- RECONSTRUCTION OF BRIDGE STREET	4	STBG	\$8,248,361	\$5,248,361	\$4,198,689	\$1,049,672	66	59	E	Beverly	Construction; CMAQ+STBG Total Cost = \$8,248,361; MPO Evaluation Score = 66
2023 608374	Pioneer Valley	West Springfield	WEST SPRINGFIELD- RECONSTRUCTION OF MEMORIAL AVENUE (ROUTE 147), FROM COLONY ROAD TO THE MEMORIAL AVENUE ROTARY (1.4 MILES)	2	CMAQ	\$24,924,840	\$3,200,000	\$2,560,000	\$640,000	70	69		West Springfield	 Construction / (YOE \$24,924,840) 3 years of funding FFY 2022 \$1,751,036 FFY2023 \$19,500,238 FFY2024 \$3,673,566 / 70 TEC 25% / STBG 75% due May
2023 608374	Pioneer Valley		WEST SPRINGFIELD- RECONSTRUCTION OF MEMORIAL AVENUE (ROUTE 147), FROM COLONY ROAD TO THE MEMORIAL AVENUE ROTARY (1.4 MILES)	2	STBG	\$24,924,840	\$15,800,000	\$12,640,000	\$3,160,000	70	69		West Springfield	 Construction / (YOE \$24,924,840) 3 years of funding FFY 2022 \$1,751,036 FFY2023 \$19,500,238 FFY2024 \$3,673,566 / 70 TEC 25% / STBG 75% due May
2023 608374	Pioneer Valley	West Springfield	WEST SPRINGFIELD- RECONSTRUCTION OF MEMORIAL AVENUE (ROUTE 147), FROM COLONY ROAD TO THE MEMORIAL AVENUE ROTARY (1.4 MILES)		TAP	\$24,924,840	\$500,238	\$400,190	\$100,048		69		West Springfield	 Construction / (YOE \$24,924,840) 3 years of funding FFY 2022 \$1,751,036 FFY2023 \$19,500,238 FFY2024 \$3,673,566 / 70 TEC 25% / STBG 75% due May
2023 608586	Southeastern Mass	Dartmouth	DARTMOUTH- CORRIDOR IMPROVEMENTS ON DARTMOUTH STREET AND PROSPECT STREET	5	CMAQ	\$4,501,490	\$2,800,000	\$2,240,000	\$560,000	33	40		Dartmouth	a) Construction; b) Total Cost = \$4,501,489 STBG (\$1,701,489) / CMAQ (\$2,800,000) ; d EC Score 33 of 100; i) Status Pre 25%
2023 608586	Southeastern Mass	Dartmouth	DARTMOUTH- CORRIDOR IMPROVEMENTS ON DARTMOUTH STREET AND PROSPECT STREET	5	STBG	\$4,501,490	\$1,701,489	\$1,361,191	\$340,298	33	40		Dartmouth	a) Construction; b) Total Cost = \$4,501,489 - STBG (\$1,701,489) / CMAQ (\$2,800,000) ; d) EC Score 33 of 100; i) Status Pre 25%



								Total			MPO			STIP: 2021 - 2025 (
Year	MassDOT Project ID	MPO	Municipality	MassDOT Project Description	District	Funding Source	Adjusted TFPC		Federal Funds	Non Federal Funds	Project Score	PSAC Score	Earmark Details Proponent	Other Information
2023	608707	Boston Region	Quincy	QUINCY- RECONSTRUCTION OF SEA STREET	6	STBG	\$6,068,190	\$5,841,936	\$4,673,549	\$1,168,387		58	Quincy	Construction; STBG+TAP Total Cost =
2023	608707	Boston Region	Quincy	QUINCY- RECONSTRUCTION OF SEA STREET	6	TAP	\$6,068,190	\$226,254	\$181,003	\$45,251		58	Quincy	Construction; STBG+TAP Total Cost =
2023	608784	Montachusett	Templeton	TEMPLETON- ROUNDABOUT CONSTRUCTION AT THE INTERSECTION OF PATRIOTS ROAD, SOUTH MAIN STREET, NORTH MAIN STREET AND GARDNER ROAD	2	STBG	\$1,785,581	\$1,785,581	\$1,428,465	\$357,116 2	25	38.5	MassDOT	Construction; STBG; FFY 2023
2023	608873	Central Mass	Spencer	SPENCER- ROADWAY REHABILITATION OF MEADOW ROAD	3	CMAQ	\$7,168,500	\$1,075,275	\$860,220	\$215,055 ·	17	45.5	Spencer	Construction, CMAQ + STBG Total Project Co = \$7,168,500, Design Status = Approved, YOE
2023	608873	Central Mass	Spencer	SPENCER- ROADWAY REHABILITATION OF MEADOW ROAD	3	STBG	\$7,168,500	\$6,093,225	\$4,874,580	\$1,218,645	17	45.5	Spencer	Construction, CMAQ + STBG Total Project Co = \$7,168,500, Design Status = Approved, YOE
2023	608933	Boston Region	Peabody	PEABODY- REHABILITATION OF CENTRAL STREET	4	CMAQ	\$10,432,800	\$3,000,000	\$2,400,000	\$600,000	61	61.5	Peabody	Construction; CMAQ+HSIP+STBG Total Cost
2023	608933	Boston Region	Peabody	PEABODY- REHABILITATION OF CENTRAL	4	HSIP	\$10,432,800	\$1,500,000	\$1,350,000	\$150,000	61	61.5	Peabody	\$10,432,800; MPO Evaluation Score = 61 Construction; CMAQ+HSIP+STBG Total Cost
2023	608933	Boston Region	Peabody	STREET PEABODY- REHABILITATION OF CENTRAL	4	STBG	\$10,432,800	\$5,932,800	\$4,746,240	\$1,186,560	61	61.5	Peabody	\$10,432,800; MPO Evaluation Score = 61 Construction; CMAQ+HSIP+STBG Total Cost
2023	609052	Old Colony	Brockton	STREET BROCKTON- INTERSECTION IMPROVEMENTS AT CENTRE STREET (ROUTE 123) AND PLYMOUTH STREET	5	STBG	\$2,523,420	\$2,523,420	\$2,018,736	\$504,684	14.06	66.5	Brockton	 \$10,432,800; MPO Evaluation Score = 61 a) Construction; b) Total Project Cost = \$2,523,420 w/ \$2,523,420 of STBG funding; d) MPO score 44.06
icycle an	d Pedestrian			SIREEI				\$7,331,040	\$5,864,832	\$1,466,208				MPO scole 44.06
•	607738	Boston Region	Bedford	BEDFORD- MINUTEMAN BIKEWAY EXTENSION, FROM LOOMIS STREET TO THE CONCORD T.L.	4	CMAQ	\$7,331,040	\$6,489,964	\$5,191,971	\$1,297,993	47	29	Bedford	Construction; CMAQ+TAP Total Cost = \$7,331,040; MPO Evaluation Score = 47; TAP Proponent = Bedford
2023	607738	Boston Region	Bedford	BEDFORD- MINUTEMAN BIKEWAY EXTENSION, FROM LOOMIS STREET TO THE CONCORD T.L.	4	TAP	\$7,331,040	\$841,076	\$672,861	\$168,215 ·	47	29	Bedford	Construction; CMAQ+TAP Total Cost = \$7,331,040; MPO Evaluation Score = 47; TAP Proponent = Bedford
ntersectio	n Improveme	nts						\$18,081,390	\$14,636,361	\$3,445,029			1	Troponent - Dediord
2023	606895	Pioneer Valley	Granby	GRANBY- IMPROVEMENTS @ 2 LOCATIONS ON ROUTE 202: SCHOOL STREET & FIVE CORNERS	2	HSIP	\$3,512,775	\$1,000,000	\$900,000	\$100,000 4	12	62.5	MassDOT	Construction / (YOE \$3,512,775) / 42 TEC / 75% STBG, HSIP
2023	606895	Pioneer Valley	Granby	GRANBY- IMPROVEMENTS @ 2 LOCATIONS ON ROUTE 202: SCHOOL STREET & FIVE CORNERS	2	STBG	\$3,512,775	\$2,512,775	\$2,010,220	\$502,555 4	12	62.5	MassDOT	Construction / (YOE \$3,512,775) / 42 TEC / 75% STBG, HSIP
2023	607397	Cape Cod	Wellfleet	WELLFLEET- INTERSECTION IMPROVEMENTS & RELATED WORK AT ROUTE 6 & MAIN STREET	5	CMAQ	\$6,484,158	\$1,146,285	\$917,028	\$229,257	33	57	Wellfleet	Municipality is TAP proponent; RSA completed CMAQ analysis to be completed
2023	607397	Cape Cod	Wellfleet	WELLFLEET- INTERSECTION IMPROVEMENTS & RELATED WORK AT ROUTE 6 & MAIN STREET	5	HSIP	\$6,484,158	\$458,514	\$412,663	\$45,851 8	33	57	Wellfleet	Municipality is TAP proponent; RSA completed CMAQ analysis to be completed
2023	607397	Cape Cod	Wellfleet	WELLFLEET- INTERSECTION IMPROVEMENTS & RELATED WORK AT ROUTE 6 & MAIN STREET	5	STBG	\$6,484,158	\$4,673,550	\$3,738,840	\$934,710	33	57	Wellfleet	Municipality is TAP proponent; RSA completed CMAQ analysis to be completed
2023	607397	Cape Cod	Wellfleet	WELLFLEET- INTERSECTION IMPROVEMENTS & RELATED WORK AT ROUTE 6 & MAIN STREET	5	TAP	\$6,484,158	\$205,809	\$164,647	\$41,162	33	57	Wellfleet	Municipality is TAP proponent; RSA completed CMAQ analysis to be completed
2023	608279	Old Colony	Stoughton	STOUGHTON- INTERSECTION IMPROVEMENTS AND RELATED WORK AT CENTRAL STREET, CANTON STREET AND TOSCA DRIVE	5	STBG	\$3,799,916	\$3,799,916	\$3,039,933	\$759,983 4	13.22	60.5	Stoughton	a) Construction; b) Total Project Cost = \$3,799,916 w/ \$2,660,030 of STBG funding, ar \$1,139,886 of CMAQ funding,; d) MPO score 43.22
2023	608414	Franklin Region	Greenfield	GREENFIELD- INTERSECTION IMPROVEMENTS AT TWO LOCATIONS, ROUTE 2 AND COLRAIN ROAD & ROUTE 2 AND BIG Y ENTRANCE	2	HSIP	\$2,248,369	\$253,975	\$228,578	\$25,398	9.2	56.5	MassDOT	Construction; total project cost of \$2,081,823 inflated 4% per year. Funding source HSIP & STBG. TEC score 9.2.
2023	608414	Franklin Region	Greenfield	GREENFIELD- INTERSECTION IMPROVEMENTS AT TWO LOCATIONS, ROUTE 2 AND COLRAIN ROAD & ROUTE 2 AND BIG Y ENTRANCE	2	STBG	\$2,248,369	\$1,994,394	\$1,595,515	\$398,879 \$	9.2	56.5	MassDOT	Construction; total project cost of \$2,081,823 inflated 4% per year. Funding source HSIP & STBG. TEC score 9.2.
2023	608889	Boston Region	Framingham	FRAMINGHAM- TRAFFIC SIGNAL INSTALLATION AT EDGELL ROAD AT CENTRAL STREET	3	CMAQ	\$2,036,172	\$1,680,000	\$1,344,000	\$336,000 4	11	42	Framingham	Construction; CMAQ+STBG Total Cost = \$2,036,172; MPO Evaluation Score = 41
2023	608889	Boston Region	Framingham	FRAMINGHAM- TRAFFIC SIGNAL INSTALLATION AT EDGELL ROAD AT CENTRAL STREET	3	STBG	\$2,036,172	\$356,172	\$284,938	\$71,234 4	41	42	Framingham	Construction; CMAQ+STBG Total Cost = \$2,036,172; MPO Evaluation Score = 41
ransit Gr	ant Program							\$2,000,000	\$1,600,000	\$400,000				
	S10782	Boston Region		COMMUNITY CONNECTIONS PROGRAM		CMAQ	\$8,320,000	\$2,000,000	\$1,600,000	\$400,000 I	N/A		Regionwide	Planning, Design, or Construction; Set Aside for
	tate Pavemer	U	·			·		\$10,937,909	\$8,750,327	\$2,187,582				
2023	608535	Southeastern Mass	New Bedford	NEW BEDFORD- CORRIDOR IMPROVEMENTS AND RELATED WORK ON COUNTY STREET FROM NELSON STREET TO UNION STREET	5	STBG	\$10,937,910	\$10,937,909	\$8,750,327	\$2,187,582 \$	55	43	New Bedford	a) Construction; b) Total Cost = \$10,937,909 STBG; d) EC Score 55 of 100; i) Status Pre 25%
Section 1E	/ Earmark or	Discretionary Gra	ant Funded Projec					\$51,607,808	\$41,286,246	\$10,321,562		·		
	iscretionary							\$51,607,808	\$41,286,246	\$10,321,562				



								Total			MPO			STIP: 2021 - 2025 (D)
Year	MassDOT Project ID	MPO	Municipality	MassDOT Project Description	District	Funding Source	Adjusted TFPC	Total Programmed Funds	Federal Funds	Non Federal Funds	MPO Project Sco Score		s Proponent	Other Information
2023	606476	Boston Region	Boston	BOSTON- ROADWAY, CEILING & WALL RECONSTRUCTION, NEW JET FANS, AND OTHER CONTROL SYSTEMS IN SUMNER TUNNEL	6	NHPP-E	\$121,677,818	\$11,607,808	\$9,286,246	\$2,321,562			MassDOT	Construction; NHPP+HSIP+Other Federal Aid Total Cost = \$126,544,931; Total MPO Contribution = \$22,115,687; AC schedule over 3 years (2021-2023). MPO funding now has 2-
2023	607977	Boston Region	Multiple	HOPKINTON- WESTBOROUGH- RECONSTRUCTION OF I-90/I-495 INTERCHANGE	3	HIP-BR	\$292,472,518	\$40,000,000	\$32,000,000	\$8,000,000			MassDOT	Project ACd over 2022-2027. TFPC = \$270,807,887. Total Construction Cost = \$395M. HIP-BR = \$40M, NHPP-I =
		itized Reliability Pro	ojects					\$306,515,197	\$249,226,292	\$57,288,905	, i i i i i i i i i i i i i i i i i i i	i i i i i i i i i i i i i i i i i i i		
-	-system NHS							\$137,738,910						
2023	604952	Boston Region	Multiple	LYNN- SAUGUS- BRIDGE REPLACEMENT, L-18- 016=S-05-008, ROUTE 107 OVER THE SAUGUS RIVER (AKA - BELDEN G. BLY BRIDGE)	4	NHPP	\$98,962,749	\$18,481,507	\$14,785,206	\$3,696,301			MassDOT	Project ACd over 2019-2023.
2023	605306	Merrimack Valley	Haverhill	HAVERHILL- BRIDGE REPLACEMENT, H-12-039, I- 495 (NB & SB) OVER MERRIMACK RIVER	4	NHPP	\$108,833,832	\$12,994,233	\$10,395,386	\$2,598,847			MassDOT	Project ACd over 2018-2023.
2023	605843	Berkshire Region	North Adams	NORTH ADAMS- BRIDGE REPLACEMENT, N-14- 016, ROUTE 2 OVER THE HOOSIC RIVER	1	NHPP	\$18,313,074	\$18,313,074	\$14,650,459	\$3,662,615			MassDOT	
2023	606527	Southeastern Mass	New Bedford	NEW BEDFORD- SUPERSTRUCTURE REPLACEMENT, N-06-020, I-195 (EB & WB) RAMP C & F OVER ST 18, COUNTY STREET, STATE STREET, MASS COASTAL RAILROAD, PURCHASE STREET, WELD STREET, INCLUDES REPLACING N 06-046, I-195 (EB) RAMP F OVER WELD STREET	5	NHPP	\$130,624,180	\$18,799,517	\$15,039,614	\$3,759,903			MassDOT	Project ACd over 2023-2027.
2023	606552	Pioneer Valley	Northampton	NORTHAMPTON- BRIDGE REPLACEMENT, N-19- 059, I-91 OVER US ROUTE 5 AND B&MRR, BRIDGE REPLACEMENT, N-19-060, I-91 OVER HOCKANUM ROAD AND IMPROVEMENTS TO I- 91/INTERCHANGE 18	2	NHPP	\$62,840,228	\$9,861,497	\$7,889,198	\$1,972,299			MassDOT	AC'd over 2020-2024; TFPC: \$60,423,296; NHPP + HIP Bridge (2019)
2023	606902	Boston Region	Boston	BOSTON- BRIDGE RECONSTRUCTION/REHAB, B- 16-181, WEST ROXBURY PARKWAY OVER MBTA	6	NHPP	\$6,899,839	\$6,899,839	\$5,519,871	\$1,379,968			MassDOT	
2023	608189	Montachusett	Fitchburg	FITCHBURG- BRIDGE REPLACEMENT AND RELATED WORK, F-04-017, WATER STREET (STATE 2A) OVER BOULDER DRIVE AND PANAM RAILROAD & F-04-018, WATER STREET (ROUTE 12) OVER NORTH NASHUA RIVER	3	NHPP	\$21,643,187	\$21,643,187	\$17,314,550	\$4,328,637			MassDOT	
2023	609165	Southeastern Mass	Attleboro	ATTLEBORO- BRIDGE REPLACEMENT, A-16- 062(3UL), INTERSTATE 295 RAMP OVER TEN MILE RIVER	5	NHPP	\$3,209,501	\$3,209,501	\$2,567,601	\$641,900			MassDOT	
2023	609409	Pioneer Valley	Springfield	SPRINGFIELD- BRIDGE REPLACEMENT, S-24-016, ARMORY STREET OVER CSX MAINLINE & S-24- 026, ARMORY STREET OVER ABANDONED CSX	2	NHPP	\$9,670,914	\$9,670,914	\$7,736,731	\$1,934,183			MassDOT	
2023	609466	Merrimack Valley	Haverhill	HAVERHILL- BRIDGE REPLACEMENT, H-12-040, I- 495 (NB & SB) OVER MERRIMACK RIVER	4	NHPP	\$99,783,090	\$17,865,641	\$14,292,513	\$3,573,128			MassDOT	Project ACd over 2023-2026.
Bridge Of	-system				1		1	\$35,599,610	\$28,479,688	\$7,119,922				
2023	603796	Southeastern Mass	Mansfield	MANSFIELD- BRIDGE REPLACEMENT, M-03-003 & M-03-045, BALCOM STREET OVER THE WADING RIVER	5	STBG-BR-Off	\$829,440	\$829,440	\$663,552	\$165,888			MassDOT	
2023	608634	Franklin Region	Deerfield	DEERFIELD- BRIDGE PRESERVATION D-06-001, UPPER ROAD OVER DEERFIELD RIVER	2	STBG-BR-Off	\$7,706,070	\$7,706,070	\$6,164,856	\$1,541,214			MassDOT	
	608847	Pioneer Valley	Wales	HOLLAND ROAD OVER WALES BROOK	2	STBG-BR-Off		\$1,123,304	\$898,643				MassDOT	
	608857	Berkshire Region	Cheshire	CHESHIRE- BRIDGE REPLACEMENT, C-10-002, SAND MILL ROAD OVER DRY BROOK	1	STBG-BR-Off		\$2,465,056	\$1,972,045				MassDOT	
2023	609072	Berkshire Region	Williamstown	WILLIAMSTOWN- BRIDGE REPLACEMENT, W-37- 010, MAIN STREET OVER HEMLOCK BROOK	1	STBG-BR-Off	\$2,602,962	\$2,602,962	\$2,082,370	\$520,592			MassDOT	
	609074	Berkshire Region	Monterey	MONTEREY- BRIDGE REPLACEMENT, M-29-001, CURTIS ROAD OVER KONKAPOT RIVER	1	STBG-BR-Off		\$1,200,792	\$960,634	\$240,158			MassDOT	
2023	609078	Berkshire Region	New Marlborough	NEW MARLBOROUGH- BRIDGE REPLACEMENT, N- 08-020, KEYES HILL ROAD OVER UMPACHENE RIVER	- 1	STBG-BR-Off	\$2,802,504	\$2,802,504	\$2,242,003	\$560,501			MassDOT	
2023	609120	Pioneer Valley	Ludlow	LUDLOW- BRIDGE REPLACEMENT, L-16-026, PINEY LANE OVER BROAD BROOK	2	STBG-BR-Off	\$577,584	\$577,584	\$462,067				MassDOT	
2023	609185	Central Mass	Worcester	WORCESTER- BRIDGE RECONSTRUCTION OF W- 44-083, HARRISION STREET OVER I-290 & W-44- 093, LAUREL STREET OVER I-290	3	STBG-BR-Off	\$14,614,896	\$14,614,896	\$11,691,917	\$2,922,979			MassDOT	Construction, Total Project Cost = \$14,614,896, Design Status = Approved, YOE = 8%



Bridge On-system Non-N 2023 608197 2023 609082	MPO Montachusett IHS Boston Region	Municipality Hubbardston	MassDOT Project Description HUBBARDSTON- BRIDGE REPLACEMENT, H-24-	District	Funding Source	Adjusted TFPC	Total Programmed	Federal Funds	Non Federal	MPO Project	PSAC Score	Earmark Details	Proponent	Other Information
Bridge On-system Non-N 2023 608197 2023 609082	IHS	Hubbardston		1			Funds		Funds	Score	Score			
2023 608197 2023 609082			003, WILLIAMSVILLE ROAD OVER THE BURNSHIRT BROOK	3	STBG-BR-Off	\$1,677,002	\$1,677,002	\$1,341,602	\$335,400				MassDOT	
2023 609082	Boston Region		Borrioning Brook			1	\$10,970,982	\$8,776,786	\$2,194,196					
		Boston	BOSTON- BRIDGE REHABILITATION, B-16-107, CANTERBURY STREET OVER AMTRAK RAILROAD	6	NHPP	\$4,678,193	\$4,678,193	\$3,742,554	\$935,639				MassDOT	
2002 000170	Franklin Region	Conway	CONWAY- BRIDGE REPLACEMENT, C-20-004,	1	NHPP	\$3,996,968	\$3,996,968	\$3,197,574	\$799,394				MassDOT	
	Central Mass	Spencer	NORTH POLAND ROAD OVER POLAND BROOK SPENCER- BRIDGE REPLACEMENT, S-23-012,	2	NHPP	\$2,295,821	\$2,295,821	\$1,836,657	\$459,164				MassDOT	Construction, Total Project Cost = \$2,295,82
2023 609179	Central Mass	Spencer	NORTH SPENCER ROAD (ROUTE 31) OVER THE SEVEN MILE RIVER	3	NDFF	φ2,293,021	φ Ζ,Ζ9 Ο,ΟΖΙ	φ1,030,037	\$459,104				MassDOT	Design Status = Approved, YOE = 8%
on-Interstate Pavement	t						\$65,909,269	\$52,727,415	\$13,181,854					
2023 604209	Pioneer Valley	Multiple	HOLYOKE- WEST SPRINGFIELD- REHABILITATION OF ROUTE 5 (RIVERDALE ROAD), FROM I-91 (INTERCHANGE 13) TO MAIN STREET IN HOLYOKE & FROM ELM STREET TO NORTH ELM STREET IN WEST SPRINGFIELD (3.2 MILES)		NHPP	\$15,122,574	\$15,122,574	\$12,098,059	\$3,024,515		65.5		MassDOT	
2023 608264	Cape Cod	Yarmouth	YARMOUTH- RESURFACING AND RELATED WORK ON ROUTE 28	5	NHPP	\$13,154,423	\$7,870,797	\$6,296,638	\$1,574,159	62			MassDOT	
2023 608489	Pioneer Valley	Wilbraham	WORK ON ROUTE 28 WILBRAHAM- RESURFACING AND RELATED WORK ON ROUTE 20	2	NHPP	\$8,569,800	\$8,569,800	\$6,855,840	\$1,713,960				MassDOT	
2023 608490	Central Mass	Upton	UPTON- RESURFACING AND RELATED WORK ON ROUTE 140	3	NHPP	\$6,695,136	\$6,695,136	\$5,356,109	\$1,339,027				MassDOT	Construction, Total Project Cost = \$6,695,136 Design Status = Approved, YOE = 8%
2023 608498	Boston Region	Multiple	HINGHAM- WEYMOUTH- BRAINTREE- RESURFACING AND RELATED WORK ON ROUTE 53	6	NHPP	\$7,452,000	\$7,452,000	\$5,961,600	\$1,490,400				MassDOT	
2023 608814	Central Mass	Multiple	SPENCER- EAST BROOKFIELD- RESURFACING AND RELATED WORK ON ROUTE 9	3	NHPP	\$8,197,200	\$8,197,200	\$6,557,760	\$1,639,440				MassDOT	Construction, Total Project Cost = \$8,197,200 Design Status = Approved, YOE = 8%
2023 609098	Cape Cod	Wellfleet	WELLFLEET- PAVEMENT PRESERVATION AND RELATED WORK ON ROUTE 6	5	NHPP	\$12,001,762	\$12,001,762	\$9,601,410	\$2,400,352	67			MassDOT	
idge Systematic Mainte	enance						\$9,481,144	\$7,584,915	\$1,896,229					
2023 608609	Boston Region	Multiple	NEWTON- WESTWOOD- STEEL SUPERSTRUCTURE CLEANING (FULL REMOVAL) AND PAINTING OF 2 BRIDGES: N-12-056 & W-31- 006	6	NHPP	\$2,314,286	\$2,314,286	\$1,851,429	\$462,857				MassDOT	
2023 608649	Franklin Region	Colrain	COLRAIN- BRIDGE DECK PRESERVATION, C-18- 010 & C-18-012, ROUTE 112 OVER THE NORTH RIVER	1	NHPP	\$522,201	\$522,201	\$417,761	\$104,440				MassDOT	
2023 609023	Statewide		DISTRICT 2- SYSTEMATIC BRIDGE MAINTENANCE AT VARIOUS LOCATIONS (2023)	2	NHPP	\$1,663,416	\$1,663,416	\$1,330,733	\$332,683					
2023 609037	Statewide		DISTRICT 5- SYSTEMATIC BRIDGE PRESERVATION ALONG THE I-195 CORRIDOR	5	NHPP	\$1,609,956	\$1,609,956	\$1,287,965	\$321,991					
2023 609040	Statewide		DISTRICT 3- SYSTEMATIC BRIDGE MAINTENANCE AT VARIOUS LOCATIONS	3	NHPP	\$1,387,886	\$1,387,886	\$1,110,309	\$277,577					
2023 610783	Statewide		DISTRICT 4- SYSTEMATIC BRIDGE MAINTENANCE AT VARIOUS LOCATIONS	4	NHPP	\$1,983,399	\$1,983,399	\$1,586,719	\$396,680					
afety Improvements	D			0		A	\$19,794,197	\$17,290,972	\$2,503,225				0	
2023 608565	Pioneer Valley	Springfield	SPRINGFIELD- IMPROVEMENTS ON ST. JAMES AVENUE AT ST. JAMES BOULEVARD AND CAREW STREET	2	HSIP	\$5,874,552	\$5,874,552	\$5,287,097	\$587,455				Springfield	
2023 608934	Southeastern Mass	Plainville	PLAINVILLE- INTERSECTION IMPROVEMENTS AT WASHINGTON STREET (ROUTE 1) AND GEORGE STREET	5	HSIP	\$3,240,000	\$2,207,011	\$1,986,310	\$220,701				MassDOT	
2023 609053	Boston Region	Multiple	CANTON- DEDHAM- NORWOOD- HIGHWAY LIGHTING IMPROVEMENTS AT I-93 & I-95/128	6	NHPP	\$5,238,054	\$5,238,054	\$4,190,443	\$1,047,611				MassDOT	
2023 609062	Statewide	Multiple	WORCESTER- LEOMINSTER- GUIDE AND TRAFFIC SIGN REPLACEMENT ON INTERSTATE 190	3	HSIP	\$3,382,279	\$3,382,279	\$3,044,051	\$338,228					
2023 609063	Southeastern Mass	Multiple	ATTLEBORO- NORTH ATTLEBORUGH- GUIDE AND TRAFFIC SIGN REPLACEMENT ON INTERSTATE 295	5	HSIP	\$392,407	\$392,407	\$353,166	\$39,241				MassDOT	
2023 609064	Statewide	Multiple	WAREHAM TO BOURNE- GUIDE AND TRAFFIC SIGN REPLACEMENT ON ROUTE 25	5	HSIP	\$431,895	\$431,895	\$388,706	\$43,190					
2023 610794	Statewide		STATEWIDE- SYSTEMIC COUNTERMEASURES FOR SHSP IMPLEMENTATION (PEDESTRIAN AND BICYCLE SAFETY)		HSIP	\$1,619,999	\$1,619,999	\$1,457,999	\$162,000					
2023 S10717	Statewide	Multiple	STRATEGIC HIGHWAY SAFETY PLAN UPDATE		HSIP	\$648,000	\$648,000	\$583,200	\$64,800					



										1120				STIP: 2021 - 2025 (
Year MassD Projec		Municipality	MassDOT Project Description	District	Funding Source	Adjusted TFPC	Total Programmed Funds	Federal Funds	Non Federal Funds	MPO Project Score	PSAC Score	Earmark Details	Proponent	Other Information
terstate Pavemer							\$25,585,201	\$23,026,681	\$2,558,520					
2023 608827	Southeastern Mass	Multiple	NORTH ATTLEBOROUGH- ATTLEBORO- INTERSTATE MAINTENANCE AND RELATED WORK ON I-295	5	NHPP-I	\$9,180,864	\$9,180,864	\$8,262,778	\$918,086				MassDOT	
2023 609099	Statewide	Multiple		3	NHPP-I	\$16,404,337	\$16,404,337	\$14,763,903	\$1,640,434					
oadway Improven	ments		WORK ON 1-435				\$1,435,884	\$1,148,707	\$287,177					
2023 610801	Southeastern Mass	Somerset	SOMERSET- STORMWATER IMPROVEMENTS ALONG ROUTE I-195 FOR MOUNT HOPE BAY	5	STBG	\$924,763	\$924,763	\$739,810	\$184,953				MassDOT	
2023 610806	Statewide		DISTRICT 6- BOSTON INNER HARBOR STORMWATER IMPROVEMENTS	6	STBG	\$511,121	\$511,121	\$408,897	\$102,224					
	Prioritized Modernization	on Projects					\$96,632,266	\$80,405,296	\$16,226,970					
oadway Reconstr							\$68,168,463	\$55,878,973	\$12,289,490					
2023 602659	Central Mass	Multiple	CHARLTON- OXFORD- RECONSTRUCTION ON ROUTE 20, FROM RICHARDSON'S CORNER EASTERLY TO ROUTE 12, INCLUDES REHAB OF C- 06-023 & REPLACEMENT OF O-06-002	3	NHPP	\$74,197,812	\$25,000,000	\$20,000,000	\$5,000,000	22	50.3		MassDOT	Construction, Total Project Cost = \$74,197,81 Project is AC'd between 2022 and 2024, Desig Status = 25%, 4% YOE
2023 606476	Boston Region	Boston	BOSTON- ROADWAY, CEILING & WALL RECONSTRUCTION, NEW JET FANS, AND OTHER CONTROL SYSTEMS IN SUMNER TUNNEL	6	NHPP	\$121,677,818	\$5,261,993	\$4,209,594	\$1,052,399	N/A			MassDOT	Construction; NHPP+HSIP+Other Federal Aid Total Cost = \$126,544,931; Total MPO Contribution = \$22,115,687; AC schedule over
2023 607977	Boston Region	Multiple	HOPKINTON- WESTBOROUGH- RECONSTRUCTION OF I-90/I-495 INTERCHANGE	3	NFP-I	\$281,640,202	\$13,442,026	\$12,097,823	\$1,344,203				MassDOT	years (2021-2023). MPO funding now has 2- Project ACd over 2022-2027. TFPC = \$270,807,887. Total Construction Cost = \$395M. HIP-BR = \$40M, NHPP-I =
2023 608049	Southeastern Mass	Fall River	FALL RIVER- CORRIDOR IMPROVEMENTS ON ROUTE 79/DAVOL STREET	5	NHPP	\$101,699,000	\$20,000,000	\$16,000,000	\$4,000,000				MassDOT	Project ACd over 2022-2026. TFPC= \$101,699,000
2023 609510	Northern Middlesex	Dracut	DRACUT- IMPROVEMENTS AT GEORGE ENGLESBY ELEMENTARY SCHOOL (SRTS)	4	TAP	\$1,074,708	\$1,074,708	\$859,766	\$214,942	8.00			Dracut	N/A
2023 609517	Pioneer Valley	Longmeadow	LONGMEADOW- BLUEBERRY HILL ELEMENTARY SCHOOL IMPROVEMENTS (SRTS)	2	TAP	\$378,145	\$378,145	\$302,516	\$75,629		29.5		Longmeadow	
2023 609518	Southeastern Mass	Fairhaven	FAIRHAVEN- LEROY WOOD ELEMENTARY SCHOOL IMPROVEMENTS (SRTS)	5	ТАР	\$862,958	\$862,958	\$690,366	\$172,592				Fairhaven	
2023 609530	Boston Region	Medway	MEDWAY- HOLLISTON STREET AND CASSIDY LANE IMPROVEMENTS (SRTS)	3	TAP	\$1,154,817	\$1,154,817	\$923,854	\$230,963				Medway	
2023 610533	Nantucket	Nantucket	NANTUCKET- NANTUCKET MIDDLE SCHOOL/HIGH SCHOOL COMPLEX IMPROVEMENTS (SRTS)	5	TAP	\$993,816	\$993,816	\$795,053	\$198,763					
tersection Improv	/ements						\$17,552,803	\$15,797,523	\$1,755,280					
2023 608560	Pioneer Valley	Springfield	SPRINGFIELD- IMPROVEMENTS ON ST. JAMES	2	HSIP	\$2,059,321	\$2,059,321	\$1,853,389	\$205,932		75.5		MassDOT	
2023 608562	Boston Region	Somerville	AVENUE AT TAPLEY STREET SOMERVILLE- SIGNAL AND INTERSECTION	4	HSIP	\$5,065,319	\$5,065,319	\$4,558,787	\$506,532		68		MassDOT	
			IMPROVEMENT ON I-93 AT MYSTIC AVENUE AND MCGRATH HIGHWAY (TOP 200 CRASH LOCATION)											
2023 608564	Statewide	Watertown	WATERTOWN- INTERSECTION IMPROVEMENTS AT ROUTE 16 AND GALEN STREET	6	HSIP	\$2,592,000	\$2,592,000	\$2,332,800	\$259,200					
2023 608566	Statewide	Marlborough	MARLBOROUGH- IMPROVEMENTS AT ROUTE 20 (EAST MAIN STREET) AT CURTIS AVENUE	3	HSIP	\$3,196,800	\$3,196,800	\$2,877,120	\$319,680					
2023 608774	Northern Middlesex	Multiple	LOWELL-TEWKSBURY- ROUTE 38 INTERSECTION IMPROVEMENTS	4	HSIP	\$3,606,374	\$3,606,374	\$3,245,737	\$360,637	6.27			MassDOT	N/A
2023 608934	Southeastern Mass	Plainville	PLAINVILLE- INTERSECTION IMPROVEMENTS AT WASHINGTON STREET (ROUTE 1) AND GEORGE STREET	5	HSIP	\$3,240,000	\$1,032,989	\$929,690	\$103,299				MassDOT	
telligent Transpor	rtation Systems						\$9,347,905	\$7,478,324	\$1,869,581					
2023 609086	Statewide		STATEWIDE- INTELLIGENT TRANSPORTATION SYSTEMS (PLACEHOLDER 2023)		NHPP	\$10,095,737	\$9,347,905	\$7,478,324	\$1,869,581					
DA Retrofits							\$1,563,095	\$1,250,476	\$312,619					
2023 609177	Statewide		DISTRICT 4- ADA RETROFITS AT VARIOUS	4	STBG	\$571,050	\$571,050	\$456,840	\$114,210					
2023 609178	Statewide		DISTRICT 6- ADA RETROFITS AT VARIOUS LOCATIONS	6	STBG	\$992,045	\$992,045	\$793,636	\$198,409 \$6,751,591					
icycle and Pedest	Prioritized Expansion F						\$33,757,904 \$33,757,904	\$27,006,323 \$27,006,323	\$6,751,581 \$6,751,581					
2023 607398		Multiple	YARMOUTH- BARNSTABLE- CAPE COD RAIL TRAIL EXTENSION, INCLUDES NEW BRIDGE OVER WILLOW STREET & RAILROAD (PHASE III)	5	CMAQ	\$9,147,273		\$27,000,323 \$7,317,818		80			Yarmouth and Barnstable	CMAQ approved;
			YARMOUTH- RESURFACING AND RELATED		CMAQ		\$5,283,626			62			State	



															STIP: 2021 - 202
Year	MassDOT Project ID	MPO	Municipality	MassDOT Project Description	District	Funding Source	Adjusted TFPC	Total Programmed Funds	Federal Funds	Non Federal Funds	MPO Project Score	PSAC Score	Earmark Details	Proponent	Other Information
2023 60	08930	Merrimack Valley	Lawrence	LAWRENCE- LAWRENCE MANCHESTER RAIL CORRIDOR (LMRC) RAIL TRAIL	4	CMAQ	\$16,087,005	\$16,087,005	\$12,869,604	\$3,217,401	11.25			Lawrence	
2023 60	09108	Montachusett	Gardner	GARDNER- BIKE PATH BRIDGE CONSTRUCTION, NORTH CENTRAL PATHWAY OVER ROUTE 140	3	CMAQ	\$3,240,000	\$3,240,000	\$2,592,000	\$648,000		21		Gardner	
ection 3 / F	Planning/Adju	ustments/Pass-th	roughs					\$150,260,705	\$138,236,711	\$12,023,994					
ward Adjus	stments, Cha	ange Orders, etc.						\$15,321,920	\$12,383,683	\$2,938,237					
2023 S	10687	Statewide		Award Adjustments, change orders, etc. (FFY 2023)		STBG-BR-Off	\$16,546,989	\$810,944	\$648,755	\$162,189					
2023 S	10687	Statewide		Award Adjustments, change orders, etc. (FFY 2023)		CMAQ	\$16,546,989	\$608,208	\$486,566	\$121,642					
2023 S	10687	Statewide		Award Adjustments, change orders, etc. (FFY 2023)		HSIP	\$16,546,989	\$1,261,469	\$1,135,322	\$126,147					
2023 S	10687	Statewide		Award Adjustments, change orders, etc. (FFY 2023)		NHPP	\$16,546,989	\$10,208,466	\$8,166,773	\$2,041,693					
2023 S	10687	Statewide		Award Adjustments, change orders, etc. (FFY 2023)		STBG	\$16,546,989	\$2,230,097	\$1,784,078	\$446,019					
2023 S	10687	Statewide		Award Adjustments, change orders, etc. (FFY 2023)		TAP	\$16,546,989	\$202,736	\$162,189	\$40,547					
tate Planni	ng & Resear	rch						\$25,538,819	\$20,431,055	\$5,107,764					
2023 S	10694	Statewide		State Planning and Research Work Program I (SPR I), Planning (FFY 2024)		PL	\$20,023,536	\$18,540,311	\$14,832,249	\$3,708,062					
2023 S	10695	Statewide		State Planning and Research Work Program II (SPR II), Research (FFY 2024)		PL	\$7,558,389	\$6,998,508	\$5,598,806	\$1,399,702					
letropolitar	Planning							\$12,511,095	\$10,008,876	\$2,502,219					
2023 S	10704	Statewide		Metropolitan Planning (FFY 2024 UPWPs) - PL		PL	\$11,974,365	\$11,087,375	\$8,869,900	\$2,217,475					
2023 S	10705	Statewide		Metropolitan Planning (FFY 2024 UPWPs) - SPR		PL	\$1,537,132	\$1,423,720	\$1,138,976	\$284,744					
ecreationa								\$1,483,411	\$1,186,729	\$296,682					
2023 S	10728	Statewide		Recreational Trails (FFY 2023)		REC	\$1,602,084	\$1,483,411	\$1,186,729	\$296,682					
ailroad Gra	ade Crossing	js						\$2,222,222	\$1,777,778	\$444,444					
2023 S	10733	Statewide		Railroad Grade Crossings (FFY 2023)		RRHE	\$2,400,000	\$1,111,111	\$888,889	\$222,222					
2023 S	10733	Statewide		Railroad Grade Crossings (FFY 2023)		RRPD	\$2,400,000	\$1,111,111	\$888,889	\$222,222					
RTS Educa	ation							\$1,698,238	\$1,358,590	\$339,648					
2023 S	10738	Statewide		SRTS Education (FFY 2023)		TAP	\$1,834,097	\$1,698,238	\$1,358,590	\$339,648					
ansit Gran	nt Program							\$1,975,000	\$1,580,000	\$395,000					
2023 S	10743	Statewide		Transit Grant Program (FFY 2023)		TAP	\$2,133,000	\$1,975,000	\$1,580,000	\$395,000					
BP GANS	Repayment							\$89,510,000	\$89,510,000	\$0					
2023 S	10774	Statewide		ABP GANS FFY 2023		NHPP-G	\$96,670,800	\$89,510,000	\$89,510,000	\$0					



								Tatal			MDO				STIP: 2021 - 2025 (I
Year	MassDOT Project ID	MPO	Municipality	MassDOT Project Description	District	Funding Source	Adjusted TFPC	Total Programmed Funds	Federal Funds	Non Federal Funds	MPO Project Score	PSAC Score	Earmark Details	Proponent	Other Information
deral Fis	scal Year 2024	Ļ						\$843,308,619	\$704,001,675	\$139,306,944					
		Prioritized Projects	;					\$250,288,974	\$201,631,241	\$48,657,733					
	Reconstruction							\$197,353,129	\$158,774,577	\$38,578,552					
2024	602659	Central Mass	Multiple	CHARLTON- OXFORD- RECONSTRUCTION ON ROUTE 20, FROM RICHARDSON'S CORNER EASTERLY TO ROUTE 12, INCLUDES REHAB OF C- 06-023 & REPLACEMENT OF O-06-002	3	HSIP	\$74,197,812	\$1,560,000	\$1,404,000	\$156,000	22	50.3		MassDOT	Construction, Total Project Cost = \$74,197,812 Project is AC'd between 2022 and 2024, Desig Status = 25%, 4% YOE
2024	603371	Franklin Region	Orange	ORANGE- RECONSTRUCTION OF NORTH MAIN STREET, FROM SCHOOL STREET TO LINCOLN AVENUE (0.4 MILES) INCL RELOCATION OF FALL HILL BROOK CULVERT	2	STBG	\$6,512,094	\$6,512,094	\$5,209,675	\$1,302,419	10.3	31		Orange	Construction; total project cost of \$5,814,370 inflated 4% per year. Funding source STBG. TEC score 10.3
2024		Berkshire Region	Pittsfield	PITTSFIELD- RECONSTRUCTION OF EAST STREET (ROUTE 9)	1	CMAQ	\$6,822,197	\$491,198	\$392,958	\$98,240	6 of 8	52		MassDOT	STBG + CMAQ; Total Project Cost = 6,822,19 YOE = 12%
2024	604003	Berkshire Region	Pittsfield	PITTSFIELD- RECONSTRUCTION OF EAST STREET (ROUTE 9)	1	STBG	\$6,822,197	\$6,330,998	\$5,064,798	\$1,266,200	6 of 8	52		MassDOT	STBG + CMAQ; Total Project Cost = 6,822,19 YOE = 12%
2024		Montachusett	Leominster	LEOMINSTER- RECONSTRUCTION/ REHABILITATION ON ROUTE 12 (CENTRAL STREET), INCLUDING REHABILITATION OF L-08- 022	3	CMAQ	\$14,345,666	\$1,183,517	\$946,814	\$236,703	38	55.5		MassDOT	Construction; Funding: STBG, CMAQ, HSIP, TAP; AC'd 3 Years (FFY 2023-2025)
2024	604499	Montachusett	Leominster	LEOMINSTER- RECONSTRUCTION/ REHABILITATION ON ROUTE 12 (CENTRAL STREET), INCLUDING REHABILITATION OF L-08-	3	HSIP	\$14,345,666	\$860,740	\$774,666	\$86,074	38	55.5		MassDOT	Construction; Funding: STBG, CMAQ, HSIP, TAP; AC'd 3 Years (FFY 2023-2025)
2024	604499	Montachusett	Leominster	022 LEOMINSTER- RECONSTRUCTION/ REHABILITATION ON ROUTE 12 (CENTRAL STREET), INCLUDING REHABILITATION OF L-08-	3	STBG	\$14,345,666	\$8,607,399	\$6,885,919	\$1,721,480	38	55.5		MassDOT	Construction; Funding: STBG, CMAQ, HSIP, TAP; AC'd 3 Years (FFY 2023-2025)
2024	604499	Montachusett	Leominster	022 LEOMINSTER- RECONSTRUCTION/ REHABILITATION ON ROUTE 12 (CENTRAL STREET), INCLUDING REHABILITATION OF L-08-	3	TAP	\$14,345,666	\$107,592	\$86,074	\$21,518	38	55.5		MassDOT	Construction; Funding: STBG, CMAQ, HSIP, TAP; AC'd 3 Years (FFY 2023-2025)
2024	605743	Boston Region	lpswich	022 IPSWICH- RESURFACING & RELATED WORK ON CENTRAL & SOUTH MAIN STREETS	4	STBG	\$3,104,609	\$2,585,059	\$2,068,047	\$517,012	47	40.5		Ipswich	Construction; STBG+TAP Total Cost = \$3,104,609; MPO Evaluation Score = 47; TAP
2024	605743	Boston Region	lpswich	IPSWICH- RESURFACING & RELATED WORK ON CENTRAL & SOUTH MAIN STREETS	4	TAP	\$3,104,609	\$519,550	\$415,640	\$103,910	47	40.5		Ipswich	Construction; STBG+TAP Total Cost = \$3,104,609; MPO Evaluation Score = 47; TAP
2024	606226	Boston Region	Boston	BOSTON- RECONSTRUCTION OF RUTHERFORD AVENUE, FROM CITY SQUARE TO SULLIVAN SQUARE	6	NHPP	\$146,377,974	\$8,500,000	\$6,800,000	\$1,700,000	59	51		Boston	Construction; NHPP+STBG+TAP Total Cost = \$146,377,974; AC schedule over 5 years (202 2026); Total funding in this TIP = \$111,685,27
2024	606226	Boston Region	Boston	BOSTON- RECONSTRUCTION OF RUTHERFORD AVENUE, FROM CITY SQUARE TO SULLIVAN SQUARE	6	STBG	\$146,377,974	\$17,491,547	\$13,993,238	\$3,498,309	59	51		Boston	Construction; NHPP+STBG+TAP Total Cost = \$146,377,974; AC schedule over 5 years (202 2026); Total funding in this TIP = \$111,685,27
2024	606226	Boston Region	Boston	BOSTON- RECONSTRUCTION OF RUTHERFORD AVENUE, FROM CITY SQUARE TO SULLIVAN SQUARE	6	TAP	\$146,377,974	\$1,000,000	\$800,000	\$200,000	59	51		Boston	Construction; NHPP+STBG+TAP Total Cost \$146,377,974; AC schedule over 5 years (202 2026); Total funding in this TIP = \$111,685,27
2024	606517	Central Mass	West Brookfield		2	STBG	\$6,674,490	\$6,674,490	\$5,339,592	\$1,334,898	10	32		West Brookfield	Construction, Total Project Cost = \$6,674,490 Design Status = 25%, YOE = 12%
2024	607403	Old Colony	Stoughton	STOUGHTON- CORRIDOR IMPROVEMENTS ON ROUTE 138	5	STBG	\$13,351,414	\$8,106,840	\$6,485,472	\$1,621,368	51.78	50		MassDOT	a) Construction; b) Total Project Cost = \$13,351,414 w/ \$13,351,414 of STBG funding
2024	607405	Cape Cod	Chatham	CHATHAM- INTERSECTION IMPROVEMENTS & RELATED WORK AT MAIN STREET (ROUTE 28), DEPOT ROAD, QUEEN ANNE ROAD AND CROWELL ROAD	5	CMAQ	\$3,048,976	\$0	\$0	\$0	78	46.5		Chatham	CMAQ analysis to be completed
2024	607405	Cape Cod	Chatham	CHATHAM- INTERSECTION IMPROVEMENTS & RELATED WORK AT MAIN STREET (ROUTE 28), DEPOT ROAD, QUEEN ANNE ROAD AND CROWELL ROAD	5	STBG	\$3,048,976	\$3,048,976	\$2,439,181	\$609,795	78	46.5		Chatham	CMAQ analysis to be completed
2024	608007	Boston Region	Multiple	COHASSET- SCITUATE- CORRIDOR IMPROVEMENTS AND RELATED WORK ON JUSTICE CUSHING HIGHWAY (ROUTE 3A), FROM BEECHWOOD STREET TO HENRY TURNER BAILEY ROAD	5	HSIP	\$8,971,635	\$1,500,000	\$1,350,000	\$150,000	37	40.5		MassDOT	Construction; HSIP+STBG+TAP Total Cost = \$8,971,636; MPO Evaluation Score = 37; TAP Proponent = MassDOT
		Boston Region		COHASSET- SCITUATE- CORRIDOR IMPROVEMENTS AND RELATED WORK ON JUSTICE CUSHING HIGHWAY (ROUTE 3A), FROM BEECHWOOD STREET TO HENRY TURNER BAILEY ROAD	5	STBG	\$8,971,635	\$7,331,403	\$5,865,122	\$1,466,281		40.5		MassDOT	Construction; HSIP+STBG+TAP Total Cost = \$8,971,636; MPO Evaluation Score = 37; TAI Proponent = MassDOT
2024	608007	Boston Region	Multiple	COHASSET- SCITUATE- CORRIDOR IMPROVEMENTS AND RELATED WORK ON JUSTICE CUSHING HIGHWAY (ROUTE 3A), FROM BEECHWOOD STREET TO HENRY TURNER BAILEY ROAD	5	TAP	\$8,971,635	\$140,232	\$112,186	\$28,046	37	40.5		MassDOT	Construction; HSIP+STBG+TAP Total Cost = \$8,971,636; MPO Evaluation Score = 37; TAP Proponent = MassDOT



Year	MassDOT Project ID	MPO	Municipality	MassDOT Project Description	District	Funding Source	Adjusted TFPC	•	Federal Funds	Non Federal Funds	MPO Project	PSAC Score	Earmark Details	Proponent	Other Information
2024	608051	Boston Region	Wilmington	WILMINGTON- RECONSTRUCTION ON ROUTE 38 (MAIN STREET), FROM ROUTE 62 TO THE	4	CMAQ	\$19,599,506	Funds \$6,000,000	\$4,800,000	\$1,200,000	Score 59	64		Wilmington	Construction; CMAQ+HSIP+STBG Total Cost \$19,599,506; MPO Evaluation Score = 59
2024	608051	Boston Region	Wilmington	WOBURN C.L. WILMINGTON- RECONSTRUCTION ON ROUTE 38 (MAIN STREET), FROM ROUTE 62 TO THE	4	HSIP	\$19,599,506	\$1,000,000	\$900,000	\$100,000	59	64		Wilmington	Construction; CMAQ+HSIP+STBG Total Cost \$19,599,506; MPO Evaluation Score = 59
2024	608051	Boston Region	Wilmington	WOBURN C.L. WILMINGTON- RECONSTRUCTION ON ROUTE 38 (MAIN STREET), FROM ROUTE 62 TO THE	4	STBG	\$19,599,506	\$12,599,506	\$10,079,605	\$2,519,901	59	64		Wilmington	Construction; CMAQ+HSIP+STBG Total Cost \$19,599,506; MPO Evaluation Score = 59
2024	608095	Merrimack Valley	North Andover	WOBURN C.L. NORTH ANDOVER- CORRIDOR IMPROVEMENTS ON ROUTE 114, BETWEEN ROUTE 125 (ANDOVER STREET) & STOP & SHOP DRIVEWAY	4	STBG	\$27,061,794	\$11,385,638	\$9,108,510	\$2,277,128	11.32			MassDOT	
2024	608374	Pioneer Valley	West Springfiel	d WEST SPRINGFIELD- RECONSTRUCTION OF MEMORIAL AVENUE (ROUTE 147), FROM COLONY ROAD TO THE MEMORIAL AVENUE ROTARY (1.4 MILES)	2	STBG	\$24,924,840	\$3,673,566	\$2,938,853	\$734,713	70	69		Municipality	Construction / (YOE \$24,924,840) 3 years of A funding FFY 2022 \$1,751,036 FFY2023 \$19,500,238 FFY2024 \$3,673,566 / 70 TEC 25% / STBG 75% due May
2024	608717	Pioneer Valley	Springfield	SPRINGFIELD- RECONSTRUCTION OF SUMNER AVENUE AT DICKINSON STREET AND BELMONT AVENUE (THE "X")	2	STBG	\$12,238,998	\$12,238,998	\$9,791,198	\$2,447,800	71	77.5		Municipality	Construction / YOE \$12,238,998) 70.5 TEC / 25% STBG, CMAQ, HSIP, TAP
2024	608737	Berkshire Region	Dalton	DALTON- RECONSTRUCTION OF DALTON DIVISION ROAD	1	STBG	\$11,074,560	\$2,327,234	\$1,861,787	\$465,447	6 of 8	43.3		Dalton	AC 1 of 2 \$2,327,234 in 2024; AC 2 of 2 \$8,747,326 in 2025; Total project cost =
2024	608742	Cape Cod	Multiple	DENNIS- HARWICH- RECONSTRUCTION & RELATED WORK ON MAIN STREET (ROUTE 28), FROM UPPER COUNTY ROAD TO THE HERRING RIVER BRIDGE	5	CMAQ	\$8,416,074	\$1,146,285	\$917,028	\$229,257	80	35.5		Dennis	Municipality is TAP proponent; CMAQ analysi to be completed
2024	608742	Cape Cod	Multiple	DENNIS- HARWICH- RECONSTRUCTION & RELATED WORK ON MAIN STREET (ROUTE 28), FROM UPPER COUNTY ROAD TO THE HERRING RIVER BRIDGE	5	STBG	\$8,416,074	\$7,063,980	\$5,651,184	\$1,412,796	80	35.5		Dennis	Municipality is TAP proponent; CMAQ analys to be completed
2024	608742	Cape Cod	Multiple	DENNIS- HARWICH- RECONSTRUCTION & RELATED WORK ON MAIN STREET (ROUTE 28), FROM UPPER COUNTY ROAD TO THE HERRING RIVER BRIDGE	5	ТАР	\$8,416,074	\$205,809	\$164,647	\$41,162	80	35.5		Dennis	Municipality is TAP proponent; CMAQ analys to be completed
2024	608753	Southeastern Mass	Taunton	TAUNTON- CORRIDOR IMPROVEMENTS AND RELATED WORK ON BROADWAY (ROUTE 138), FROM PURCHASE STREET TO JACKSON STREET (PHASE 2)	5	STBG	\$7,311,147	\$7,311,147	\$5,848,918	\$1,462,229	73	48.5		Taunton	a) Construction; b) Total Cost = \$7,311,147 STBG; d) EC Score 73 of 100; i) Status Pre 25%
2024	608944	Southeastern Mass	Mansfield	MANSFIELD- RECONSTRUCTION ON CHAUNCY STREET (ROUTE 106)	5	STBG	\$5,600,000	\$5,600,000	\$4,480,000	\$1,120,000	59	58		Mansfield	a) Construction; b) Total Cost = \$5,600,000 STBG; d) EC Score 59 of 100; i) Status Pre
	609054		Littleton	LITTLETON- RECONSTRUCTION OF FOSTER STREET	3	CMAQ	\$4,281,978	\$1,000,000	\$800,000	\$200,000		39.5		Littleton	Construction; CMAQ+TAP+STBG Total Cost \$4,281,978; MPO Evaluation Score = 38; TAI
	609054	Boston Region		LITTLETON- RECONSTRUCTION OF FOSTER STREET	3	STBG	\$4,281,978	\$2,781,978	\$2,225,582	\$556,396		39.5		Littleton	Construction; CMAQ+TAP+STBG Total Cost \$4,281,978; MPO Evaluation Score = 38; TAI
	609054	Boston Region		LITTLETON- RECONSTRUCTION OF FOSTER STREET	3	TAP	\$4,281,978	\$500,000	\$400,000	\$100,000		39.5		Littleton	Construction; CMAQ+TAP+STBG Total Cost \$4,281,978; MPO Evaluation Score = 38; TAI
2024	609219	Central Mass	Holden	HOLDEN- PAVEMENT REHABILITATION ON MAIN STREET, SHREWSBURY STREET AND DOYLE ROAD, FROM STATE POLICE BARRACKS TO BRATTLE STREET	3	CMAQ	\$9,385,718	\$1,314,001	\$1,051,201	\$262,800	17	52		Holden	Construction, CMAQ + STBG Total Project Co = \$9,385,718, Design Status = Approved, YO = 12%
2024	609219	Central Mass	Holden	HOLDEN- PAVEMENT REHABILITATION ON MAIN STREET, SHREWSBURY STREET AND DOYLE ROAD, FROM STATE POLICE BARRACKS TO BRATTLE STREET	3	STBG	\$9,385,718	\$8,071,717	\$6,457,374	\$1,614,343	17	52		Holden	Construction, CMAQ + STBG Total Project C = \$9,385,718, Design Status = Approved, YO = 12%
2024	609252	Boston Region	Lynn	LYNN- REHABILITATION OF ESSEX STREET	4	CMAQ	\$18,956,000	\$6,000,000	\$4,800,000	\$1,200,000	66	69		Lynn	Construction; CMAQ+HSIP+STBG Total Cos
	609252	Boston Region	3	LYNN- REHABILITATION OF ESSEX STREET	4	HSIP	\$18,956,000	\$4,000,000	\$3,600,000	\$400,000		69		Lynn	Construction; CMAQ+HSIP+STBG Total Cost
2024	609252	Boston Region	Lynn	LYNN- REHABILITATION OF ESSEX STREET	4	STBG	\$18,956,000	\$8,956,000	\$7,164,800	\$1,791,200	66	69		Lynn	Construction; CMAQ+HSIP+STBG Total Cos
	609287	Pioneer Valley	Worthington	WORTHINGTON- RECONSTRUCTION & RELATED WORK ON ROUTE 143 (PHASE II), FROM PERU T.L. TO COLD STREET	1	STBG	\$11,625,635	\$11,625,635	\$9,300,508	\$2,325,127		26.5		Worthington	Construction / (YOE \$11,625,635) / 41 TEC / 75% Project Phase I funded in FFY 2019 Tota project cost was \$16,300,000 / STBG
	n Improveme		M/reath and		F		¢40 700 050	\$27,749,120	\$22,707,284	\$5,041,836		EAF		MaasDOT	
	603739 603739	Boston Region Boston Region	Wrentham	WRENTHAM- CONSTRUCTION OF ROUTE I- 495/ROUTE 1A RAMPS WRENTHAM- CONSTRUCTION OF ROUTE I-	5	HSIP	\$16,786,952	\$2,500,000	\$2,250,000	\$250,000		54.5 54.5		MassDOT MassDOT	Construction; HSIP+STBG+TAP Total Cost = \$16,786,952; MPO Evaluation Score = 55; TA Construction; HSIP+STBG+TAP Total Cost =
	603739	Boston Region	Wrentham	495/ROUTE 1A RAMPS WRENTHAM- CONSTRUCTION OF ROUTE I-	5	TAP	\$16,786,952	\$13,786,952 \$500,000	\$11,029,562 \$400,000	\$2,757,390		54.5		MassDOT	\$16,786,952; MPO Evaluation Score = 55; TA Construction; HSIP+STBG+TAP Total Cost =
	608436	Boston Region		495/ROUTE 1A RAMPS ASHLAND- REHABILITATION AND RAIL CROSSING	3	STBG	\$10,780,952	\$300,000	\$400,000	\$263,268		23		Ashland	\$16,786,952; MPO Evaluation Score = 55; TA Construction; STBG Total Cost = \$1,316,339;
2024	000000	Doston Region		IMPROVEMENTS ON CHERRY STREET	5	0100	ψ1,010,000	ψ1,010,003	ψτ,000,071	Ψ200,200		20		, tomana	MPO Evaluation Score = 38
2024	608778	Central Mass	Southbridge	SOUTHBRIDGE- INTERSECTION IMPROVEMENTS AT CENTRAL STREET, FOSTER STREET, HOOK STREET AND HAMILTON STREET	3	CMAQ	\$4,582,437	\$1,832,974	\$1,466,379	\$366,595	14	62.5		Southbridge	Construction, CMAQ + HSIP + STBG Total Project Cost = \$4,582,437, Design Status = 25%, YOE = 12%



Year MassDOT	МРО	Municipality	MassDOT Project Description	District	Funding	Adjusted TFPC	Total Programmed	Federal Funds	Non Federal MPC	PSAC	Earmark Details	Proponent	Other Information
Project ID			· · ·		Source		Funds		Funds Scol	e Score			
2024 608778	Central Mass	Southbridge	SOUTHBRIDGE- INTERSECTION IMPROVEMENTS AT CENTRAL STREET, FOSTER STREET, HOOK STREET AND HAMILTON STREET	3	HSIP	\$4,582,437	\$916,488	\$824,839	\$91,649 14	62.5		Southbridge	Construction, CMAQ + HSIP + STBG Total Project Cost = \$4,582,437, Design Status = 25%, YOE = 12%
2024 608778	Central Mass	Southbridge	SOUTHBRIDGE- INTERSECTION IMPROVEMENTS AT CENTRAL STREET, FOSTER STREET, HOOK STREET AND HAMILTON STREET	3	STBG	\$4,582,437	\$1,832,975	\$1,466,380	\$366,595 14	62.5		Southbridge	Construction, CMAQ + HSIP + STBG Total Project Cost = \$4,582,437, Design Status = 25%, YOE = 12%
2024 609253	Boston Region	Wilmington	WILMINGTON- INTERSECTION IMPROVEMENTS AT LOWELL STREET (ROUTE 129) AND WOBURN STREET	4	CMAQ	\$5,063,392	\$3,400,000	\$2,720,000	\$680,000 53	59.5		Wilmington	Construction; CMAQ+HSIP Total Cost = \$5,063,392; MPO Evaluation Score = 53
2024 609253	Boston Region	Wilmington	WILMINGTON- INTERSECTION IMPROVEMENTS AT LOWELL STREET (ROUTE 129) AND WOBURN STREET	4	HSIP	\$5,063,392	\$1,663,392	\$1,497,053	\$166,339 53	59.5		Wilmington	Construction; CMAQ+HSIP Total Cost = \$5,063,392; MPO Evaluation Score = 53
cycle and Pedestrian	1						\$8,514,072	\$6,811,258	\$1,702,814				
2024 607825	Southeastern Mass	Wareham	WAREHAM- CONSTRUCTION OF BIKE LANES ALONG NARROWS ROAD AND A SHARED USE PATH ADJACENT TO MINOT AVENUE INCLUDING RELATED WORK	5	CMAQ	\$5,145,392	\$5,145,392	\$4,116,314	\$1,029,078 43	38.5		Wareham	a) Construction; b) Total Cost = \$5,145,392 - CMAQ d) EC Score 43 of 100; h) Project Proponent - Wareham; i) Status Pre 25%; TA Eligible, Anticipating CMAQ Eligibility
2024 609211	U U	Peabody	PEABODY- INDEPENDENCE GREENWAY EXTENSION	4	CMAQ	\$3,368,680	\$1,972,500	\$1,578,000	\$394,500 34	37		Peabody	Construction; CMAQ+TAP Total Cost = \$3,368,680; MPO Evaluation Score = 34; TAP
2024 609211	Boston Region	Peabody	PEABODY- INDEPENDENCE GREENWAY EXTENSION	4	TAP	\$3,368,680	\$1,396,180	\$1,116,944	\$279,236 34	37		Peabody	Construction; CMAQ+TAP Total Cost = \$3,368,680; MPO Evaluation Score = 34; TAP
ransit Grant Program					01446	A A AAA AAA	\$2,000,000	\$1,600,000	\$400,000				
2024 S10782	Boston Region		COMMUNITY CONNECTIONS PROGRAM		CMAQ	\$8,320,000	\$2,000,000	\$1,600,000	\$400,000 N/A			Regionwide	Planning, Design, or Construction; Set Aside f
toadway Improvements			WEATEADD DELIADULTATION OF BOOTON BOAT	2	0140	#0 504 505	\$10,388,407	\$8,310,726	\$2,077,681			Martin	
2024 609035 2024 609035	Northern Middlesex Northern	Westford Westford	WESTFORD- REHABILITATION OF BOSTON ROAD WESTFORD- REHABILITATION OF BOSTON ROAD		CMAQ	\$9,591,597	\$4,000,000	\$3,200,000	\$800,000 7.55			Westford Westford	
2024 609035	Middlesex Northern	Westford	WESTFORD- REHABILITATION OF BOSTON ROAD		TAP	\$9,591,597	\$5,309,688 \$281,909	\$4,247,750 \$225,527	\$1,061,938 7.55 \$56,382 7.55			Westford	
2024 609055	Middlesex Martha's	Tisbury	TISBURY- DRAINAGE IMPROVEMENTS ON STATE		STBG	\$9,591,597	\$281,909	\$637,448	\$159,362			Westiona	AC Years 1-2 (FFY 2024-2025); Total project
DA Retrofits	Vineyard	habury	HIGHWAY	5	0100	ψ1,101,077	\$4,284,246	\$3,427,397	\$856,849				cost: \$1,131,077. D5 waiting for final report
2024 610647	Southeastern	Wareham	WAREHAM- CORRIDOR IMPROVEMENTS ON	5	STBG	\$4,284,246	\$4,284,246	\$3,427,397	\$856,849 47			MassDOT	a) Construction; b) Total Cost = \$4,284,246
ection 2A / State Priori	Mass		ROUTE 6 AT SWIFTS BEACH ROAD				\$311,542,589	\$253,698,440	\$57,844,150				STBG; d) EC Score 47 of 100; i) Status Pre
ridge Off-system							\$35,399,534	\$28,319,627	\$7,079,907				
2024 602319	Franklin Region	Northfield	NORTHFIELD- BRIDGE REPLACEMENT, N-22-010, BIRNAM ROAD OVER MILL BROOK	2	STBG-BR-Off	\$4,559,620	\$4,559,620	\$3,647,696	\$911,924			MassDOT	
2024 608255	Boston Region	Stow	STOW- BRIDGE REPLACEMENT, S-29-011, BOX MILL ROAD OVER ELIZABETH BROOK	3	STBG-BR-Off	\$3,630,898	\$3,630,898	\$2,904,718	\$726,180			MassDOT	
2024 608640		Sutton	RECONSTRUCTION/REHABILITATION, S-33-004, CARRYING DEPOT STREET OVER THE BLACKSTONE RIVER	3	STBG-BR-Off	\$3,957,195	\$3,957,195	\$3,165,756	\$791,439			MassDOT	Construction, Total Project Cost = \$3,957,198 Design Status = Approved, YOE = 12%
2024 608846		Monson	MONSON- BRIDGE REPLACEMENT, M-27-015, OLD WALES ROAD OVER CONANT BROOK	2	STBG-BR-Off	\$2,208,857	\$2,208,857	\$1,767,086	\$441,771			MassDOT	
2024 608849	Franklin Region		LEVERETT- BRIDGE REPLACEMENT, L-09-003, MILLERS ROAD OVER ROARING BROOK	2	STBG-BR-Off		\$1,124,381	\$899,505	\$224,876			MassDOT	
2024 608855 2024 608862	Franklin Region	Southbridge	ROWE- BRIDGE REPLACEMENT, R-10-008, CYRUS STAGE ROAD OVER POTTER BROOK SOUTHBRIDGE- BRIDGE REPLACEMENT, S-21-	1	STBG-BR-Off STBG-BR-Off	\$1,960,627	\$1,960,627 \$4,354,572	\$1,568,502	\$392,125			MassDOT MassDOT	Construction, Total Project Cost = \$4,354,572
2024 000002	Central Mass	Southbridge	009, MILL STREET OVER THE MCKINSTRY BROOK	5	3186-86-01	\$4,554,57Z	φ4,304,972	<i>4</i> 3,463,036	\$070,914			Massbol	Design Status = Approved, YOE = 12%
2024 609070	Berkshire Region	Alford	ALFORD- BRIDGE REPLACEMENT, A-06-004, WEST ROAD OVER SCRIBNER BROOK	1	STBG-BR-Off	\$1,809,024	\$1,809,024	\$1,447,219	\$361,805			MassDOT	
2024 609427	Franklin Region		MONTAGUE- BRIDGE REPLACEMENT, M-28-026, SOUTH STREET OVER SAWMILL RIVER	2	STBG-BR-Off	\$2,925,664	\$2,925,664	\$2,340,531	\$585,133			MassDOT	
2024 609435	Old Colony	Plympton	(445), WINNETUXET ROAD OVER WINNETUXET RIVER	5	STBG-BR-Off		\$2,220,987	\$1,776,790	\$444,197			MassDOT	
2024 609438	Boston Region		CANTON- BRIDGE REPLACEMENT, C-02-042, REVERE COURT OVER WEST BRANCH OF THE NEPONSET RIVER	6	STBG-BR-Off		\$2,714,892	\$2,171,914	\$542,978			MassDOT	
2024 609467	Boston Region	·	HAMILTON- BRIDGE REPLACEMENT, H-03-002, WINTHROP STREET OVER IPSWICH RIVER	4	STBG-BR-Off		\$3,377,004	\$2,701,603	\$675,401			MassDOT	
2024 610779	Pioneer Valley	Hampden	HAMPDEN- BRIDGE MAINTENANCE, H-04-004,	2	STBG-BR-Off	\$555,813	\$555,813	\$444,650	\$111,163			MassDOT	
2024 010779			ROCKADUNDEE BRIDGE OVER SCANTIC RIVER										



										1120				STIP: 2021 - 2025 (I
Year	MassDOT Project ID	МРО	Municipality	MassDOT Project Description	District Funding Source	Adjusted TFPC	Total Programmed Funds	Federal Funds	Non Federal Funds	MPO Project Score	PSAC Score	Earmark Details	Proponent	Other Information
2024	606082	Cape Cod	Bourne	BOURNE- MEDIAN INSTALLATION ON ROUTE 6 (SCENIC HIGHWAY)	5 NHPP	\$9,016,000		\$7,212,800	\$1,803,200				MassDOT	
2024	608816	Statewide	Multiple	LOWELL-DRACUT- METHUEN- RESURFACING AND RELATED WORK ON ROUTE 110	4 NHPP	\$5,779,200	\$5,779,200	\$4,623,360	\$1,155,840					
2024	609107	Montachusett	Multiple	PHILLIPSTON- TEMPLETON- PAVEMENT PRESERVATION AND RELATED WORK ON ROUTE 2	2 NHPP	\$7,306,824	\$7,306,824	\$5,845,459	\$1,461,365				MassDOT	
2024	609394	Berkshire Region	Multiple	CHESHIRE- ADAMS- PAVEMENT PRESERVATION AND RELATED WORK ON ROUTE 8	1 NHPP	\$9,737,280	\$9,737,280	\$7,789,824	\$1,947,456				MassDOT	
2024	609396	Boston Region	Multiple	RANDOLPH- MILTON- RESURFACING AND RELATED WORK ON ROUTE 28	6 NHPP	\$6,970,656	\$6,970,656	\$5,576,525	\$1,394,131				MassDOT	
2024	609398	Franklin Region	Erving	ERVING- RESURFACING AND RELATED WORK ON ROUTE 2	2 NHPP	\$7,049,123	\$7,049,123	\$5,639,298	\$1,409,825				MassDOT	
2024	609399	Boston Region	Randolph	RANDOLPH- RESURFACING AND RELATED WORK ON ROUTE 28	6 NHPP	\$6,970,656	\$6,970,656	\$5,576,525	\$1,394,131				MassDOT	
2024	610729	Montachusett	Multiple	GARDNER- WESTMINSTER- PAVEMENT PRESERVATION AND RELATED WORK ON ROUTE	3 NHPP	\$7,103,332	\$7,103,332	\$5,682,666	\$1,420,666				MassDOT	
2024	610730	Montachusett	Multiple	WESTMINSTER- FITCHBURG- PAVEMENT PRESERVATION AND RELATED WORK ON ROUTE	3 NHPP	\$7,152,276	\$7,152,276	\$5,721,821	\$1,430,455				MassDOT	
ridge On	-system Non-	NHS		۲ <u>ــــــــــــــــــــــــــــــــــــ</u>			\$4,072,275	\$3,257,820	\$814,455					
2024	608522	Boston Region	Middleton	MIDDLETON- BRIDGE REPLACEMENT, M-20-003, ROUTE 62 (MAPLE STREET) OVER IPSWICH RIVER	4 NHPP	\$4,072,275	\$4,072,275	\$3,257,820	\$814,455				MassDOT	
afety Imp	provements						\$18,651,841	\$16,786,657	\$1,865,184					
2024	607764	Central Mass	Shrewsbury	SHREWSBURY- INTERSECTION & SIGNAL IMPROVEMENT AT US 20 (HARTFORD TURNPIKE) AT GRAFTON STREET	3 HSIP	\$5,079,246		\$589,947	\$65,550	16	53.5		MassDOT	Construction, Total Project Cost = \$5,079,245, Design Status = 25%, YOE = 8%
2024	608053	Southeastern Mass	Mansfield	MANSFIELD- INTERSECTION & SIGNAL IMPROVEMENTS AT SR 140 (COMMERCIAL STREET) & SR 106 (CHAUNCEY STREET)	5 HSIP	\$1,679,231	\$1,679,231	\$1,511,308	\$167,923				MassDOT	
2024	608572	Southeastern Mass	Multiple	DARTMOUTH TO RAYNHAM- GUIDE AND TRAFFIC SIGN REPLACEMENT ON SECTIONS OF I-195 AND I-495	5 HSIP	\$8,187,872	\$8,187,872	\$7,369,085	\$818,787				MassDOT	
2024	609058	Statewide		PEABODY TO GLOUCESTER- GUIDE AND TRAFFIC SIGN REPLACEMENT ON ROUTE 128	4 HSIP	\$1,903,664	\$1,903,664	\$1,713,298	\$190,366					
2024	609254	Boston Region	Lynn	LYNN- INTERSECTION IMPROVEMENTS AT TWO INTERSECTIONS ON BROADWAY	4 HSIP	\$6,225,577	\$6,225,577	\$5,603,019	\$622,558		57		MassDOT	
ridge On	-system NHS						\$120,001,797	\$96,001,438	\$24,000,359					
2024	605304	Merrimack Valley	Haverhill	HAVERHILL- BRIDGE REPLACEMENT, H-12-007 & H-12-025, BRIDGE STREET (SR 125) OVER THE MERRIMACK RIVER AND THE ABANDONED B&M RR (PROPOSED BIKEWAY)	4 NHPP	\$116,320,512	\$17,912,404	\$14,329,923	\$3,582,481				MassDOT	Project ACd over 2024-2028.
2024	606522	Merrimack Valley	Andover	ANDOVER- BRIDGE REHABILITATION, A-09-036, I- 495 OVER ST 28 (SB), A-09-037, I-495 OVER B&M AND MBTA, A-09-041, I-495 OVER ST 28 (NB)	4 NHPP	\$131,458,071	\$15,056,661	\$12,045,329	\$3,011,332				MassDOT	Project ACd over FFY 2024-2028.
2024	606527	Southeastern Mass	New Bedford	NEW BEDFORD- SUPERSTRUCTURE REPLACEMENT, N-06-020, I-195 (EB & WB) RAMP C & F OVER ST 18, COUNTY STREET, STATE STREET, MASS COASTAL RAILROAD, PURCHASE STREET, WELD STREET, INCLUDES REPLACING N- 06-046, I-195 (EB) RAMP F OVER WELD STREET	5 NHPP	\$130,624,180	\$17,325,530	\$13,860,424	\$3,465,106				MassDOT	Project ACd over 2023-2027.
2024	606552	Pioneer Valley	Northampton	NORTHAMPTON- BRIDGE REPLACEMENT, N-19- 059, I-91 OVER US ROUTE 5 AND B&MRR, BRIDGE REPLACEMENT, N-19-060, I-91 OVER HOCKANUM ROAD AND IMPROVEMENTS TO I- 91/INTERCHANGE 18	2 NHPP	\$62,840,228	\$4,474,545	\$3,579,636	\$894,909				MassDOT	AC'd over 2020-2024; TFPC: \$60,423,296; NHPP + HIP Bridge (2019)
2024	608460	Pioneer Valley	Hadley	HADLEY- BRIDGE REPLACEMENT, H-01-005, BAY ROAD (ROUTE 47) OVER THE FORT RIVER	2 NHPP	\$6,623,549	\$6,623,549	\$5,298,839	\$1,324,710				MassDOT	
2024	609186	Central Mass	Dudley	DUDLEY- BRIDGE RECONSTRUCTION, D-12-026, STATE ROUTE 131 OVER THE QUINEBAUG RIVER	3 NHPP	\$9,743,418	\$9,743,418	\$7,794,734	\$1,948,684				MassDOT	Construction, Total Project Cost = \$9,743,418, Design Status = Approved, YOE = 12%
2024	609466	Merrimack Valley	Haverhill	HAVERHILL- BRIDGE REPLACEMENT, H-12-040, I- 495 (NB & SB) OVER MERRIMACK RIVER	4 NHPP	\$99,783,090	\$43,180,558	\$34,544,446	\$8,636,112					Project ACd over 2023-2026.



															STIP: 2021 - 2025 (D)
Year	MassDOT Project ID	MPO	Municipality	MassDOT Project Description	District	Funding Source	Adjusted TFPC	Total Programmed Funds	Federal Funds	Non Federal Funds	MPO Project Score	PSAC Score	Earmark Details	Proponent	Other Information
2024	610782	Boston Region	Multiple	DANVERS- BRIDGE MAINTENANCE, D-03-009, ANDOVER STREET OVER IPSWICH RIVER	4	NHPP	\$5,685,132	\$5,685,132	\$4,548,106	\$1,137,026				MassDOT	
Roadway	Improvements	6					1	\$1,225,013	\$980,010	\$245,003		1	1		
2024	610802	Southeastern Mass	Somerset	SOMERSET- STORMWATER IMPROVEMENTS ALONG ROUTE 6, ROUTE 138, AND ROUTE 103 FOR TAUNTON RIVER	5	STBG	\$1,225,013	\$1,225,013	\$980,010	\$245,003				MassDOT	
Interstate	Pavement							\$25,991,842	\$23,392,658	\$2,599,184					
2024	608203	Statewide	Multiple	MARLBORO- HUDSON- BERLIN- INTERSTATE MAINTENANCE & RELATED WORK ON I-495	3	NHPP-I	\$13,240,641	\$13,240,641	\$11,916,577	\$1,324,064					
2024	608826	Statewide	Multiple	TEWKSBURY- ANDOVER- INTERSTATE RESURFACING AND RELATED WORK ON I-93	4	NHPP-I	\$12,751,201	\$12,751,201	\$11,476,081	\$1,275,120					
Bridge Sy	stematic Maint	tenance						\$9,980,940	\$7,984,752	\$1,996,188					
2024	609423	Statewide		DISTRICT 2- SYSTEMATIC BRIDGE MAINTENANCE AT VARIOUS LOCATIONS (2024)	2	NHPP	\$1,786,176	\$1,786,176	\$1,428,941	\$357,235					
2024	609432	Statewide		DISTRICT 1- SYSTEMATIC BRIDGE PRESERVATION	1	NHPP	\$504,193	\$504,193	\$403,354	\$100,839					
2024	609436	Statewide		DISTRICT 5- SYSTEMATIC BRIDGE PRESERVATION ALONG THE ROUTE 6 CORRIDOR	5	NHPP	\$1,490,451	\$1,490,451	\$1,192,361	\$298,090					
2024	609439	Statewide		DISTRICT 6- SYSTEMATIC BRIDGE MAINTENANCE AT VARIOUS LOCATIONS	6	NHPP	\$2,725,990	\$2,725,990	\$2,180,792	\$545,198					
2024	610780	Statewide		DISTRICT 4- SYSTEMATIC BRIDGE PRESERVATION	4	NHPP	\$1,983,622	\$1,983,622	\$1,586,898	\$396,724					
2024	610781	Statewide		DISTRICT 3- SYSTEMATIC BRIDGE MAINTENANCE AT VARIOUS LOCATIONS	3	NHPP	\$1,490,508	\$1,490,508	\$1,192,406	\$298,102					
Bridge Ins	pections				1		1	\$29,134,000	\$23,307,200	\$5,826,800		1	1		
-	S10764	Statewide	Multiple	Bridge inspection 2024		STBG-BR-Off	\$32,070,080	\$8,590,200	\$6,872,160	\$1,718,040					
	S10764	Statewide	Multiple	Bridge inspection 2024		NHPP	\$32,070,080	\$20,043,800	\$16,035,040	\$4,008,760					
	S10765	Statewide	Multiple	Tunnel Inspection 2024		NHPP	\$560,000	\$500,000	\$400,000	\$100,000					
		tized Modernizati					,		\$83,335,645						
	n Improveme							\$17,901,984	\$16,111,786	\$1,790,198					
2024	607764	Central Mass	Shrewsbury	SHREWSBURY- INTERSECTION & SIGNAL IMPROVEMENT AT US 20 (HARTFORD TURNPIKE) AT GRAFTON STREET	3	HSIP	\$5,079,246	\$4,423,749	\$3,981,374	\$442,375	16	53.5		MassDOT	Construction, Total Project Cost = \$5,079,245, Design Status = 25%, YOE = 8%
2024	608754	Berkshire Region	Dalton	DALTON- INTERSECTION IMPROVEMENTS AT ROUTES 8 & 9 (MAIN ST) AT SOUTH ST & WEST HOUSATONIC ST	1	HSIP	\$2,072,000	\$2,072,000	\$1,864,800	\$207,200				MassDOT	
2024	608757	Central Mass	Worcester	WORCESTER- INTERSECTION IMPROVEMENTS AT WEST MOUNTAIN STREET AT I-190 FRONTAGE ROAD & BROOKS STREET EXTENSION	3	HSIP	\$2,978,724	\$2,978,724	\$2,680,852	\$297,872		48		MassDOT	Construction, Total Project Cost = \$2,978,724, Design Status = Approved, YOE = 12%
2024	608759	Southeastern Mass	Swansea	SWANSEA- TRAFFIC SIGNAL AND SAFETY IMPROVEMENTS AT THREE INTERSECTIONS ON ROUTE 6	5	HSIP	\$8,427,511	\$8,427,511	\$7,584,760	\$842,751				MassDOT	
Roadway	Reconstruction	n			1			\$71,183,066	\$59,723,457	\$11,459,609		1			
	602659	Central Mass	Multiple	CHARLTON- OXFORD- RECONSTRUCTION ON ROUTE 20, FROM RICHARDSON'S CORNER EASTERLY TO ROUTE 12, INCLUDES REHAB OF C- 06-023 & REPLACEMENT OF O-06-002	3	NHPP	\$74,197,812	\$18,672,287	\$14,937,830	\$3,734,457	22	50.3		MassDOT	Construction, Total Project Cost = \$74,197,812, Project is AC'd between 2022 and 2024, Design Status = 25%, 4% YOE
2024	607977	Boston Region	Multiple	HOPKINTON- WESTBOROUGH- RECONSTRUCTION OF I-90/I-495 INTERCHANGE	3	NFP-I	\$281,640,202	\$27,770,041	\$24,993,037	\$2,777,004				MassDOT	Project ACd over 2022-2027. TFPC = \$270,807,887. Total Construction Cost = \$395M. HIP-BR = \$40M, NHPP-I =
2024	608049	Southeastern Mass	Fall River	FALL RIVER- CORRIDOR IMPROVEMENTS ON ROUTE 79/DAVOL STREET	5	NHPP	\$101,699,000	\$20,674,860	\$16,539,888	\$4,134,972				MassDOT	Project ACd over 2022-2026. TFPC= \$101.699.000
2024	609528	Central Mass	Grafton	GRAFTON- MILLBURY STREET IMPROVEMENTS (SRTS)	3	TAP	\$829,920	\$829,920	\$663,936	\$165,984				Grafton	Construction, Total Project Cost = \$829,920, Design Status = Approved, YOE = 12%
2024	609531	Boston Region	Arlington	ARLINGTON- STRATTON SCHOOL IMPROVEMENTS (SRTS)	4	TAP	\$1,112,484	\$1,112,484	\$889,987	\$222,497				Arlington	
2024	610537	Boston Region	Boston	BOSTON- ELLIS ELEMENTARY TRAFFIC CALMING (SRTS)	6	TAP	\$1,086,421	\$1,086,421	\$869,137	\$217,284				Boston	
2024	610670	Cape Cod	Harwich	HARWICH- HARWICH ELEMENTARY SCHOOL (SRTS)	5	TAP	\$1,037,053	\$1,037,053	\$829,642	\$207,411	66			Harwich	
Intelligent	Transportatior	n Systems	·					\$9,375,503	\$7,500,402	\$1,875,101			·	·	·
-	609380	Statewide		STATEWIDE- INTELLIGENT TRANSPORTATION SYSTEMS (PLACEHOLDER 2024)		NHPP	\$10,500,563	\$9,375,503	\$7,500,402	\$1,875,101					
Section 20	C / State Priori	tized Expansion F	Projects					\$34,309,085	\$27,447,268	\$6,861,817					
Bicycle an	d Pedestrian							\$34,309,085	\$27,447,268	\$6,861,817					
2024	607329	Boston Region	Multiple	WAKEFIELD- LYNNFIELD- RAIL TRAIL EXTENSION, FROM THE GALVIN MIDDLE SCHOOL TO LYNNFIELD/PEABODY T.L.	4	CMAQ	\$11,271,387	\$11,271,387	\$9,017,110	\$2,254,277				Wakefield and Lynn	



															STIP: 2021 - 2025
Year	MassDOT Project ID	MPO	Municipality	MassDOT Project Description	District	Funding Source	Adjusted TFPC	Total Programmed Funds	Federal Funds	Non Federal Funds	MPO Project Score	PSAC Score	Earmark Details	Proponent	Other Information
2024	607542	Merrimack Valley	Multiple	GEORGETOWN- NEWBURY- BORDER TO BOSTON 4 TRAIL (NORTHERN GEORGETOWN TO BYFIELD SECTION)	4	CMAQ	\$5,685,060	\$5,685,060	\$4,548,048	\$1,137,012				Georgetown	
2024	607979	Southeastern Mass	Marion	MARION- SHARED USE PATH CONSTRUCTION (PHASE 1), FROM THE MARION-MATTAPOISETT T.L. TO POINT ROAD	5	CMAQ	\$3,296,344	\$3,296,344	\$2,637,075	\$659,269				Marion	
2024	608227	Northern Middlesex	Billerica	BILLERICA- YANKEE DOODLE BIKE PATH CONSTRUCTION (PHASE I)	1	CMAQ	\$10,591,148	\$10,591,148	\$8,472,918	\$2,118,230	12.00			Billerica	
2024	608413	Pioneer Valley	Northampton	NORTHAMPTON- ROCKY HILL GREENWAY MULTI- USE TRAIL, FROM THE MANHAN RAIL TRAIL TO ROCKY HILL ROAD (0.4 MILES)	2	CMAQ	\$1,314,746	\$1,314,746	\$1,051,797	\$262,949	36	21		Northampton	
2024	609262	Cape Cod	Bourne	BOURNE- RAIL TRAIL CONSTRUCTION (PHASE 1)	5	CMAQ	\$2,150,400	\$2,150,400	\$1,720,320	\$430,080	70			Bourne	CMAQ approved
Section 3 /	/ Planning/Adj	ustments/Pass-th	roughs					\$148,707,418	\$137,889,081	\$10,818,337					
Award Adj	ustments, Cha	ange Orders, etc.						\$15,321,920	\$12,383,683	\$2,938,237					
-	S10688	Statewide		Award Adjustments, change orders, etc. (FFY 2024)		STBG-BR-Off	\$17,159,840	\$810,944	\$648,755	\$162,189					
2024	S10688	Statewide		Award Adjustments, change orders, etc. (FFY 2024)		CMAQ	\$17,159,840	\$608,208	\$486,566	\$121,642					
2024	S10688	Statewide		Award Adjustments, change orders, etc. (FFY 2024)		HSIP	\$17,159,840	\$1,261,469	\$1,135,322	\$126,147					
2024	S10688	Statewide		Award Adjustments, change orders, etc. (FFY 2024)		NHPP	\$17,159,840	\$10,208,466	\$8,166,773	\$2,041,693					
2024	S10688	Statewide		Award Adjustments, change orders, etc. (FFY 2024)		STBG	\$17,159,840	\$2,230,097	\$1,784,078	\$446,019					
2024	S10688	Statewide		Award Adjustments, change orders, etc. (FFY 2024)		ТАР	\$17,159,840	\$202,736	\$162,189	\$40,547					
State Plan	ning & Resea	rch				1		\$19,459,584	\$15,567,667	\$3,891,917					
2024	S10696	Statewide		State Planning and Research Work Program I (SPR I), Planning (FFY 2025)		PL	\$20,765,148	\$14,126,788	\$11,301,430	\$2,825,358					
2024	S10697	Statewide		State Planning and Research Work Program II (SPR II), Research (FFY 2025)		PL	\$7,838,329	\$5,332,796	\$4,266,237	\$1,066,559					
Metropolita	an Planning							\$12,511,095	\$10,008,876	\$2,502,219					
2024	S10706	Statewide		Metropolitan Planning (FFY 2025 UPWPs) - PL		PL	\$12,417,860	\$11,087,375	\$8,869,900	\$2,217,475					
2024	S10707	Statewide		Metropolitan Planning (FFY 2025 UPWPs) - SPR		PL	\$1,594,566	\$1,423,720	\$1,138,976	\$284,744					
Recreation	nal Trails							\$1,483,411	\$1,186,729	\$296,682					
2024	S10729	Statewide		Recreational Trails (FFY 2024)		REC	\$1,661,420	\$1,483,411	\$1,186,729	\$296,682					
Railroad G	Grade Crossing	gs						\$2,222,222	\$1,777,778	\$444,444					
	S10734	Statewide		Railroad Grade Crossings (FFY 2024)		RRHE	\$2,488,889	\$1,111,111	\$888,889	\$222,222					
	S10734	Statewide		Railroad Grade Crossings (FFY 2024)		RRPD	\$2,488,889	\$1,111,111	\$888,889	\$222,222					
SRTS Edu								\$1,749,186	\$1,399,349	\$349,837					
	S10739	Statewide		SRTS Education (FFY 2024)		TAP	\$1,959,088	\$1,749,186	\$1,399,349	\$349,837	1				
	ant Program							\$1,975,000	\$1,580,000	\$395,000					
	S10744	Statewide		Transit Grant Program (FFY 2024)		TAP	\$2,212,000	\$1,975,000	\$1,580,000	\$395,000					
	S Repayment							\$93,985,000	\$93,985,000	\$0					
2024	S10775	Statewide		ABP GANS FFY 2024		NHPP-G	\$105,263,200	\$93,985,000	\$93,985,000	\$0					



								Total			MPO				STIP: 2021 - 2025 (I
Year	MassDOT Project ID	МРО	Municipality	MassDOT Project Description	District	Funding Source	Adjusted TFPC		Federal Funds	Non Federal Funds	Project Score	PSAC Score	Earmark Details	Proponent	Other Information
	iscal Year 202							\$849,314,799	\$714,635,903	\$134,678,896					
		Prioritized Projects	S					\$238,201,091	\$191,168,906	\$47,032,185					
	Reconstructio							\$202,847,078	\$162,785,696	\$40,061,382					
2025	602659	Central Mass	Multiple	CHARLTON- OXFORD- RECONSTRUCTION ON ROUTE 20, FROM RICHARDSON'S CORNER EASTERLY TO ROUTE 12, INCLUDES REHAB OF C- 06-023 & REPLACEMENT OF O-06-002	3	CMAQ	\$74,197,812	\$3,586,719	\$2,869,375	\$717,344	22	50.3		MassDOT	Construction, Total Project Cost = \$74,197,812 Project is AC'd between 2022 and 2024, Desig Status = 25%, 4% YOE
2025	604499	Montachusett	Leominster	LEOMINSTER- RECONSTRUCTION/ REHABILITATION ON ROUTE 12 (CENTRAL STREET), INCLUDING REHABILITATION OF L-08-	3	CMAQ	\$14,345,666	\$110,462	\$88,370	\$22,092	38	55.5		MassDOT	Construction; Funding: STBG, CMAQ, HSIP, TAP; AC'd 3 Years (FFY 2023-2025)
2025	604499	Montachusett	Leominster	022 LEOMINSTER- RECONSTRUCTION/ REHABILITATION ON ROUTE 12 (CENTRAL STREET), INCLUDING REHABILITATION OF L-08- 022	3	HSIP	\$14,345,666	\$80,336	\$72,302	\$8,034	38	55.5		MassDOT	Construction; Funding: STBG, CMAQ, HSIP, TAP; AC'd 3 Years (FFY 2023-2025)
2025	604499	Montachusett	Leominster	LEOMINSTER- RECONSTRUCTION/ REHABILITATION ON ROUTE 12 (CENTRAL STREET), INCLUDING REHABILITATION OF L-08- 022	3	STBG	\$14,345,666	\$803,357	\$642,686	\$160,671	38	55.5		MassDOT	Construction; Funding: STBG, CMAQ, HSIP, TAP; AC'd 3 Years (FFY 2023-2025)
2025	604499	Montachusett	Leominster	LEOMINSTER- RECONSTRUCTION/ REHABILITATION ON ROUTE 12 (CENTRAL STREET), INCLUDING REHABILITATION OF L-08- 022	3	TAP	\$14,345,666	\$10,042	\$8,034	\$2,008	38	55.5		MassDOT	Construction; Funding: STBG, CMAQ, HSIP, TAP; AC'd 3 Years (FFY 2023-2025)
2025	605168	Boston Region	Hingham	HINGHAM- IMPROVEMENTS ON ROUTE 3A FROM OTIS STREET/COLE ROAD INCLUDING SUMMER STREET AND ROTARY; ROCKLAND STREET TO GEORGE WASHINGTON BOULEVARD.	5	STBG	\$15,272,850	\$13,772,850	\$11,018,280	\$2,754,570	55	52.5		Hingham	Construction; TAP+STBG Total Cost = \$15,272,850; MPO Evaluation Score = 55; TAI Proponent = Hingham
2025	605168	Boston Region	Hingham	HINGHAM- IMPROVEMENTS ON ROUTE 3A FROM OTIS STREET/COLE ROAD INCLUDING SUMMER STREET AND ROTARY; ROCKLAND STREET TO GEORGE WASHINGTON BOULEVARD.	5	TAP	\$15,272,850	\$1,500,000	\$1,200,000	\$300,000	55	52.5		Hingham	Construction; TAP+STBG Total Cost = \$15,272,850; MPO Evaluation Score = 55; TA Proponent = Hingham
2025	605966	Northern Middlesex	Lowell	LOWELL- RECONSTRUCTION & RELATED WORK ON VFW HIGHWAY	4	STBG	\$8,986,201	\$8,986,201	\$7,188,961	\$1,797,240	5.50			MassDOT	N/A
2025	605983	Franklin Region	Whately	WHATELY- REHABILITATION OF HAYDENVILLE ROAD, FROM CONWAY ROAD TO THE WILLIAMSBURG T.L. (1.7 MILES)	2	STBG	\$6,739,061	\$6,375,531	\$5,100,425	\$1,275,106	7.3	25.5		Whately	Construction. Total project cost of \$5,809,535 inflated 4% per year. A/C over 2 years. TEC score 7.3.
2025	606226	Boston Region	Boston	BOSTON- RECONSTRUCTION OF RUTHERFORD AVENUE, FROM CITY SQUARE TO SULLIVAN SQUARE	6	NHPP	\$146,377,974	\$12,000,000	\$9,600,000	\$2,400,000	59	51		Boston	Construction; NHPP+STBG+TAP Total Cost = \$146,377,974; AC schedule over 5 years (202 2026); Total funding in this TIP = \$111,685,27
2025	606226	Boston Region	Boston	BOSTON- RECONSTRUCTION OF RUTHERFORD AVENUE, FROM CITY SQUARE TO SULLIVAN SQUARE	6	STBG	\$146,377,974	\$30,047,396	\$24,037,917	\$6,009,479	59	51		Boston	Construction; NHPP+STBG+TAP Total Cost = \$146,377,974; AC schedule over 5 years (202 2026); Total funding in this TIP = \$111,685,27
2025	606226	Boston Region	Boston	BOSTON- RECONSTRUCTION OF RUTHERFORD AVENUE, FROM CITY SQUARE TO SULLIVAN SQUARE	6	ΤΑΡ	\$146,377,974	\$2,000,000	\$1,600,000	\$400,000	59	51		Boston	Construction; NHPP+STBG+TAP Total Cost = \$146,377,974; AC schedule over 5 years (202 2026); Total funding in this TIP = \$111,685,27
2025	607440	Southeastern Mass	Mattapoisett	MATTAPOISETT- CORRIDOR IMPROVEMENTS AND RELATED WORK ON MAIN STREET, WATER STREET, BEACON STREET AND MARION ROAD.	5	STBG	\$8,037,972	\$8,037,971	\$6,430,377	\$1,607,594	41			Mattapoisett	a) Construction; b) Total Cost = \$8,037,971 STBG; d) EC Score 41 of 100; Status Pre 259
2025	608045	Boston Region	Milford	MILFORD- REHABILITATION ON ROUTE 16, FROM ROUTE 109 TO BEAVER STREET	3	HSIP	\$3,887,537	\$1,000,000	\$900,000	\$100,000	43	58		MassDOT	Construction; HSIP+STBG Total Cost = \$3,887,537; MPO Evaluation Score = 43
2025	608045	5	Milford	MILFORD- REHABILITATION ON ROUTE 16, FROM ROUTE 109 TO BEAVER STREET		STBG	\$3,887,537	\$2,887,537	\$2,310,030	\$577,507		58		MassDOT	Construction; HSIP+STBG Total Cost = \$3,887,537; MPO Evaluation Score = 43
2025	608067	Boston Region	Woburn	WOBURN- INTERSECTION RECONSTRUCTION AT ROUTE 3 (CAMBRIDGE ROAD) & BEDFORD ROAD AND SOUTH BEDFORD STREET	4	CMAQ	\$1,670,400	\$1,670,400	\$1,336,320	\$334,080	52			Woburn, Burlington	Construction; CMAQ Total Cost = \$1,670,400; MPO Evaluation Score = 52
2025	608095	Merrimack Valley	North Andover	NORTH ANDOVER- CORRIDOR IMPROVEMENTS ON ROUTE 114, BETWEEN ROUTE 125 (ANDOVER STREET) & STOP & SHOP DRIVEWAY	4	STBG	\$27,061,794	\$11,119,839	\$8,895,871	\$2,223,968	11.32			MassDOT	
2025	608737	Berkshire Region	Dalton	DALTON- RECONSTRUCTION OF DALTON DIVISION ROAD	1	STBG	\$11,074,560	\$8,747,326	\$6,997,861	\$1,749,465		43.3		Dalton	AC 1 of 2 \$2,327,234 in 2024; AC 2 of 2 \$8,747,326 in 2025; Total project cost =
2025	608744	Cape Cod	Provincetown	PROVINCETOWN- CORRIDOR IMPROVEMENTS AND RELATED WORK ON SHANK PAINTER ROAD, FROM ROUTE 6 TO BRADFORD STREET	5	CMAQ	\$13,939,700	\$1,146,285	\$917,028	\$229,257	79	51		Provincetown	AC over 2025-2026; Municipality is TAP proponent; CMAQ analysis to be completed;
2025	608744	Cape Cod	Provincetown	PROVINCETOWN- CORRIDOR IMPROVEMENTS AND RELATED WORK ON SHANK PAINTER ROAD, FROM ROUTE 6 TO BRADFORD STREET	5	STBG	\$13,939,700	\$10,158,104	\$8,126,483	\$2,031,621	79	51		Provincetown	AC over 2025-2026; Municipality is TAP proponent; CMAQ analysis to be completed;



														STIP: 2021 - 2025 (D)
Year	MassDOT Project ID	MPO	Municipality	MassDOT Project Description	District	Funding Source	Adjusted TFPC	Total Programmed Funds	Federal Funds	Non Federal Funds	MPO Project Score	PSAC Score	Earmark Details Prop	onent Other Information
2025	608744	Cape Cod	Provincetown	PROVINCETOWN- CORRIDOR IMPROVEMENTS AND RELATED WORK ON SHANK PAINTER ROAD, FROM ROUTE 6 TO BRADFORD STREET	5	TAP	\$13,939,700	\$205,809	\$164,647	\$41,162		51	Province	town AC over 2025-2026; Municipality is TAP proponent; CMAQ analysis to be completed;
2025	608750	Southeastern Mass	Plainville	PLAINVILLE- RECONSTRUCTION OF SOUTH STREET (ROUTE 1A), FROM SHARLENE LANE TO EVERETT STREET AND RELATED WORK	5	STBG	\$11,200,257	\$11,200,257	\$8,960,206	\$2,240,051	62		Plainville	a) Construction; b) Total Cost = \$11,200,257 STBG; d) EC Score 62 of 100; i) Status Pre 25%
2025	608881	Pioneer Valley	Longmeadow	LONGMEADOW- SPRINGFIELD- RESURFACING AND INTERSECTION IMPROVEMENTS ON LONGMEADOW STREET (ROUTE 5) AND CONVERSE STREET (0.84 MILES)	2	STBG	\$6,995,668	\$6,995,668	\$5,596,534	\$1,399,134	57.5	57.5	Longme and Spri	
2025	609049	Central Mass	West Brookfield	WEST BROOKFIELD- RESURFACING & RELATED WORK ON ROUTE 9, FROM 850' WEST OF WELCOME ROAD TO PIERCE ROAD (1 MILE - PHASE II)	2	STBG	\$6,725,774	\$6,725,774	\$5,380,619	\$1,345,155	11	30	West Br	bokfield Construction, Total Project Cost = \$6,725,774, Design Status = Approved, YOE = 16%
2025	609244	Montachusett	Ashburnham	ASHBURNHAM- ROADWAY REHABILITATION ON ROUTE 101 SOUTH	3	STBG	\$8,301,444	\$6,530,800	\$5,224,640	\$1,306,160	25	37.5	Ashburn	ham Construction; STBG; FFY 2025
2025	609257	Boston Region	Everett	EVERETT- RECONSTRUCTION OF BEACHAM STREET	4	HSIP	\$10,921,632	\$1,000,000	\$900,000	\$100,000	54	53.5	Everett	Construction; HSIP+TAP+STBG Total Cost = \$10,921,632; MPO Evaluation Score = 54; TAP
2025	609257	Boston Region	Everett	EVERETT- RECONSTRUCTION OF BEACHAM STREET	4	STBG	\$10,921,632	\$8,421,632	\$6,737,306	\$1,684,326	54	53.5	Everett	Construction; HSIP+TAP+STBG Total Cost = \$10,921,632; MPO Evaluation Score = 54; TAP
2025	609257	Boston Region	Everett	EVERETT- RECONSTRUCTION OF BEACHAM STREET	4	TAP	\$10,921,632	\$1,500,000	\$1,200,000	\$300,000	54	53.5	Everett	Construction; HSIP+TAP+STBG Total Cost = \$10,921,632; MPO Evaluation Score = 54; TAP
2025	609279	Montachusett	Gardner	GARDNER- ROUNDABOUT CONSTRUCTION AT ELM STREET, PEARL STREET, CENTRAL STREET AND GREEN STREET	3	STBG	\$2,912,907	\$2,912,907	\$2,330,326	\$582,581	25	43	Gardner	Construction; STBG; FFY 2025
2025	609286	Pioneer Valley	Northampton	NORTHAMPTON- DOWNTOWN COMPLETE STREETS CORRIDOR AND INTERSECTION IMPROVEMENTS ON MAIN STREET (ROUTE 9)	2	STBG	\$16,633,075	\$16,633,075	\$13,306,460	\$3,326,615	80		Northam	pton Construction (YOE \$16,633,075) 80 TEC / Pre 25%
2025	610662	Boston Region	Woburn	WOBURN- ROADWAY AND INTERSECTION IMPROVEMENTS AT WOBURN COMMON, ROUTE 38 (MAIN STREET), WINN STREET, PLEASANT STREET AND MONTVALE AVENUE	4	HSIP	\$16,680,800	\$3,000,000	\$2,700,000	\$300,000	75		Woburn	Construction; HSIP+STBG Total Cost = \$16,680,800; MPO Evaluation Score = 75
2025	610662	Boston Region	Woburn	WOBURN- ROADWAY AND INTERSECTION IMPROVEMENTS AT WOBURN COMMON, ROUTE 38 (MAIN STREET), WINN STREET, PLEASANT STREET AND MONTVALE AVENUE	4	STBG	\$16,680,800	\$13,680,800	\$10,944,640	\$2,736,160	75		Woburn	Construction; HSIP+STBG Total Cost = \$16,680,800; MPO Evaluation Score = 75
Bicycle and	d Pedestrian							\$6,803,400	\$5,442,720	\$1,360,680				
2025	610544	Boston Region	Peabody	PEABODY- MULTI-USE PATH CONSTRUCTION OF INDEPENDENCE GREENWAY AT I-95 AND ROUTE 1	4	CMAQ	\$6,803,400	\$4,000,000	\$3,200,000	\$800,000	53		Peabody	Construction; CMAQ+TAP Total Cost = \$6,803,400; MPO Evaluation Score = 53; TAP Proponent = Peabody
2025	610544	Boston Region	Peabody	PEABODY- MULTI-USE PATH CONSTRUCTION OF INDEPENDENCE GREENWAY AT I-95 AND ROUTE 1	4	TAP	\$6,803,400	\$2,803,400	\$2,242,720	\$560,680	53		Peabody	Construction; CMAQ+TAP Total Cost = \$6,803,400; MPO Evaluation Score = 53; TAP Proponent = Peabody
	ant Program							\$2,000,000	\$1,600,000	\$400,000				
	S10782	Boston Region		COMMUNITY CONNECTIONS PROGRAM		CMAQ	\$8,320,000	\$2,000,000	\$1,600,000	\$400,000	N/A		Regionw	Planning, Design, or Construction; Set Aside for
Flex to FT	4 S10783	Boston Region		TRANSIT MODERNIZATION PROGRAM		CMAQ	\$6,380,000	\$5,500,000 \$5,500,000	\$4,400,000 \$4,400,000	\$1,100,000 \$1,100,000	N1/A		Degionu	ide Construction; Flex to FTA; Set Aside for LRTP
	n Improveme	0		TRANSIT MODERNIZATION PROGRAM		CIVIAQ	φ0,300,000	\$20,716,346	\$4,400,000	\$4,043,269	IN/A		Regionw	Construction, Flex to FTA, Set Aside for LRTP
	506002	Old Colony	Duxbury	DUXBURY- SIGNAL INSTALLATION @ ROUTE 3 (NB & SB) RAMPS & ROUTE 3A (TREMONT STREET)	5	STBG	\$2,784,000	\$2,784,000	\$2,227,200	\$556,800	38.22		Duxbury	a) Construction; b) Total Project Cost = \$2,784,000 w/ \$2,784,000 of STBG funding; d) MPO score 38.22
2025	607818	Old Colony	Brockton	BROCKTON- INTERSECTION IMPROVEMENTS AT LYMAN STREET/GROVE STREET/SUMMER STREET & REPLACEMENT OF GROVE STREET BRIDGE, B-25-005, OVER SALISBURY PLAIN RIVER		CMAQ	\$4,872,000	\$1,139,886	\$911,909	\$227,977	50.39		Brocktor	
2025	607818	Old Colony	Brockton	BROCKTON- INTERSECTION IMPROVEMENTS AT LYMAN STREET/GROVE STREET/SUMMER STREET & REPLACEMENT OF GROVE STREET BRIDGE, B-25-005, OVER SALISBURY PLAIN RIVER		STBG	\$4,872,000	\$3,387,306	\$2,709,845	\$677,461	50.39		Brocktor	a) Construction; b) Total Project Cost = \$4,872,000 w/ \$3,387,306 of STBG funding, \$1,139,886 of CMAQ funding, and \$344,808 of TAP funding; c) MPO score 50.39
2025	607818	Old Colony	Brockton	BROCKTON- INTERSECTION IMPROVEMENTS AT LYMAN STREET/GROVE STREET/SUMMER STREET & REPLACEMENT OF GROVE STREET BRIDGE, B-25-005, OVER SALISBURY PLAIN RIVER		ΤΑΡ	\$4,872,000	\$344,808	\$275,846	\$68,962	50.39		Brocktor	a) Construction; b) Total Project Cost = \$4,872,000 w/ \$3,387,306 of STBG funding, \$1,139,886 of CMAQ funding, and \$344,808 of TAP funding; c) MPO score 50.39
2025	608433	Central Mass	Webster	WEBSTER- INTERSECTION IMPROVEMENTS AT I- 395 RAMPS (EXIT 2) AT ROUTE 16 (EAST MAIN STREET) AND SUTTON ROAD	3	STBG	\$7,107,314	\$3,107,314	\$2,485,851	\$621,463	18	63	MassDC	Construction, STBG + SW HSIP Total Project Cost = \$7,107,314, Design Status = 25%, YOE = 16%



							Total			MDO				STIP: 2021 - 2025 (
Year MassDOT Project ID	MPO	Municipality	MassDOT Project Description	District	Funding Source	Adjusted TFPC	Total Programmed Funds	Federal Funds	Non Federal Funds	MPO Project Score	PSAC Score	Earmark Details	Proponent	Other Information
2025 608961	Central Mass	Worcester	WORCESTER- INTERSECTION IMPROVEMENTS ON CHANDLER STREET AND MAY STREET	3	HSIP	\$7,052,800		\$900,000	\$100,000 1		47		Worcester	Construction, HSIP + STBG Total Project Cos \$7,052,800, Design Status = Approved, YOE = 16%
2025 608961	Central Mass	Worcester	WORCESTER- INTERSECTION IMPROVEMENTS ON CHANDLER STREET AND MAY STREET	3	STBG	\$7,052,800	\$6,052,800	\$4,842,240	\$1,210,560 1	3	47		Worcester	Construction, HSIP + STBG Total Project Cos \$7,052,800, Design Status = Approved, YOE = 16%
2025 609440	Old Colony	Abington	ABINGTON- INTERSECTION IMPROVEMENTS AT HANCOCK STREET AND CHESTNUT STREET	5	STBG	\$2,900,232	\$2,900,232	\$2,320,186	\$580,046 4	1.06			Abington	a) Construction; b) Total Project Cost = \$2,900,232 w/ \$2,900,232 of STBG funding; d MPO score 41.06
oadway Improvements							\$334,267	\$267,414	\$66,853					
2025 609459	Martha's Vineyard	Tisbury	TISBURY- DRAINAGE IMPROVEMENTS ON STATE HIGHWAY	5	STBG	\$1,131,077	\$334,267	\$267,414						AC Years 1-2 (FFY 2024-2025); Total project cost: \$1,131,077. D5 waiting for final report
ction 1B / Earmark or	Discretionary Gra	ant Funded Project	S				\$640,000	\$512,000	· · · · · ·					
armark Discretionary	Daulaahina	Multiple		4		¢7.044.400	\$640,000	\$512,000			07		A dama A barth	Operations (DOAO, Opera 07, (OAEETEA, LL
2025 606890	Berkshire Region	Multiple	ADAMS- NORTH ADAMS- ASHUWILLTICOOK RAIL TRAIL EXTENSION TO ROUTE 8A (HODGES CROSS ROAD)	1	HPP	\$7,914,100		\$512,000	\$128,000		27		Adams- North Adams	Construction/ PSAC Score 27; (SAFETEA-LU HPP 2850 - MA Berkshire County Bike Paths, Design & Construction - \$5,007,375 (Earmar
ection 2A / State Priorit	ized Reliability P	rojects					\$304,551,020		\$56,434,366					
ridge Off-system							\$35,620,636	\$28,496,509	\$7,124,127					
2025 608616	Southeastern Mass Central Mass	Taunton	TAUNTON- BRIDGE REPLACEMENT, T-01-024, SCADDING STREET OVER SNAKE RIVER HARDWICK- NEW BRAINTREE- BRIDGE	5	STBG-BR-Off STBG-BR-Off		\$6,693,437	\$5,354,750	\$1,338,687				MassDOT MassDOT	Construction Total Designst Oast #4.070.05
2025 608851	Central Mass	Multiple	REPLACEMENT, H-08-003=N-07-002, CREAMERY ROAD OVER WARE RIVER	Z	STBG-BR-OII	\$4,079,853	\$4,079,853	\$3,263,882	\$815,971				MassDOT	Construction, Total Project Cost = \$4,079,853 Design Status = Approved, YOE = 16%
2025 608859	Berkshire Region	Tyringham	TYRINGHAM- SUPERSTRUCTURE REPLACEMENT, T-10-003, JERUSALEM ROAD OVER HOP BROOK	, 1	STBG-BR-Off	\$2,674,467	\$2,674,467	\$2,139,574	\$534,893				MassDOT	
2025 608869	Pioneer Valley	Northampton	NORTHAMPTON- BRIDGE REPLACEMENT, N-19- 068, OLD SPRINGFIELD ROAD OVER THE MILL RIVER	2	STBG-BR-Off	\$3,962,792	\$3,962,792	\$3,170,234	\$792,558				MassDOT	
2025 609076	Berkshire Region	Great Barringtor	GREAT BARRINGTON- BRIDGE REPLACEMENT, G- 11-006, COTTAGE STREET OVER HOUSATONIC RIVER	• 1	STBG-BR-Off	\$4,872,013	\$4,872,013	\$3,897,610	\$974,403				MassDOT	
2025 609428	Berkshire Region	Lanesborough	LANESBOROUGH- BRIDGE REPLACEMENT, L-03- 010, BRIDGE STREET OVER TOWN BROOK	1	STBG-BR-Off	\$1,996,450	\$1,996,450	\$1,597,160	\$399,290				MassDOT	
2025 610768	Pioneer Valley	Westhampton	WESTHAMPTON- BRIDGE MAINTENANCE, W-27- 028, PERRY HILL ROAD OVER NORTH BROOK OF MANHAN RIVER	2	STBG-BR-Off	\$2,006,150	\$2,006,150	\$1,604,920	\$401,230				MassDOT	
2025 610769	Central Mass	Sutton	SUTTON- BRIDGE MAINTENANCE, S-33-002, MANCHAUG ROAD OVER MUMFORD RIVER	3	STBG-BR-Off	. , ,	\$3,535,554	\$2,828,443	\$707,111				MassDOT	Construction, Total Project Cost = \$3,535,680 YOE = 16%
2025 610777	Berkshire Region	Adams	ADAMS- BRIDGE PRESERVATION, A-04-038, QUALITY STREET OVER HOOSIC RIVER	1	STBG-BR-Off	\$5,799,920	\$5,799,920	\$4,639,936	\$1,159,984				MassDOT	
fety Improvements	Region						\$19,379,007	\$17,441,106	\$1,937,901					
2025 607748	Boston Region	Acton	ACTON- INTERSECTION & SIGNAL IMPROVEMENTS ON SR 2 & SR 111 (MASSACHUSETTS AVENUE) AT PIPER ROAD &	3	HSIP	\$4,382,329		\$865,256	\$96,140		58		MassDOT	
2025 609532	Boston Region	Chelsea	TAYLOR ROAD CHELSEA- TARGETED SAFETY IMPROVEMENTS AND RELATED WORK ON BROADWAY, FROM WILLIAMS STREET TO CITY HALL AVENUE	6	HSIP	\$6,670,001	\$6,670,001	\$6,003,001	\$667,000 8	3			MassDOT	
2025 610714	Statewide	Multiple	PLYMOUTH TO BRAINTREE- GUIDE AND TRAFFIC SIGN REPLACEMENT ON A SECTION OF ROUTE 3		HSIP	\$4,596,732	\$4,596,732	\$4,137,059	\$459,673					
2025 610715	Southeastern	Multiple	FREETOWN TO TAUNTON- GUIDE AND TRAFFIC		HSIP	\$962,278	\$962,278	\$866,050	\$96,228				MassDOT	
2025 610717	Mass Central Mass	Multiple	SIGN REPLACEMENT ON A SECTION OF ROUTE 140 UXBRIDGE TO WORCESTER- GUIDE AND	2	HSIP	\$6,188,600	\$6,188,600	\$5,569,740	\$618,860				MassDOT	Construction, Total Project Cost = \$6,188,60
2025 0107 17	Central Mass	manple	TRAFFIC SIGN REPLACEMENT ON A SECTION OF ROUTE 146	5	nor	φ0,100,000	φ0,100,000	\$3,309,740	\$010,000				MassDOT	Design Status = Approved, YOE = 16%
idge On-system NHS							\$137,212,798	\$109,770,238	\$27,442,560					
2025 605304	Merrimack Valley	Haverhill	HAVERHILL- BRIDGE REPLACEMENT, H-12-007 & H-12-025, BRIDGE STREET (SR 125) OVER THE MERRIMACK RIVER AND THE ABANDONED B&M RR (PROPOSED BIKEWAY)	4	NHPP	\$116,320,512	\$27,949,092	\$22,359,274	\$5,589,818					Project ACd over 2024-2028.
2025 606522	Merrimack Valley	Andover	ANDOVER- BRIDGE REHABILITATION, A-09-036, I- 495 OVER ST 28 (SB), A-09-037, I-495 OVER B&M AND MBTA, A-09-041, I-495 OVER ST 28 (NB)	4	NHPP	\$131,458,071	\$20,997,351	\$16,797,881	\$4,199,470					Project ACd over FFY 2024-2028.



														STIP: 2021 - 2025 (
Year MassDOT Project ID	MPO	Municipality	MassDOT Project Description	District	Funding Source	Adjusted TFPC	Total Programmed Funds	Federal Funds	Non Federal Funds	MPO Project Score	PSAC Score	Earmark Details	Proponent	Other Information
2025 606527	Southeastern Mass	New Bedford	REPLACEMENT, N-06-020, I-195 (EB & WB) RAMP C & F OVER ST 18, COUNTY STREET, STATE STREET, MASS COASTAL RAILROAD, PURCHASE STREET, WELD STREET, INCLUDES REPLACING N-	5	NHPP	\$130,624,180	\$23,013,123	\$18,410,498	\$4,602,625				MassDOT	Project ACd over 2023-2027.
2025 608703	Boston Region	Wilmington	06-046, I-195 (EB) RAMP F OVER WELD STREET WILMINGTON- BRIDGE REPLACEMENT, W-38-029	4	NHPP	\$17,133,432	\$17,133,432	\$13,706,746	\$3,426,686				MassDOT	
2025 609466	Merrimack	Haverhill	(2KV), ST 129 LOWELL STREET OVER I 93 HAVERHILL- BRIDGE REPLACEMENT, H-12-040, I-		NHPP	\$99,783,090	\$33,701,001	\$26,960,801	\$6,740,200					Project ACd over 2023-2026.
	Valley		495 (NB & SB) OVER MERRIMACK RIVER			<i>••••</i> , •••, •••	····	+ ,,,	<i>•••••••••••••••••••••••••••••••••••••</i>					
2025 610776	Boston Region	Cambridge	CAMBRIDGE- BRIDGE MAINTENANCE, C-01-031, US ROUTE 3 OVER ROUTE 2 & ROUTE 16 OVER ALEWIFE MBTA STATION	6	NHPP	\$14,418,799	\$14,418,799	\$11,535,039	\$2,883,760				MassDOT	
Ion-Interstate Pavemer	nt						\$65,305,061	\$52,244,049	\$13,061,012					
2025 608819	Cape Cod	Barnstable	BARNSTABLE- RESURFACING AND RELATED WORK ON ROUTE 6	5	NHPP	\$11,525,760	\$11,525,760	\$9,220,608	\$2,305,152				State	
2025 609402	Boston Region	Multiple		3	NHPP	\$21,714,852	\$21,714,852	\$17,371,882	\$4,342,970				MassDOT	
2025 610719	Statewide	Multiple	BURLINGTON TO TYNGSBOROUGH- PAVEMENT PRESERVATION ON ROUTE 3	4	NHPP	\$16,284,350	\$16,284,350	\$13,027,480	\$3,256,870					
2025 610721	Statewide	Multiple	HARDWICK- NEW BRAINTREE- WARE- RESURFACING OF ROUTE 32	2	NHPP	\$4,530,973	\$4,530,973	\$3,624,778	\$906,195					
2025 610722	Boston Region	Multiple	ACTON- BOXBOROUGH- LITTLETON- PAVEMENT PRESERVATION ROUTE 2	3	NHPP	\$8,124,073	\$8,124,073	\$6,499,258	\$1,624,815				MassDOT	
2025 610731	Montachusett	Multiple	FITCHBURG- LEOMINSTER- PAVEMENT PRESERVATION AND RELATED WORK ON ROUTE	3	NHPP	\$3,125,053	\$3,125,053	\$2,500,042	\$625,011				MassDOT	
nterstate Pavement			2				\$25,379,376	\$22,841,438	\$2,537,938					
2025 610725	Northern Middlesex	Multiple	CHELMSFORD- INTERSTATE PRESERVATION ON I- 495	3	NHPP-I	\$8,570,963	\$8,570,963	\$7,713,867	\$857,096				MassDOT	N/A
2025 610726	Boston Region	Multiple	MEDFORD- WINCHESTER- STONEHAM- INTERSTATE PAVEMENT PRESERVATION ON 193	4	NHPP-I	\$16,808,413	\$16,808,413	\$15,127,572	\$1,680,841				MassDOT	
Bridge Systematic Main	ntenance						\$9,999,796	\$7,999,837	\$1,999,959					
2025 610770	Boston Region	Randolph	RANDOLPH- STEEL SUPERSTRUCTURE CLEANING (FULL REMOVAL) AND PAINTING OF R- 01-004	6	NHPP	\$2,726,099	\$2,726,099	\$2,180,879	\$545,220				MassDOT	
2025 610771	Statewide		DISTRICT 5- SYSTEMATIC BRIDGE PRESERVATION ALONG I-95	5	NHPP	\$1,490,700	\$1,490,700	\$1,192,560	\$298,140					
2025 610772	Statewide		DISTRICT 4- SYSTEMATIC BRIDGE PRESERVATION	4	NHPP	\$1,983,699	\$1,983,699	\$1,586,959	\$396,740					
2025 610773	Statewide		DISTRICT 3- SYSTEMATIC BRIDGE MAINTENANCE AT VARIOUS LOCATIONS	3	NHPP	\$1,490,700	\$1,490,700	\$1,192,560	\$298,140					
2025 610774	Statewide		DISTRICT 2- SYSTEMATIC BRIDGE MAINTENANCE AT VARIOUS LOCATIONS	2	NHPP	\$1,786,598	\$1,786,598	\$1,429,278	\$357,320					
2025 610775	Statewide		DISTRICT 1- SYSTEMATIC BRIDGE MAINTENANCE AT VARIOUS LOCATIONS	1	NHPP	\$522,000	\$522,000	\$417,600	\$104,400					
Bridge On-system Non-	NHS						\$10,494,346	\$8,395,477	\$2,098,869					
2025 604136	Pioneer Valley	Multiple	MONSON- PALMER- BRIDGE REPLACEMENT, M-27- 007=P-01-007, STATE AVENUE OVER THE QUABOAG RIVER	2	NHPP	\$10,494,346	\$10,494,346	\$8,395,477	\$2,098,869				MassDOT	
Roadway Improvements	S						\$1,160,000	\$928,000	\$232,000					
2025 609377	Statewide		DISTRICT 3- STORMWATER IMPROVEMENTS AT VARIOUS LOCATIONS ON THE CHARLES RIVER	3	STBG	\$1,160,000	\$1,160,000	\$928,000	\$232,000					
Section 2B / State Priori		on Projects					\$96,089,045 \$17,427,602	\$82,408,281 \$15,684,842	\$13,680,764					
ntersection Improveme 2025 607748	Boston Region	Acton	ACTON- INTERSECTION & SIGNAL	3	HSIP	\$4,382,329	\$17,427,602 \$3,420,933	\$15,684,842 \$3,078,840	\$1,742,760 \$342,093		58		MassDOT	
2023 607746	DUSION Region	ACION	IMPROVEMENTS ON SR 2 & SR 111 (MASSACHUSETTS AVENUE) AT PIPER ROAD & TAYLOR ROAD	3	nor	\$ 4 ,302,329	\$3,420,933	Ф З,078,640	\$342,093		50		MassDOT	
2025 608433	Central Mass	Webster	WEBSTER- INTERSECTION IMPROVEMENTS AT I- 395 RAMPS (EXIT 2) AT ROUTE 16 (EAST MAIN STREET) AND SUTTON ROAD	3	HSIP	\$7,107,314	\$4,000,000	\$3,600,000	\$400,000	18	63		MassDOT	Construction, STBG + SW HSIP Total Project Cost = \$7,107,314, Design Status = 25%, YOE = 16%
2025 608567	Statewide	Peabody	PEABODY- IMPROVEMENTS AT ROUTE 114 AT SYLVAN STREET, CROSS STREET, NORTHSHORE MALL, LORIS ROAD, ROUTE 128 INTERCHANGE AND ESQUIRE DRIVE	4	HSIP	\$3,433,600	\$3,433,600	\$3,090,240	\$343,360					
2025 609392	Merrimack	Rowley	ROWLEY- SAFETY IMPROVEMENTS AT ROUTE 1,	4	HSIP	\$2,368,068	\$2,368,068	\$2,131,261	\$236,807	4.08			MassDOT	
	Valley		CENTRAL AND GLEN STREETS											



														STIP: 2021 - 2025 (E
Year MassDOT Project ID	MPO	Municipality	MassDOT Project Description	District	Funding Source	Adjusted TFPC	Total Programmed Funds	Federal Funds	Non Federal Funds	MPO Project Score	PSAC Score	Earmark Details	Proponent	Other Information
2025 610665	Boston Region	Stoneham	STONEHAM- INTERSECTION IMPROVEMENTS AT ROUTE 28 (MAIN STREET), NORTH BORDER ROAD AND POND STREET	4	HSIP	\$4,205,001	\$4,205,001	\$3,784,501	\$420,500				MassDOT	
Roadway Reconstructio	n						\$67,676,711	\$57,935,653	\$9,741,058					
2025 602659	Central Mass	Multiple	CHARLTON- OXFORD- RECONSTRUCTION ON ROUTE 20, FROM RICHARDSON'S CORNER EASTERLY TO ROUTE 12, INCLUDES REHAB OF C- 06-023 & REPLACEMENT OF O-06-002	3	NHPP	\$74,197,812	\$4,000,000	\$3,200,000	\$800,000	22	50.3		MassDOT	Construction, Total Project Cost = \$74,197,812 Project is AC'd between 2022 and 2024, Desig Status = 25%, 4% YOE
2025 607977	Boston Region	Multiple	HOPKINTON- WESTBOROUGH- RECONSTRUCTION OF I-90/I-495 INTERCHANGE	3	NHPP-I	\$281,640,202	\$15,000,000	\$13,500,000	\$1,500,000				MassDOT	Project ACd over 2022-2027. TFPC = \$270,807,887. Total Construction Cost = \$395M. HIP-BR = \$40M, NHPP-I =
2025 607977	Boston Region	Multiple	HOPKINTON- WESTBOROUGH- RECONSTRUCTION OF I-90/I-495 INTERCHANGE	3	NFP-I	\$281,640,202	\$22,942,846	\$20,648,561	\$2,294,285				MassDOT	Project ACd over 2022-2027. TFPC = \$270,807,887. Total Construction Cost = \$395M. HIP-BR = \$40M, NHPP-I =
2025 608049	Southeastern Mass	Fall River	FALL RIVER- CORRIDOR IMPROVEMENTS ON ROUTE 79/DAVOL STREET	5	NHPP	\$101,699,000	\$20,733,865	\$16,587,092	\$4,146,773				MassDOT	Project ACd over 2022-2026. TFPC= \$101,699,000
2025 S10789	Statewide	Multiple	Safe Routes to School (SRTS) Infrastructure FFY 2025		TAP	\$4,872,000	\$5,000,000	\$4,000,000	\$1,000,000					
ntelligent Transportation	n Systems					1	\$9,104,563	\$7,283,650	\$1,820,913					
2025 610796	Statewide		STATEWIDE- INTELLIGENT TRANSPORTATION SYSTEMS (YEAR 2025)	1	NHPP	\$9,104,563	\$9,104,563	\$7,283,650	\$1,820,913					
ADA Retrofits				1		1	\$1,880,169	\$1,504,135	\$376,034					
2025 610797	Statewide		DISTRICT 1- ADA RETROFITS AT VARIOUS LOCATIONS (2025)	1	ТАР	\$1,880,169	\$1,880,169	\$1,504,135						
Section 2C / State Priori	itized Expansion F	Projects		1			\$33,273,804	\$26,619,043	\$6,654,761					
Bicycle and Pedestrian							\$33,273,804	\$26,619,043	\$6,654,761					
2025 606890	Berkshire Region	Multiple	ADAMS- NORTH ADAMS- ASHUWILLTICOOK RAIL TRAIL EXTENSION TO ROUTE 8A (HODGES CROSS ROAD)	1	CMAQ	\$7,914,100	\$7,274,100	\$5,819,280	\$1,454,820		27	HPP 2850	Adams- North Adams	Construction/ PSAC Score 27; (SAFETEA-LU, HPP 2850 - MA Berkshire County Bike Paths, Design & Construction - \$5,007,375 (Earmark
2025 607570	Berkshire Region	Lee	LEE- BIKEWAY CONSTRUCTION, FROM STOCKBRIDGE T.L. TO WEST PARK STREET (PHASE 1)	1	CMAQ	\$6,459,604	\$6,459,604	\$5,167,683	\$1,291,921		28		Lee	
2025 609289	Berkshire Region	Pittsfield	PITTSFIELD- ASHUWILLTICOOK BIKE TRAIL EXTENSION, CRANE AVENUE TO MERRILL ROAD	1	CMAQ	\$2,088,000	\$2,088,000	\$1,670,400	\$417,600		25		Pittsfield	
2025 610657	Pioneer Valley	Multiple	EASTHAMPTON- NORTHAMPTON- INSTALLATION OF A SHARED-USE PATH ALONG MOUNT TOM ROAD FROM THE MANHAN TRAIL TO ATWOOD DRIVE	2	CMAQ	\$3,165,141	\$3,165,141	\$2,532,113	\$633,028		37.5		MassDOT	
2025 610660	Boston Region	Multiple	SUDBURY- WAYLAND- MASS CENTRAL RAIL TRAIL (MCRT)	3	CMAQ	\$4,524,001	\$4,524,001	\$3,619,201	\$904,800				DCR	
2025 610674	Boston Region	Newton	NEWTON- RECONSTRUCTION OF COMMONWEALTH AVENUE (ROUTE 30), FROM EAST OF AUBURN STREET TO ASH STREET	6	CMAQ	\$5,914,556	\$5,914,556	\$4,731,645	\$1,182,911	51			Newton	
2025 610680	Boston Region	Natick	NATICK- LAKE COCHITUATE PATH	3	CMAQ	\$3,848,402	\$3,848,402	\$3,078,722	\$769,680				MassDOT	
Section 3 / Planning/Adj	justments/Pass-th	roughs					\$176,559,839	\$165,811,018	\$10,748,821		,			
ward Adjustments, Cha	ange Orders, etc.						\$15,321,920	\$12,383,683	\$2,938,237					
2025 S10689	Statewide		Award Adjustments, change orders, etc. (FFY 2025)		STBG-BR-Off	\$17,772,692	\$810,944	\$648,755						
2025 S10689	Statewide		Award Adjustments, change orders, etc. (FFY 2025)		CMAQ	\$17,772,692	\$608,208	\$486,566	\$121,642					
2025 S10689	Statewide		Award Adjustments, change orders, etc. (FFY 2025)		HSIP	\$17,772,692	\$1,261,469	\$1,135,322	\$126,147					
2025 S10689	Statewide		Award Adjustments, change orders, etc. (FFY 2025)		NHPP	\$17,772,692	\$10,208,466	\$8,166,773	\$2,041,693					
2025 S10689	Statewide		Award Adjustments, change orders, etc. (FFY 2025)		STBG	\$17,772,692	\$2,230,097	\$1,784,078	\$446,019					
2025 S10689	Statewide		Award Adjustments, change orders, etc. (FFY 2025)		TAP	\$17,772,692	\$202,736	\$162,189	\$40,547					
State Planning & Resea	arch						\$19,112,005	\$15,289,604	\$3,822,401					
2025 S10698	Statewide		State Planning and Research Work Program I (SPR I), Planning (FFY 2026)		PL	\$21,506,761	\$13,874,445	\$11,099,556	\$2,774,889					
2025 S10699	Statewide		State Planning and Research Work Program II (SPR II), Research (FFY 2026)		PL	\$8,118,269	\$5,237,560	\$4,190,048	\$1,047,512					
Aetropolitan Planning							\$12,511,095	\$10,008,876	\$2,502,219					
2025 S10708	Statewide		Metropolitan Planning (FFY 2026 UPWPs) - PL		PL	\$12,861,355	\$11,087,375	\$8,869,900						
2025 S10712	Statewide		Metropolitan Planning (FFY 2026 UPWPs) - SPR		PL	\$1,651,515	\$1,423,720	\$1,138,976						
Recreational Trails	Statowide		Pagraptional Trails (EEV 2025)		DEC	¢4 700 757	\$1,483,411 \$1,482,411	\$1,186,729 \$1,186,720						
2025 S10730	Statewide		Recreational Trails (FFY 2025)		REC	\$1,720,757	\$1,483,411	\$1,186,729						
ailroad Grade Crossing	gs						\$2,222,222	\$1,777,778	\$444,444					



														STIP: 2021 - 2025 (D)
Year MassDOT Project ID	N/P()	Municipality	MassDOT Project Description	District	Funding Source	Adjusted TFPC	Total Programmed Funds	Federal Funds	Non Federal Funds	MPO Project Score	PSAC Score	Earmark Details	Proponent	Other Information
2025 S10735	Statewide		Railroad Grade Crossings (FFY 2025)		RRHE	\$2,577,778	\$1,111,111	\$888,889	\$222,222					
2025 S10735	Statewide		Railroad Grade Crossings (FFY 2025)		RRPD	\$2,577,778	\$1,111,111	\$888,889	\$222,222					
SRTS Education							\$1,749,186	\$1,399,349	\$349,837					
2025 S10740	Statewide		SRTS Education (FFY 2025)		TAP	\$2,029,056	\$1,749,186	\$1,399,349	\$349,837					
Transit Grant Program							\$1,975,000	\$1,580,000	\$395,000					
2025 S10745	Statewide		Transit Grant Program (FFY 2025)		TAP	\$2,291,000	\$1,975,000	\$1,580,000	\$395,000					
ABP GANS Repaymer	nt						\$122,185,000	\$122,185,000	\$0					
2025 S10776	Statewide		ABP GANS FFY 2025		NHPP-G	\$141,734,600	\$122,185,000	\$122,185,000	\$0					

Transit Agency	FTA Activity Line Item	Project Description	Carryover (unobligated)	Federal Funds	RTACAP	МАР	S
5307 BAT		ACQUIRE HVAC Intermodal and Admin Buildings		\$200,000	\$50,000	\$0	
BAT		REHAB/RENOVATE - MAINTENANCE FACILITY		\$40,000	\$10,000	\$0	
BAT		REHAB/RENOVATE - YARDS AND SHOPS Fuel Tanks		\$400,000	\$100,000	\$0	
BAT		ACQUIRE ASSOC CAP MAINT ITEMS		\$100,000	\$25,000	\$0	
BAT		PURCHASE RADIOS		\$120,000	\$30,000	\$0	
BAT		REHAB/RENOVATE TERMINAL, INTERMODAL (TRANSIT)		\$40,000	\$10,000	\$0	
BAT BAT		OPERATING ASSISTANCE - Operating/PM/ADA		\$2,500,000	\$0	\$0	\$2
		BUY REPLACEMENT 40-FT BUS (4)		\$1,658,584	\$450,000	\$0	
BAT BAT		REHAB/RENOVATE - BUS PARK & RIDE LOT ACQUIRE - MISC SUPPORT EQUIPMENT		\$80,000 \$80,000	\$20,000 \$20,000	\$0 \$0	
BRTA		PREVENTIVE MAINTENANCE		\$80,000	\$20,000	\$0 \$0	
CATA				\$100,000	\$40,000	\$0 \$0	
CATA		ACQUIRE - SHOP EQ/COMP/SFTWR		\$55,000	\$13,750		
CCRTA		MOBILITY MANAGEMENT		\$1,200,000	\$0	 \$0	
CCRTA				\$800,000	\$0	\$0	<u> </u>
CCRTA		111209 BUY REPLACEMENT TROLLEY BUS		\$414,228	\$103,557	\$0	
CCRTA		BUY REPLACEMENT <30 FT BUS		\$190,960	\$47,740	\$0	
CCRTA		NON FIXED ROUTE ADA PARA SERV		\$600,000	\$0	\$0	
CCRTA	119302	CONSTRUCTION - BUS SHELTERS		\$30,400	\$7,600	\$0	
CCRTA		PREVENTIVE MAINTENANCE		\$5,642,739	\$0	\$0	\$1
		BUY REPLACEMENT 30-FT BUS (Assumes \$736,619 allocation of Statewide		∲∲- 			
CCRTA	111203	5339 funds)		\$589,295	\$147,324	\$0	
GATRA	114220	ACQUIRE - MISC SUPPORT EQUIPMENT		\$176,000	\$44,000	\$0	
GATRA	111203	BUY REPLACEMENT 30-FT BUS - 2		\$800,000	\$200,000	\$0	
GATRA	117A00	PREVENTIVE MAINTENANCE		\$3,750,000	\$0	\$0	Ś
GATRA	117L00	MOBILITY MANAGEMENT		\$140,000	\$0	\$0	
GATRA	442400	SHORT RANGE TRANSIT PLANNING		\$80,000	\$0	\$0	
GATRA		OPERATING ASSISTANCE		\$600,000	\$0	\$0	ç
GATRA		NON FIXED ROUTE ADA PARA SERV		\$1,200,000	\$0	\$0	ç
LRTA		Terminal & Building Equipment and Maintenance		\$225,000	\$56,250	\$0	
LRTA		BUY REPLACEMENT FIXED ROUTE VANS (2)		\$240,000	\$60,000	\$0	
LRTA		BUY ASSOC CAP MAINT ITEMS (IT EQUIPMENT)		\$12,000	\$3,000	\$0	
LRTA	a la sua sua sua sua sua sua si	BUY CAPITAL SPARE PARTS 2021		\$80,000	\$20,000	\$0	
LRTA		SHORT RANGE TRANSIT PLANNING (NMCOG) 2021		\$88,000	\$0	\$0	
LRTA LRTA		BUY REPLACEMENT 35-FT DIESEL BUSES (8) OPERATING ASSISTANCE 2021		\$3,200,000	\$800,000	\$0 \$0	\$3
MART				\$3,349,756	\$0 \$40,000	\$0 \$0	ф Э
MART		New Automatic Passenger Counters (45) Rehab Fitchburg Intermodal Center		\$160,000 \$40,000	\$40,000	\$0 \$0	
MART		Rehab Fitchburg Admin/Maintenance Facility - Stairs		\$40,000	\$10,000		
MART		Replace/Upgrade IT Related Support Equipment		\$200,000	\$50,000	\$0	
MART		ACQUIRE - SUPPORT VEHICLES		\$28,000	\$7,000	\$0	
MART		Rehab Fitchburg Admin/Maintenance Facility - Pavement		\$36,000	\$9,000		
MART		Buy Replacement Cutaways (5)		\$272,000	\$68,000		
MART		Rehab Fitchburg Admin/Maintenance Facility - Fire Safety		\$28,000	\$7,000	\$0	
MART		ADA Operating Assistance		\$300,000	\$0	\$0	
MART		Replacement Engines on 35' Buses (2)		\$40,000	\$10,000	\$0	
MART		Rehab of Fitchburg Admin/Maintenance Facility		\$140,000	\$35,000	\$0	
MART		Rehab Gardner Maintenance Facility		\$16,000	\$4,000	\$0	
MART		Rehab Leominster Admin/Storage Facility		\$120,000	\$30,000	\$0	
MART	300901	50/50 Federal Operating Assistance		\$2,100,000	\$0	\$0	\$2
MBTA	121200	Revenue Vehicle Program - 5307		\$97,660,130	\$0	\$0	
MBTA		Signals/Systems Upgrade Program - 5307	[\$48,000,000	\$0	\$0	
MBTA		Stations and Facilities Program - 5307		\$5,010,366	\$0	\$0	
MVRTA		SHORT RANGE TRANSIT PLANNING		\$80,000	\$0	\$0	
MVRTA		SGR Replace Security Camera system at McGovern Center		\$104,800	\$26,200	\$0	
MVRTA		PREVENTIVE MAINTENANCE		\$2,796,775	\$0	\$0	Ş
MVRTA		OPERATING ASSISTANCE		\$558,120	\$0	\$0	S
MVRTA		Riverbank Stabilization Construction	 -	\$1,400,265	\$350,065	\$0	
MVRTA		Replace 16 Model Yr 2015 vans with new Delivery 2021	_	\$590,240	\$590,240	\$0	
MVRTA		NON FIXED ROUTE ADA PARA SERV		\$1,392,850	\$0	\$0	3
MVRTA	114211	SGR Replace 1 model yr 2016 supervisory vehicle		\$38,320	\$9,580 \$384,000	\$0	
MWRTA		TERMINAL, INTERMODAL (TRANSIT) - BLANDIN		\$384,000		\$0	

SCA	TDC	Local Funds	Total Cost
\$0	\$0	\$0	\$250,000
\$0	\$0	\$0	
\$0		\$0	
\$0		\$0	
\$0		\$0	
\$0		\$0	
\$2,500,000	\$0 \$0	\$0 \$0	
\$0 \$0	\$0 \$0	\$0 \$0	
\$0 \$0	\$0 \$0	\$0 \$0	\$100,000
\$0	\$0	\$0	
\$0	\$0	\$71,250	
\$0		\$0	\$68,750
\$300,000			
\$800,000		\$0	
\$0		\$0	
\$0 \$150,000		\$0	
\$150,000 \$0	\$0 \$0	\$0 \$0	
پر \$1,410,685	\$0 \$0	\$0 \$0	\$38,000 \$7,053,424
φ1,410,000	φυ	φ0	ψ1,000,424
\$0	\$294,678	\$0	\$1,473,238
\$0	\$0	\$0	
\$0	\$0	\$0	
\$937,500	\$0	\$0	\$4,687,500
\$35,000	\$0	\$0	\$175,000
\$20,000	\$0	\$0	
\$600,000	\$0	\$0 \$0	
\$300,000 \$0	\$0 \$0	\$0 \$0	\$1,500,000 \$281,250
\$0 \$0	\$0 \$0	\$0 \$0	
\$0			
\$0			
\$0			
\$0		\$0	
\$3,943,176		\$3,080,375	
\$0	\$0	\$0	
\$0	\$0	\$0 \$0	
\$0 \$0	\$0 \$0	\$0 \$0	\$10,000 \$250,000
\$0 \$0	\$0 \$0	\$0 \$0	\$35,000
\$0		\$0	
\$0		\$0	
\$0		\$0	
\$75,000		\$0	
\$0		\$0	
\$0	\$0	\$0	\$175,000
\$0 \$0	\$0 \$0	\$0 \$0	\$20,000 \$150,000
پر \$2,100,000	\$0 \$0	\$0 \$0	\$130,000
\$0 \$0	\$0 \$0	\$24,415,033	\$122,075,163
\$0	\$0	\$12,000,000	\$60,000,000
\$0	\$0	\$1,252,592	\$6,262,958
\$0	\$0	\$20,000	\$100,000
\$0	\$0	\$0	\$131,000
\$699,195	\$0	\$0	\$3,495,970
\$558,120	\$0 \$0	\$0	\$1,116,240
\$0 \$0	\$0 \$0	\$0 \$0	\$1,750,330 \$1,180,480
\$0 \$348,215		\$0 \$0	\$1,180,480 \$1,741,065
₹346,215 \$0	\$0 \$0	\$0 \$0	
		\$0 \$0	
ΨΟ	Ψ	Ψ	φ1 00,000

Transit Agency	FTA Activity Line Item	Project Description	Carryover (unobligated)	Federal Funds	RTACAP	МАР	S
MWRTA		TERMINAL, INTERMODAL (TRANSIT) - Framingham Commuter Rail Station (FCRS)		\$125,000	\$175,000	\$0	
MWRTA	117C00	NON FIXED ROUTE ADA PARA SERV	 I I	\$1,889,069	\$0	\$0	
MWRTA	440000	TECHNOLOGY SUPPORT/CAPITAL OUTREACH	r 	\$150,000	\$180,000	\$0	
PVTA		Bus Shelters, Benches, Trash Recepticles		\$78,584	\$19,646	\$0	
PVTA		Rehab of UMTS Maintenance Facility, Year 2 - Drainage and Electrical		\$1,424,000	\$356,000	\$0 \$0	
PVTA		Administration Building - Slate Roof Restoration	 	\$40,000	\$10,000		
PVTA		Information Technology Systems	! ! 	\$1,188,187	\$1,188,187	\$0	
PVTA			: 	\$4,409,697	\$0	\$0	\$1
PVTA		REHAB/REBUILD 35-FT BUS (6)	i 	\$1,200,000	\$300,000	\$0	
PVTA PVTA		PLANNING Bus Stop Signage and Lighting	}	\$192,000	\$0 \$4,000	\$0	
PVTA	119400	Replace Northampton Maintenance Facility Bus Wash System, Year 2	, , , ,	\$16,000 \$88,000	\$4,000 \$22,000	\$0 \$0	
PVTA	114402	Purchase/Replace Shop Equipment	i 	\$120,000	\$30,000		
PVTA	119406	Bicycle access equipment for buses and shelters	} !	\$5,600	\$1,400	\$0	
PVTA		ADA OPERATING ASSISTANCE	! 	\$1,287,796	\$0	\$0	
PVTA		Environmental Compliance		\$40,000	\$10,000	\$0	
PVTA		REHAB/REBUILD 40-FT BUS (9)	 	\$2,340,000	\$585,000	\$0	
SRTA		SHORT RANGE TRANSIT PLANNING	<u></u> 	\$72,000	\$0	\$0	
SRTA	300901	UP TO 50% FEDERAL SHARE - Operating	 ! ! !	\$6,285,432	\$0	\$0	\$6
SRTA	114220	ACQUIRE - TRANSIT ENHANCEMENTS		\$8,000	\$2,000	\$0	
SRTA		ADA OPERATING ASSISTANCE		\$160,000	\$0	\$0	
SRTA		ACQUIRE - MISC OPS/MAINT SUPPORT EQUIPMENT	, , , ,	\$32,000	\$8,000	\$0	
SRTA		ACQUIRE - OPS/MAINT SUPPORT VEHICLES REPLACEMENTS (1)	i 	\$32,000	\$8,000	\$0	
SRTA		LEASE ASSOC CAP MAINT ITEMS (Tire Lease)	i 	\$72,000	\$18,000	\$0	
SRTA		ACQUIRE - ADP HARDWARE / SOFTWARE (ITS)	 	\$120,000	\$30,000	\$0	
SRTA		PREVENTIVE MAINTENANCE ENGINEERING & DESIGN - BUS SUPPORT EQUIP/FACILITIES	i 	\$800,000	\$0	\$0	
SRTA WRTA		ACQUIRE - ADP SOFTWARE	i 	\$30,000 \$260,000	\$7,500 \$65,000	\$0 \$0	
WRTA		ACQUIRE - MISC SUPPORT EQUIPMENT	! 	\$40,000	\$10,000		
WRTA		BUY ASSOC CAP MAINT ITEMS	<u></u>	\$597,977	\$149,494	\$0 \$0_	
WRTA		PURCHASE SIGNAGE	i i	\$16,000	\$4,000	\$0; \$0;	
WRTA		ACQUIRE - SUPPORT VEHICLES		\$157,600	\$39,400	\$0	
WRTA		REHAB/RENOVATE - BUS TERMINAL	 	\$40,000	\$10,000	\$0	
WRTA		BUY REPLACEMENT 40-FT BUS	 	\$1,282,910	\$1,282,911	\$0	
WRTA	111215	Miscellaneous Equipment	 !	\$105,840	\$26,460	\$0 \$0	
WRTA		ACQUIRE - ADP HARDWARE		\$40,000	\$10,000	\$0	
WRTA		PURCHASE BUS SHELTERS		\$30,000	\$7,500	\$0	
WRTA	300901	UP TO 50% FEDERAL SHARE		\$5,970,843	\$0	\$0	\$5
5309			Subtotal	\$221,377,363	\$8,449,804	\$0	\$29
MBTA	132303	Green Line Extension		\$100,000,000	\$0	\$0	
5310			Subtotal	\$100,000,000	\$0	\$0	
MassDOT	111200	Mobility Assistance Program		\$6,035,578	\$0	\$4,000,000	
			Subtotal		\$0	\$4,000,000	
5311							
MassDOT	300900	Rural Formula		\$3,749,029	\$0	\$0	
NRTA	300900	Rural Operating Assistance	k 	\$593,550	\$0	\$0	
VTA	300901	UP TO 50% FEDERAL SHARE		\$1,500,000	\$0	\$0	\$1
			Subtotal	\$5,842,579	\$0	\$0	\$1
<mark>5337</mark> GATRA	123402	REHAB/RENOV - RAIL STATION		\$1,102,941	\$0	\$0	
MBTA		Bridge & Tunnel Program - 5337	 	\$23,927,558	\$0	\$0	
MBTA		Signals/Systems Upgrade Program - 5337	÷ 	\$62,601,253	\$0	\$0	
MBTA		IStations and Facilities Program - 5337	÷ 	\$61,231,326	\$0 \$0	\$0 \$0	
WRTA		TERMINAL, INTERMODAL (TRANSIT)	 	\$2,494,589	\$0	\$0	
			Subtotal		\$0	\$0	
5339							
BRTA		BUY REPLACEMENT 35-FT BUS (1) Fixed Route (5339)	¦ 	\$397,490	\$99,373	\$0	
BRTA		BUY REPLACEMENT <30 FT BUS (2) Fixed Route (5339)	; }	\$218,581	\$54,645	\$0	
CCRTA			}	\$392,516	\$98,129	\$0	
		ACQUIRE - ADP HARDWARE	 	\$22,240	\$5,560	\$0 \$0	
CCRTA	117000	113400 -> REHAB/RENOVATE BUS STATIONS	<u> </u>	\$318,708	\$79,677	\$0	

SCA	TDC	Local Funds	Total Cost
\$0	\$0	\$0	\$300,000
\$472,267	\$0	\$0	\$2,361,336
\$0	\$0	\$0	\$330,000
\$0		\$0	
\$0	\$0	\$0	\$1,780,000
\$0 \$0		\$0 \$0	\$50,000
\$0 \$1,102,424	\$0 \$0	\$0 \$0	\$2,376,374 \$5,512,121
\$1,102,424 \$0	\$0 \$0	\$0 \$0	\$1,500,000
\$48,000	\$0	\$0	\$240,000
\$0	\$0	\$0	\$20,000
\$0	\$0	\$0	\$110,000
\$0	\$0	\$0	
\$0	\$0	\$0	
\$321,949		\$0	
\$0		\$0	
\$0 \$0	\$0 \$0	\$0 \$18,000	\$2,925,000
ە 0 \$6,285,432	\$0 \$0	\$18,000 \$0	\$90,000 \$12,570,864
φ0,203,432 \$0	\$0 \$0	\$0 \$0	\$10,000 \$10,000
\$40,000	\$0	\$0	\$200,000
\$0	\$0	\$0	\$40,000
\$0	\$0	\$0	\$40,000
\$0	\$0	\$0	\$90,000
\$0	\$0	\$0	\$150,000
\$200,000	\$0	\$0	\$1,000,000
\$0	\$0	\$0	\$37,500
\$0 \$0	\$0	\$0	\$325,000
\$0 \$0	\$0 \$0	\$0 \$0	\$50,000 \$747,471
\$0 \$0	\$0 \$0	\$0 \$0	\$20,000
\$0			
\$0			
\$0		\$0	
\$0	\$0	\$0	\$132,300
\$0	\$0	\$0	\$50,000
\$0	\$0	\$0	
\$5,970,843	\$0	\$0	
\$29,217,806	\$411,514	\$40,879,250	\$308,876,694
\$0	\$0		
\$0	\$0	\$100,000,000	\$200,000,000
\$0			
\$0 \$0			\$10,035,578 \$10,035,578
\$0	\$0	\$0	\$10,035,578
\$0 \$0	\$0 \$0	\$0 \$3,749,029	\$10,035,578 \$7,498,058
\$0 \$0 \$0	\$0 \$0 \$0	\$0 \$3,749,029 \$593,550	\$10,035,578 \$7,498,058 \$1,187,100
\$0 \$0	\$0 \$0	\$0 \$3,749,029	\$10,035,578 \$7,498,058
\$0 \$0 \$0 \$1,500,000 \$1,500,000	\$0 \$0 \$0 \$0 \$0 \$0	\$0 \$3,749,029 \$593,550 \$0 \$4,342,579	\$10,035,578 \$7,498,058 \$1,187,100 \$3,000,000 \$11,685,158
\$0 \$0 \$1,500,000 \$1,500,000 \$1,500,000 \$0	\$0 \$0 \$0 \$0 \$0 \$0 \$0 \$0	\$0 \$3,749,029 \$593,550 \$0 \$4,342,579 \$275,735	\$10,035,578 \$7,498,058 \$1,187,100 \$3,000,000 \$11,685,158 \$1,378,676
\$0 \$0 \$1,500,000 \$1,500,000 \$1,500,000 \$0 \$0	\$0 \$0 \$0 \$0 \$0 \$0 \$0 \$0 \$0	\$0 \$3,749,029 \$593,550 \$0 \$4,342,579 \$275,735 \$5,981,890	\$10,035,578 \$7,498,058 \$1,187,100 \$3,000,000 \$11,685,158 \$1,378,676 \$29,909,448
\$0 \$0 \$1,500,000 \$1,500,000 \$0 \$0 \$0 \$0	\$0 \$0 \$0 \$0 \$0 \$0 \$0 \$0 \$0 \$0 \$0	\$0 \$3,749,029 \$593,550 \$0 \$4,342,579 \$4,342,579 \$275,735 \$5,981,890 \$15,650,313	\$10,035,578 \$7,498,058 \$1,187,100 \$3,000,000 \$11,685,158 \$1,378,676 \$29,909,448 \$78,251,566
\$0 \$0 \$1,500,000 \$1,500,000 \$0 \$0 \$0 \$0 \$0	\$0 \$0 \$0 \$0 \$0 \$0 \$0 \$0 \$0 \$0 \$0 \$0 \$0	\$0 \$3,749,029 \$593,550 \$0 \$4,342,579 \$275,735 \$5,981,890 \$15,650,313 \$15,307,832	\$10,035,578 \$7,498,058 \$1,187,100 \$3,000,000 \$11,685,158 \$11,378,676 \$29,909,448 \$78,251,566 \$76,539,158
\$0 \$0 \$1,500,000 \$1,500,000 \$1,500,000 \$0 \$0 \$0 \$0 \$0 \$0 \$0 \$0	\$0 \$0 \$0 \$0 \$0 \$0 \$0 \$0 \$0 \$0 \$0 \$0 \$0 \$	\$0 \$3,749,029 \$593,550 \$0 \$4,342,579 \$275,735 \$5,981,890 \$15,650,313 \$15,307,832 \$623,647	\$10,035,578 \$7,498,058 \$1,187,100 \$3,000,000 \$11,685,158 \$1,378,676 \$29,909,448 \$78,251,566 \$76,539,158 \$3,118,236
\$0 \$0 \$1,500,000 \$1,500,000 \$0 \$0 \$0 \$0 \$0	\$0 \$0 \$0 \$0 \$0 \$0 \$0 \$0 \$0 \$0 \$0 \$0 \$0	\$0 \$3,749,029 \$593,550 \$0 \$4,342,579 \$275,735 \$5,981,890 \$15,650,313 \$15,307,832	\$10,035,578 \$7,498,058 \$1,187,100 \$3,000,000 \$11,685,158 \$11,378,676 \$29,909,448 \$78,251,566 \$76,539,158
\$0 \$0 \$1,500,000 \$1,500,000 \$0 \$0 \$0 \$0 \$0 \$0 \$0 \$0 \$0 \$0 \$0 \$0	\$0 \$0 \$0 \$0 \$0 \$0 \$0 \$0 \$0 \$0 \$0 \$0 \$0 \$	\$0 \$3,749,029 \$593,550 \$0 \$4,342,579 \$275,735 \$5,981,890 \$15,650,313 \$15,307,832 \$623,647 \$37,839,417	\$10,035,578 \$7,498,058 \$1,187,100 \$3,000,000 \$11,685,158 \$1,378,676 \$29,909,448 \$78,251,566 \$76,539,158 \$3,118,236 \$189,197,084
\$0 \$0 \$1,500,000 \$1,500,000 \$1,500,000 \$0 \$0 \$0 \$0 \$0 \$0 \$0 \$0	\$0 \$0 \$0 \$0 \$0 \$0 \$0 \$0 \$0 \$0 \$0 \$0 \$0 \$	\$0 \$3,749,029 \$593,550 \$0 \$4,342,579 \$275,735 \$5,981,890 \$15,650,313 \$15,307,832 \$623,647 \$37,839,417	\$10,035,578 \$7,498,058 \$1,187,100 \$3,000,000 \$11,685,158 \$1,378,676 \$29,909,448 \$78,251,566 \$76,539,158 \$3,118,236 \$189,197,084 \$496,863
\$0 \$0 \$1,500,000 \$1,500,000 \$0 \$0 \$0 \$0 \$0 \$0 \$0 \$0 \$0 \$0 \$0 \$0	\$0 \$0 \$0 \$0 \$0 \$0 \$0 \$0 \$0 \$0 \$0 \$0 \$0 \$	\$0 \$3,749,029 \$593,550 \$0 \$4,342,579 \$275,735 \$5,981,890 \$15,650,313 \$15,307,832 \$623,647 \$37,839,417 \$0	\$10,035,578 \$7,498,058 \$1,187,100 \$3,000,000 \$11,685,158 \$11,378,676 \$29,909,448 \$78,251,566 \$76,539,158 \$3,118,236 \$189,197,084 \$496,863 \$273,226
\$0 \$0 \$1,500,000 \$1,500,000 \$0 \$0 \$0 \$0 \$0 \$0 \$0 \$0 \$0 \$0 \$0 \$0	\$0 \$0 \$0 \$0 \$0 \$0 \$0 \$0 \$0 \$0 \$0 \$0 \$0 \$	\$0 \$3,749,029 \$593,550 \$0 \$4,342,579 \$275,735 \$5,981,890 \$15,650,313 \$15,307,832 \$623,647 \$37,839,417 \$37,839,417 \$0 \$0 \$0	\$10,035,578 \$7,498,058 \$1,187,100 \$3,000,000 \$11,685,158 \$1,378,676 \$29,909,448 \$78,251,566 \$76,539,158 \$3,118,236 \$189,197,084 \$496,863

Transit Agency	FTA Activity Line Item	Project Description	Carryover (unobligated)	Federal Funds	RTACAP	MAP	S
CCRTA		114402 REHAB/RENOVATE - MAINTENANCE FACILITY		\$634,901	\$158,726	\$0	
GATRA		East Maintenance Facility Construction Year 1		\$800,000	\$200,000	\$0	
MART		Buy Replacement CDL Mini-buses (3)		\$300,000	\$75,000	\$0	
MART		Buy Replacement Size C Low-floor Cutaways (5)		\$452,000	\$113,000	\$0	
MassDOT		Bus and Bus Facilities (Statewide)		\$1,721,158	\$0	\$0	
MBTA		Bus Program - 5339		\$6,758,840	\$0	\$0	
PVTA		Buy Replacement 40-FT Buses		\$4,369,020	\$1,218,575	\$0	
SRTA		BUY REPLACEMENT 35-FT BUS (2)		\$147,109	\$500,000	\$0	
SRTA	111215	BUY REPLACEMENT VAN (3)	Subtotal	\$144,000 \$16,676,563	\$36,000 \$2,638,685	\$0 \$0	
Other Fed	leral						
MBTA	126301	PTC - RRIF/TIFIA Financing		\$100,570,000	\$0	\$0	
MWRTA	111215	BUY REPLACEMENT VAN		\$1,287,600	\$0	\$0	
PVTA	116100	Robbins Road Intersection Design - Yr 3		\$176,000	\$44,000	\$0	
SRTA	114400	REHAB/RENOVATE BUS SUPPORT FACIL/EQUIP - Small Urban 5339		\$300,000	\$75,000	\$0	
SRTA	111202	BUY REPLACEMENT 35-FT BUS (3) Statewide 5339		\$750,000	\$750,000	\$0	
VTA	111201	BUY REPLACEMENT 40-FT BUS	2020 - \$350,000	\$350,000	\$1,400,000	\$0	
			Subtotal	\$103,433,600	\$2,269,000	\$0	
Other Non	n-Federal						
	440400	REHAB/RENOVATE - FIXED ROUTE STATIONARY BUS FARE COLL		*	* ~ - ~~~~		
BAT				\$0	\$850,000	\$0	
		BUY ASSOC CAP MAINT ITEMS		\$0	\$15,000	\$0	
CATA		Replace 30' buses/trolleys (1)		\$0	\$500,000	\$0	
FRTA		BUY ASSOC CAP MAINT ITEMS		\$0	\$15,000	\$0	
FRTA		ENG/DESIGN - MAINT FACILITY		\$0	\$500,000	\$0	
FRTA		On board AVL/CAD tablets - 25	·	\$0	\$12,500	\$0	
FRTA		ACQUIRE - BUS ROUTE SIGNING		\$0	\$75,000	\$0 \$0	
FRTA				\$0	\$10,000	\$0	
FRTA		BUY REPLACEMENT <30 FT BUS		\$0 \$0	\$300,000	\$0	
GATRA		BUY REPLACEMENT VAN - 5		\$0	\$0	\$0	
GATRA		BUY REPLACEMENT <30 FT BUS - 5		\$0	\$0	\$0 \$0	
MassDOT		RTA Planning Assistance		\$0 \$0	\$1,700,000	\$0	
MassDOT		RTA: Facility and System Modernization		\$0 \$0	\$6,971,723	\$0	
MassDOT		Transit Technical Assistance		\$0	\$2,000,000	<u>\$01</u>	
MWRTA		Front Entrance Blandin (FEB) Project		\$0 \$0	\$975,000	\$0	
MWRTA MWRTA		ACQUIRE - MOBILE FARE COLL EQUIP IPURCHASE MISC ELEC/POWER EQUIP		\$0	\$130,000	\$0	
NRTA				\$0	\$92,500	\$0	
NRTA NRTA				\$0 \$0	\$10,000	\$0 \$0	
NRTA		TRAVELER INFORMATION BUY REPLACEMENT <30 FT BUS		\$0 ©	\$71,570	\$0 \$0	
NRTA		ACQUIRE - FURN/GRAPHICS		\$0 \$0	\$920,000	\$0 \$0	
				\$0 \$0	\$15,000	\$0 \$0	
NRTA				\$0	\$75,000	\$0	
				\$0	\$5,000	<u>\$0i</u>	
		REHAB/RENOVATE - MOBILE FARE COLL EQUIP		\$0 \$0	\$20,000	<u>\$0</u>	
PVTA		BUY REPLACEMENT 40-FT BUS - Electric (6) (VW Mitigation)		\$0	<u>\$0 </u>	<u>\$0</u>	
PVTA	111202	BUY REPLACEMENT 35-FT BUS - Electric (6) (VW mitigation) REHAB/RENOVATE - MAINTENANCE FACILITY - Northampton Bus Facility		\$0	\$0	\$0 	
PVTA		electric upgrades for electric buses		\$0	\$500,000	\$0	
VTA				\$0	\$80,000	\$0	
VTA		REHAB/REBUILD - CAPITOL BUS		\$0	\$50,000	\$0	
		ACQUIRE - BUS ROUTE SIGNING		\$0 \$0	\$20,000	\$0	
VTA				\$0	\$150,000	\$0	
VTA		CONSTRUCT - BUS PASSENGER SHELTERS		\$0	\$50,000	\$0	
VTA		BUY REPLACEMENT 35-FT BUS		\$0	\$450,000	\$0	
VTA				\$0	\$25,000	\$0	
VTA		ACQUIRE - MISC SUPPORT EQUIPMENT		\$0	\$100,000	\$0	
VTA	113401	REHAB/RENOVATE - BUS TERMINAL		\$0	\$100,000	\$0	
			Subtotal	L	\$19,228,958	\$0	
	i		Total	\$604,723,350	\$32,586,447	\$4,000,000	\$30

SCA	TDC	Local Funds	Total Cost
\$0	\$0	\$0	\$793,627
\$0	\$0	\$0	\$1,000,000
\$0	\$0	\$0	\$375,000
\$0	\$0	\$0	\$565,000
\$0		\$430,290	\$2,151,448
\$0		\$1,689,710	\$8,448,550
\$0		\$0	\$5,587,595
\$0			\$1,000,000
\$0		\$0	\$180,000
\$0			\$21,788,139
		, <u> </u>	<i>, , , , , , , , , , , , , , , , , , , </i>
\$0	\$0	\$0	\$100,570,000
\$0			
\$0			
\$0		\$0 \$0	
\$0 \$0		\$0 \$0	
\$0 \$0		\$0 \$0	\$1,750,000
\$0 \$0		\$0 \$0	\$105,702,600
φυ	م 21,900	م 0	\$105,702,000
A a			*
\$0	\$0	\$0	\$850,000
\$0		\$0	\$15,000
\$0		\$0	\$500,000
\$0		\$0	\$15,000
\$0		\$0	\$500,000
\$0		\$0	\$12,500
\$0	\$0	\$0	\$75,000
\$0	\$0	\$0	\$10,000
\$0	\$0	\$0	\$300,000
\$0	\$0	\$390,000	\$390,000
\$0	\$0	\$375,000	\$375,000
\$0			
\$0	\$0	\$0	\$6,971,723
\$0	\$0	\$0	\$2,000,000
\$0	\$0	\$0	\$975,000
\$0	\$0	\$0	\$130,000
\$0	\$0	\$0	\$92,500
\$0	\$0	\$0	\$10,000
\$0	\$0	\$0	\$71,570
\$0	\$0	\$0	\$920,000
\$0	\$0	\$0	\$15,000
\$0	\$0	\$0	\$75,000
\$0	\$0	\$0	\$5,000
\$0	\$0	\$0	\$20,000
\$0		\$3,000,000	\$3,000,000
\$0		\$2,700,000	\$2,700,000
\$0	\$0	\$0	\$500,000
\$0	\$0	\$0 \$0	\$80,000
\$0	\$0	\$0	\$50,000
\$0	\$0	\$0	\$20,000
\$0	\$0	\$0	\$150,000
\$0	\$0	\$0	\$50,000
\$0		\$0	\$450,000
\$0		\$0	\$25,000
\$0		\$0	\$100,000
\$0		\$0	\$100,000
\$0	\$0	\$6,465,000	\$25,693,958
\$30,717,806	\$733,414	\$191,646,246	\$872,979,211

ransit Agency	FTA Activity Line Item	Project Description	Carryover (unobligated)	Federal Funds	RTACAP	MAP	SCA	TDC	Local Funds	Total Cost
307	44,4000			\$00.000	¢00.000					¢4.00.000
BAT			2021 - \$80,000	\$80,000		+ <u>-</u> -			·	
BAT BAT		ACQUIRE - REPLACEMENT SUPPORT VEHICLE (1) ACQUIRE REPLACEMENT MAINTENANCE FACILITY ROOF	2021 - \$36,000 2021 - \$320,000	\$36,000		\$0 \$0	·[) <u> </u>	\$() \$() \$45,000) \$400,000
BAT		OPERATING ASSISTANCE - Operating/PM/ADA	2021 - \$320,000	\$320,000 \$2,600,000			· · · · · · · · · · · · · · · · · · ·			
				φ2,000,000					<u>-</u>	40,200,000
BAT		BUY REPLACEMENT 40-FT BUS (3)	2021 - \$1,440,000) \$ 0		
BAT		TERMINAL, INTERMODAL (TRANSIT) - Pavement Management	2021 - \$200,000	\$200,000						
BAT		BUY ASSOC CAP MAINT ITEMS	2021 - \$100,000	\$100,000			-L			
BAT BRTA		PURCHASE BUS SHELTERS PREVENTIVE MAINTENANCE	2021 - \$32,121	\$96,000 \$160,000) \$0) \$0		
BRTA		BUY REPLACEMENT <30 FT BUS		\$100,000			1			\$200,000
BRTA		PURCHASE - SUPPORT VEHICLES(Plow Truck)	i 	\$32,000				\$0 5 5	\$(\$40,000
CATA		PREVENTIVE MAINTENANCE	2021 - \$285,000	\$285,000) \$0				\$71,250	\$356.250
CATA		ACQUIRE - SHOP EQUIPMENT	2021 - \$55,000	\$55,000	\$13,750	\$0) \$(\$(
			2019 - \$1,200,000						\$(\$(0 \$1,500,000
CATA CATA		NON FIXED ROUTE ADA PARA SERV OPERATING ASSISTANCE	2021 - \$600,000	\$600,000 \$800,000) \$0) \$0	\$(\$() \$150,000) \$800,000		\$0 \$0	0 \$750,000 0 \$1,600,000
	300900		2021 - \$600,000	φουυ,υυι	φ <u>υ</u>	<u> </u>	<u>\$600,000</u>		φ	<u> </u>
			\$4,861,580; 2020 -	-						
CATA	117A00	PREVENTIVE MAINTENANCE	\$838,420	\$5,700,000	\$0	\$0	\$1,425,000	\$0	\$(\$7,125,000
CATA		BUY REPLACEMENT 35-FT BUS (Statewide 5339 funds)		\$589,295					\$(\$() \$1,473,238
CATA	111204	BUY REPLACEMENT <30 FT BUS	2020 - \$196,692	\$196,692		\$0	\$(\$0	\$(
CRTA		111303 BUY 30-FT BATTERY ELECTRIC BUS FOR EXPANSION	2020 - \$800,000	\$800,000				\$0		
GATRA	442400	SHORT RANGE TRANSIT PLANNING		\$80,000) <u></u> \$0	\$0	\$20,000	\$0	\$(0 \$100,000
GATRA	117000	PREVENTIVE MAINTENANCE	2021 - \$3,100,000	\$2,020,000	\$0	\$0	\$980,000	\$0	\$(\$4,900,000
GATRA			12021 - \$3,100,000	\$3,920,000 \$600,000		·				
GATRA		ACQUIRE - MISC SUPPORT EQUIPMENT		\$40,000				\$0) \$0		
GATRA		NON FIXED ROUTE ADA PARA SERV	 !	\$1,200,000) \$0	\$0			\$(\$1,500,000
GATRA	-}	East Maintenance Facility Construction Year 2	2020 - \$800,000	\$800,000	\$200,000	\$0) \$(\$0		0 \$1,000,000
GATRA		MOBILITY MANAGEMENT	2021 - \$140,000	\$140,000	\$0	\$0	\$35,000	\$0		
RTA		OPERATING ASSISTANCE 2022	2021 - \$391,460	\$3,506,025		÷				
RTA		SHORT RANGE TRANSIT PLANNING 2022	2021 - \$88,000	\$88,000) \$0		
RTA		BUY ASSOC CAP SPARE PARTS 2022		\$65,000				\$0	. <u>.</u>	
RTA		Terminal & Building Equipment and Maintenance	2021 - \$160,000	\$160,000) <u> </u>		
RTA RTA		BUY REPLACEMENT FIXED ROUTE VANS (4) BUY CAP MAINT ITEMS (IT EQUIPMENT)	2021 - \$540,000	\$540,000 \$12,000) \$0) \$0		0 \$720,000 0 \$15,000
RTA		BUY REPLACEMENT FIXED ROUTES LIFTS (5)	12021 - φ12,000	\$640,000						
RTA		REPLACE FUELING STATION AT 100 HALE ST	2021 - \$750,000	\$750,000		\$0		\$0		
RTA	-	PURCHASE NEW GARAGE AND STREET SWEEPER (1)	2021 - \$48,000	\$48,000	\$12,000		· · · · · · · · · · · · · · · · · · ·			560.000
/ART	119202	PURCHASE BUS SHELTERS		\$16,000	\$4,000	\$0	\$(\$0	\$(\$20,000
<i>I</i> ART	111215	Buy Replacement Cutaways (5)		\$276,000) \$(\$0	\$	
/ART	114220	Replace/Upgrade IT Related Support Equipment	·	\$68,000) \$17,000	\$0			\$() \$85,000
/ART	114401	Replace/Upgrade IT Related Support Equipment Rehab Leominster Admin/Storage Facility 50/50 Federal Operating Assistance		\$200,000						250,000 \$250,000
/ART	300901	50/50 Federal Operating Assistance		\$2,100,000		\$0			\$(0 \$4,200,000
/ART /ART	11/000	ADA Operating Assistance Rehab Historic Transit Bldg - Athol Depot	·····	\$300,000 \$24,000					\$0 \$0 \$0 \$0 \$0 \$0 \$0 \$0) \$375,000) \$30,000
/ART	113403	Rehab Fitchburg Intermodal Center				<u>هر</u> ۱ \$(\$	5 \$30,000 5 \$450,000
/ART			i	\$360,000 \$272,000	\$68,000	\$(φο) \$0	\$	340,000
ЛВТА	121200	Buy Replacement Size C Low-floor Cutaways (3) Revenue Vehicle Program - 5307		\$124,671,267	7 \$0	\$0	\$(\$0	\$31,167,81	7 \$155,839,084
ЛВТА		Signals/Systems Upgrade Program - 5307		\$27,136,607		\$0	\$(\$0	\$6,784,152	
ЛВТА	123400	Stations and Facilities Program - 5307		\$1,439,088	3 \$ 0			~~ ~~	\$359,772	2 \$1,798,860
/VRTA		PREVENTIVE MAINTENANCE		\$2,889,070				5 \$ 0	\$(
/VRTA		NON FIXED ROUTE ADA PARA SERV		\$1,441,305				5 \$C		
		SHORT RANGE TRANSIT PLANNING		\$80,000) \$0	·▶	
//VRTA //VRTA		OPERATING ASSISTANCE		\$644,945					. <u>.</u>	
//VRTA //VRTA		Replace Model Yr 2009 buses delivery 2022 \$4) SGR Replace 2 model year 2016 supervisory vehicles		\$1,081,890 \$78,190) \$0 \$0	·	
	<u> </u>		i !	φτο, 190	γ <u></u> 	φι 	<u>/i</u>	γ <u>ι</u> Ι	φιφι	σστ,τ40
/WRTA	117C00	NON FIXED ROUTE ADA PARA SERV	2021 - \$1,600,000	\$1,600,000	\$0	\$0	\$400,000	\$0	\$(\$2,000,000
/WRTA	-}	TERMINAL, INTERMODAL (TRANSIT) - BLANDIN		\$250,000	-}	\$0		\$0	\$(500,000
/WRTA	440000	TECHNOLOGY SUPPORT/CAPITAL OUTREACH		\$150,000	\$150,000	\$0) \$() \$0	\$() \$300,000

Transit Agency	FTA Activity Line Item	Project Description	Carryover (unobligated)	Federal Funds	RTACAP	MAP	SCA	TDC	Local Funds	Total Cost
	1	TERMINAL, INTERMODAL (TRANSIT) - Framingham Commuter Rail Station	([ļ	4
MWRTA	113403	(FCRS)		\$34,000) <mark> \$0</mark>) <mark> \$(</mark>	0 \$68,000
PVTA		Purchase 40' Replacement Buses (7)	2021 - \$275,497	\$275,497) \$0			
PVTA PVTA	111202	Replace 35' Buses (1)	2021 - \$402,222	\$402,222 \$22,000	\$100,555			\$0 \$0) \$0) \$0	
PVTA PVTA	114411	Replace Supervisory Vehicles (1) Environmental Compliance	2021 - \$22,000 2021 - \$20,000	\$22,000						
PVTA		Signage & Lighting	2021 - \$16,000	\$16,000		\$0 \$0		\$0		
PVTA		Information Technology Systems	2021 - \$1,212,687	\$1,212,687	\$1,212,687	<u>'</u> \$0) \$C	\$0) \$0	0 \$2,425,374
		Preventive Maintenance	2021 - \$4,972,258	\$4,972,258				·		······
PVTA	117A00		2021 - \$4,972,230	\$4,972,238	φ0	φι 	φ1,243,005	φ	φ.	0 \$6,215,323
PVTA		NON FIXED ROUTE ADA PARA SERV	2021 - \$1,307,113							
PVTA		LONGTERM TRANS PLAN - SYSTEM LEVEL	2021 - \$196,000	\$196,000			· · · · · · · · · · · · · · · · · · ·	\$0		
PVTA		Purchase shop equipment	2021 - \$120,000	\$120,000						
PVTA		Replace Bus Wash System at UMTS	2021 - \$880,000	\$880,000					\$0	
PVTA	114402	Northampton - Replace Bus Wash System - Yr 2 Main Street Paratransit O&M Facility - Yr 4 - Replace Generator w/ electrical	2021 - \$880,000	\$880,000	\$220,000	\$0 \$0	\$0	\$U	<u>\$0</u>	0 \$1,100,000
PVTA	114402	upgrades	2021 - \$224,000	\$224,000	\$56,000	\$0 \$0) \$C	\$0	\$0	0 \$280,000
PVTA		Purchase replacement support vehicles (1)	2021 - \$48,000	\$48,000						
PVTA	111401	REHAB/REBUILD 40-FT BUS (6)	2021 - \$1,560,000	\$1,560,000	\$390,000	\$0) \$C			0 \$1,950,000
PVTA		REHAB/REBUILD 35-FT BUS (4)	2021 - \$880,000	\$880,000		\$0		\$C) \$0	
SRTA		ADA OPERATING ASSISTANCE	2020 - \$160,000	\$160,000	\$0	\$0		\$C) \$0	0 \$200,000
SRTA	117A00	PREVENTIVE MAINTENANCE	2020 - \$800,000	\$800,000	\$0	\$0	\$200,000	\$0) \$C	0 \$1,000,000
			2020 -							
0074	000004		\$4,300,000; 2021 -	1	A 0					
SRTA		UP TO 50% FEDERAL SHARE - Operating	\$1,985,432	\$6,285,432		1 7				
SRTA SRTA		ACQUIRE - TRANSIT ENHANCEMENTS ACQUIRE - OPS/MAINT SUPPORT VEHICLES (1)	2020 - \$8,000	\$8,000 \$32,000	\$2,000 \$8,000) \$C) \$C	\$0 \$0) \$0) \$0	0 \$10,000 0 \$40,000
SRTA		BUY REPLACEMENT 35-FT BUS (2)	2021 - \$32,000 2021 - \$500,000							
SRTA		LEASE ASSOC CAP MAINT ITEMS (Tire Lease)	2021 - \$300,000	\$500,000 \$72,000	\$18,000		\$0 \$0	پر \$0		
SRTA		ACQUIRE - MISC OPS/MAINT SUPPORT EQUIPMENT	2021 - \$32,000	\$32,000	\$8,000) \$0			0 \$90,000 0 \$40,000
SRTA		ENGINEERING & DESIGN - BUS SUPPORT EQUIP/FACIL	2021 - \$30,000	\$30,000						
SRTA	111202	BUY REPLACEMENT 35-FT BUS (3) Statewide 5339		\$750,000						
SRTA		ACQUIRE - ADP HARDWARE / SOFTWARE (ITS)	2021 - \$200,000	\$200,000	\$50,000	\$0) \$C	\$0) \$C	0 \$250,000
WRTA		ACQUIRE - MISC SUPPORT EQUIPMENT		\$40,000) \$C	
WRTA		BUY REPLACEMENT 40-FT BUS	i I 	\$2,646,000				\$0) <u>[</u>	
WRTA		ACQUIRE - SUPPORT VEHICLES	 	\$28,000	\$7,000	\$(\$0		0. \$35.000
WRTA WRTA			; 	\$111,132) <u> </u>	\$0) \$138,915
				\$470,715		\$()i \$0	\$0		
WRTA WRTA				\$24,000) <u> </u>	\$0) \$30,000 \$35,000
WRTA		ACQUIRE - ADP SOFTWARE BUS SHELTERS		\$20,000 \$30,000			Ý			
WRTA		PURCHASE SIGNAGE		\$30,000					\$0 50 \$0	
WRTA		REHAB/RENOVATE - BUS TERMINAL		\$16,000						
WRTA		UP TO 50% FEDERAL SHARE		\$6,090,260						
WRTA		REHAB/RENOVATE - MAINTENANCE FACILITY		\$28,000	\$7,000	\$0	\$0	\$0) \$C	0 \$35,000
5000			Subtotal	\$224,615,271	\$11,242,746	\$0	\$29,808,541	\$0	\$41,582,375	5 \$308,584,662
5309 MBTA	132303	Green Line Extension		\$46,121,000	\$0	\$0) \$0	\$0	\$46,121,000	0 \$92,242,000
			Subtotal							
5310										
MassDOT	111200	Mobility Assistance Program		\$6,035,578					\$0	
			Subtotal	\$6,035,578	\$0	\$4,000,000	\$0	\$0) \$C	0 \$10,035,578
5311	000000			0 740 000						
		Rural Formula		\$3,749,029			·			9 \$7,498,058
NRTA VTA		Rural Operating Assistance UP TO 50% FEDERAL SHARE		\$605,955					\$605,955	
	300901		Subtotal	\$1,500,000 \$5,854,984				\$0 \$0) \$0) \$4,354,984	4 \$11,709,968
5337 MBTA	100.005									
	122405	Bridge & Tunnel Program - 5337		\$42,698,292		·}	-}		-}	
MBTA	121200	Revenue Vehicle Program - 5337	1	\$16,986,118	\$0)i \$(); \$0	\$0	\$4,246,530	ງ <u> </u>

Transit	FTA Activity		Carryover			Í				ĺ
Agency	Line Item	Project Description	(unobligated)	Federal Funds	RTACAP	MAP	SCA	TDC	Local Funds	Total Cost
MBTA		Stations and Facilities Program - 5337		\$61,669,786		\$0	\$0	\$0	\$15,417,447	\$77,087,233
WRTA	113403	TERMINAL, INTERMODAL (TRANSIT)		\$2,519,535		\$0	\$0	\$0	\$629,884	\$3,149,419
5339			Subtotal	\$152,806,368	\$0	\$0) \$0	\$0	\$38,201,593	\$191,007,961
CCRTA	119202	PURCHASE BUS SHELTERS	2018 - \$60,800	\$60,800	\$15,200	\$0	\$0	\$0	\$0	\$76,000
CCRTA	114207	ACQUIRE - ADP HARDWARE	2018 - \$19,840	\$19,840	\$4,960	\$0	\$0	\$0	\$0	\$24,800
			2018 - \$60,000;					_		
CCRTA			2020 - \$311,395	\$371,395						L
CCRTA MassDOT		114402 REHAB/RENOVATE - MAINTENANCE FACILITY Bus and Bus Facilities (Statewide)	2020 - \$400,000	\$400,000 \$1,721,158		\$0 \$0		\$0 \$0	\$0 \$430,290	
MBTA		Bus Program - 5339		\$6,874,416		ې \$(\$0 \$0	\$430,290 \$1,718,604	L
SRTA		BUY REPLACEMENT VAN (3)	2021 - \$144,000	\$144,000		\$0) \$0	\$0 \$0	\$0	
			Subtotal			\$0	\$0	\$0		
Other										
Federal	400004			* 500,000,000	<u> </u>			<u> </u>	<u> </u>	* 500,000,000
MBTA PVTA	126301	PTC - RRIF/TIFIA Financing ENGINEERING & DESIGN Cottage St at Robbins Road		\$526,000,000 \$24,000		\$0 \$0			\$0 \$0	
SRTA	114400	REHAB/RENOVATE BUS SUPPORT FACIL/EQUIP - Small Urban 5339	2019 - \$339,566	\$339,566		\$0				\$424,458
			Subtotal						\$0 \$0	\$526,454,458
Other				·			- -	·		
Non-										
Federal BAT	440000			¢0	<u> </u>	¢	¢0	<u> </u>	¢0	¢4,000,000
BRTA		ACQUIRE - STATIONARY BUS FARE COLL EQUIP ACQUIRE - MOBILE FARE COLL EQUIP		\$0 \$0	\$1,000,000 \$500,000	\$0 \$0				\$1,000,000 \$500,000
CCRTA		BUY ASSOC CAP MAINT ITEMS	i 	\$0 \$0	\$15,000	\$0 \$0		\$0 \$0	\$0 \$0	\$15,000
FRTA		BUY ASSOC CAP MAINT ITEMS		\$0 \$0	\$15,000	\$C			\$0	\$15,000 \$15,000 \$15,000
FRTA	114406	REHAB/RENOVATE - SHOP EQUIPMENT		\$0	\$10,000	\$0			\$0	\$10.000
FRTA		BUY REPLACEMENT 30-FT BUS		\$0						
FRTA		ACQUIRE - MISC SUPPORT EQUIPMENT		\$0						
FRTA GATRA		BUY REPLACEMENT 35-FT BUS BUY REPLACEMENT <30 FT BUS - 5		\$0 \$0	\$500,000	\$0 \$0) \$0	\$0 \$0	\$0 \$375,000	\$500,000
GATRA		BUY REPLACEMENT < 30 FT BUS - 5		30 \$0	30 ۵۵	م ر ۲	30 \$0	3 0 ¢0	\$375,000	<u>}</u>
MassDOT		Transit Technical Assistance		\$0 \$0	\$2,000,000	\$0): \$0	\$0 \$0		\$2,000,000
MassDOT		RTA: Facility and System Modernization		\$0			\$0	\$0	\$0	
MassDOT		RTA Planning Assistance		\$0		\$0	\$0	\$0	\$0	
NRTA		BUY REPLACEMENT <30 FT BUS		\$0	\$470,000					
NRTA NRTA				\$0 \$0	\$72,000	\$0 \$0				\$72,000
NRTA		CONSTRUCT SIGNAGE PREVENTIVE MAINTENANCE		\$0 \$0	\$3,000 \$75,000	ጋር የ) \$0	ارت ۵۷	\$0 \$0	\$72,000 \$3,000 \$75,000
NRTA			2021 - \$15,000	\$0		\$0	γ <u></u>) \$0	\$0 \$0	\$0 \$0	\$30.000
NRTA		REHAB/RENOVATE - MOBILE FARE COLL EQUIP		\$0	\$20,000	\$0	\$0	\$0	\$0	\$20,000
PVTA	119402	Purchase Shelters and shelter accessories		\$0	\$100,835	\$0	\$0	\$0	\$0	
PVTA		Purchase Replacement Vans (15)		\$0	é se se se sis sé se se é se se s				\$0	
PVTA		BUY REPLACEMENT 40-FT BUS - Electric (6) (VW Mitigation)		\$0	\$0	\$0			· · · · /	
PVTA VTA		BUY REPLACEMENT 35-FT BUS - Electric (8) (VW mitigation) ACQUIRE - MISC SUPPORT EQUIPMENT		\$0 \$0	\$0 \$490,000	\$0 \$0		\$0 \$0	\$4,375,152 \$0	000 00L\$
VTA		CONSTRUCT - BUS PASSENGER SHELTERS		\$0 \$0		<u>هر</u> \$(\$0	φ490,000 <u>\$50 000</u>
VTA		ACQUIRE - BUS ROUTE SIGNING		\$0	\$20,000	\$0 \$0			\$0	\$20.000
VTA	111400	REHAB/REBUILD - CAPITOL BUS		\$0					\$0	\$50,000
VTA		REHAB/RENOVATE - ADMIN/MAINT FACILITY		\$0		\$0) \$0	\$0		L
VTA	113210	ACQUIRE - BUS PASSENGER SHELTERS	·	\$0		\$0	\$0	\$0	\$0	\$50,000
VTA		BUY REPLACEMENT 30-FT BUS		\$0 \$0		<u>\$</u>	<u>\$0</u>	<u>\$0</u>	\$0 \$0	\$500,000
VTA VTA		BUY REPLACEMENT VAN (2) BUY REPLACEMENT 35-FT BUS (1)		\$0 \$0		\$0 \$0)) \$0	\$0 \$0		\$160,000 \$450,000
V IA	111202		Subtotal		\$30,547,278		\$0 \$0			
			Total							\$1,191,059,474

Transit Agency	FTA Activity Line Item	Project Description	Carryover (unobligated)	Federal Funds	RTACAP	MAP	SCA	TDC	Local Funds	Total Cost
Agency 5307			(unobligated)							
BAT	114220	ACQUIRE - MISC SUPPORT EQUIPMENT	2022 - \$80,000	\$80,000	\$20,000	\$0) \$(0 \$0	\$C	\$100,000
BAT	114211	ACQUIRE - (1) SUPPORT VEHICLES	2022 - \$60,000	\$60,000	\$15,000	\$0	\$	0 \$0		
ЗАТ		BUY REPLACEMENT 35-FT BUS (6)	2022 - \$468,975	\$2,920,000		\$0		0 \$0	\$0	\$3,650,000
ЗАТ		OPERATING ASSISTANCE - Operating/PM/ADA		\$2,700,000				0 \$0	\$C	\$5,400,000
BAT		BUY ASSOC CAP MAINT ITEMS	2022 - \$100,000	\$100,000				0 \$0	\$0	\$125,000
BAT BAT				\$40,000 \$40,000	\$10,000 \$10,000) \$(\$C \$C	\$50,000
BRTA		TERMINAL, INTERMODAL (TRANSIT) PREVENTIVE MAINTENANCE		\$40,000	\$40,000) \$(\$0	\$50,000 \$200,000
BRTA		SUPPORT VEHICLES plow truck		\$52,000					\$0 \$0	\$65,000
BRTA		BUY REPLACEMENT <30 FT BUS 3 Fixed Route Mini Buses	ii	\$327,871		L				\$409,839
CATA		PREVENTIVE MAINTENANCE	2022 - \$285,000	\$285,000					· · · · · · · · · · · · · · · · · · ·	
			2019 - \$175,000; 2020 - \$175,000; 2021 - \$175,000;							
САТА	111203	Replace Two 30-FT BUS	2022 - \$175,000	\$700,000	\$175,000	\$0	\$	o s \$0	\$C	\$875,000
CCRTA		ACQUIRE - ADP HARDWARE	2022 - \$24,960	\$24,960					\$C	\$31,200
CCRTA		SHORT RANGE TRANSIT PLANNING	2021 - \$80,000	\$80,000					·•	
CCRTA	114401	REHAB/RENOVATE - ADMINISTRATIVE FACILITY	2021 - \$400,000	\$400,000	\$100,000	\$0) \$(\$0	\$500,000
CCRTA		ACQUIRE - MISC SUPPORT EQUIPMENT	2020 - \$400,000	\$400,000) \$(0 \$0	\$0 \$0	\$500,000
CCRTA		BUY REPLACEMENT 30-FT BUS - \$621,281 Statewide 5339 funds		\$497,024) \$(0 \$248,513	\$C	
CCRTA	111204	BUY REPLACEMENT <30 FT BUS	2020 - \$196,692	\$196,692	\$49,173	\$0)\$(0\$0	\$C	\$245,865
CCRTA	117L00	MOBILITY MANAGEMENT	2020 - \$1,200,000	\$1,200,000	\$0	\$0	\$300,000	o \$0	\$C	\$1,500,000
CCRTA	117C00	NON FIXED ROUTE ADA PARA SERV	2022 - \$600,000	\$600,000	\$0	\$0 \$0	\$150,000	0 \$0 0 \$0	\$C	\$750,000
CCRTA	300901	UP TO 50% FEDERAL SHARE	2022 - \$800,000 2020 - \$1,873,231; 2021 -	\$800,000	\$0	\$0 \$0	\$800,000	0\$0	\$C	\$1,600,000
CCRTA	117A00	PREVENTIVE MAINTENANCE	\$4,126,769	\$6,000,000	\$0	\$0	\$1,500,000	0 \$0	\$C	\$7,500,000
GATRA		SHORT RANGE TRANSIT PLANNING		\$80,000					·	
GATRA	117000	PREVENTIVE MAINTENANCE	2022 - \$1,280,000	\$4,080,000	\$0	\$0	\$1,020,00	م م	\$C	\$5,100,000
GATRA			2022 - \$1,200,000						\$0 \$0	
GATRA		NON FIXED ROUTE ADA PARA SERV		\$1 200 000	\$0 \$0 \$0	Ψ~		0 \$0	<u>*~</u>	
GATRA		MOBILITY MANAGEMENT	2022 - \$140,000	\$140,000			\$35,000		\$C	\$175,000
GATRA	114220	ACQUIRE - MISC SUPPORT EQUIPMENT	2022 - \$40,000	\$40,000	\$10,000				\$C	\$50,000
RTA		Terminal& Building Equipment and Maintenance		\$100,000) \$(0 \$0	\$0	\$200,000
RTA		BUY CAP MAINT ITEMS (ITS EQUIPMENT)	2022 - \$12,000	\$12,000	\$3,000					\$15,000 \$1,102,500
RTA		BUY REPLACEMENT FIXED ROUTE 35FT BUS (2)	2022 - \$396,923	\$882,000			· · ·	0 \$0	\$C	
RTA		OPERATING ASSISTANCE 2023		\$3,611,206				5 \$0 0 \$0	\$3,236,319	\$11,030,840
LRTA		SHORT RANGE TRANSIT PLANNING 2023	2022 - \$80,000	\$88,000	T -					
LRTA MART		BUY ASSOC CAP MAINT ITEMS (SPARE PARTS) Buy Replacement Cutaways (5)	2022 - \$00,000	\$80,000 \$280,000				0 \$0 0 \$0		\$100,000 \$350,000
MART		Rehab 150 Main St Administrative Facility		\$40,000);\$(\$0 \$0	\$50,000
MART		50/50 Federal Operating Assistance		\$2.100.000	\$0	\$0	\$2.100.00			
MART		ADA Operating Assistance		\$300,000	\$0	·	\$75,000			\$375,000
MART	113404	Rehab Fitchburg & Leominster Parking Garages		\$200,000	\$50,000	\$0) \$(0 \$0		
MART		Replace/Upgrade IT Related Support Equipment		\$100,000		\$0) \$(0 \$0		
MART	114403	Rehab Fitchburg Admin/Maintenance Facility - Carey St.		\$520,000) \$(0 \$0	.L	
MART	113404	Rehab Fitchburg Parking Garage	2022 - \$127,291,790; 2022 -	\$40,000	\$10,000	\$C	\$	0\$0	<u>\$</u> C	\$50,000
MBTA	121200	Revenue Vehicle Program - 5307	\$31,822,948	\$127,291,790	\$0	\$0	\$	0 \$0	\$31,822,948	\$159,114,738
МВТА	126301	Signals/Systems Upgrade Program - 5307		\$27,136,607	\$0	\$0	\$(~~~~~~~~~~~~~~~~~~~~~~~~~~~~~~~~~		\$33,920,759
MBTA		Stations and Facilities Program - 5307		\$1,439,088				· · · · · · · · · · · · · · · · · · ·		
MVRTA		PREVENTIVE MAINTENANCE		\$2,984,410						
MVRTA		OPERATING ASSISTANCE		\$739,365						
		NON FIXED ROUTE ADA PARA SERV	·····	\$1,488,870		L) \$372,220		·	
MVRTA MVRTA		Replace 4 Model Yr 2011 buses delivery 2023 Replace 6 model yr 2017 vans delivery 2023		\$1,004,800 \$234,810			<u>5</u>	0 \$0 0 \$0	\$0 \$0	
MVRTA		SHORT RANGE TRANSIT PLANNING		\$80,000		من مە	γ Φ	ው በ ቁሳ	\$20,000	
MVRTA		SGR replace 1 Model Year 2017 Supervisory Vehicle		\$40,265		پ ې ۱۵	γ <u>φ</u>	پن ۱۵. (۱۵	\$20,000 \$0	
		BUY REPLACEMENT 35-FT BUS		\$540,945			Ψ.	\$0 0	\$0 \$0	\$1,081,890

Transit	FTA Activity	Project Description	Carryover	Federal Funds	RTACAP	MAP	SCA	TDC	Local Funds	Total Cost
gency	Line Item		(unobligated)							
IWRTA		NON FIXED ROUTE ADA PARA SERV	2022 - \$1,600,000	\$1,600,000	\$0) \$C	\$400,000	\$0	\$0	\$2,000,00
IWRTA		ACQUISITION OF BUS SUPPORT EQUIP/FACILITIES	2022 - \$225,000	\$225,000	\$225,000) \$C		\$0	\$0	\$450,00 \$300,00
IWRTA		TECHNOLOGY SUPPORT/CAPITAL OUTREACH	i 	\$150,000	\$150,000); \$C	<u>) </u> \$0	<u>\$0</u>	\$0	\$300,00
IWRTA	113403	TERMINAL, INTERMODAL (TRANSIT) - BLANDIN	+	\$250,000	\$250,000	\$0	\$0	\$0	\$0	\$500,0
		TERMINAL, INTERMODAL (TRANSIT) - Framingham Commuter Rail Station		¢04.000	¢04.000				* 0	* ~~ ~
				\$34,000					\$0 \$0	\$68,0
/WRTA	111204	BUY REPLACEMENT <30 FT BUS	2022 -	\$591,000	\$591,000	\$C	<u>) \$0</u>	\$0 •	\$0	\$1,182,0
			\$1,634,788; 2022 -							
PVTA	111201	Purchase 40' Replacement Buses (6)	\$888,729	\$1,634,788	\$655,049	9. \$C) \$C	\$0	\$0	\$3,178,5
VIA	111201		φ000,729	\$1,034,700	φ035,043	φ0	φ.	φυ	φυ	φ3,170,3
PVTA	111202	Purchase 35' Replacement Buses (3)	2022 - \$1,242,865	\$1,242,865	\$310,716	si \$0). \$0	\$0	\$0	\$1,553,5
PVTA		REHAB/RENOVATE - Environmental Compliance	2022 - \$4,000	\$4,000				·/	\$0	\$5,0
VTA		Purchase Bus Shelters, benches, trash receptacles, etc.	2022 - \$82,795	\$82,795					\$0	\$103,4
VTA		Purchase and replace bicycle equipment for shelters and buses	2022 - \$5,600	\$5,600				<u>.</u>	\$0 \$0	\$7,0
VTA		Purchase & Replace signage and lighting	2022 - \$16,000	\$16,000					\$0 \$0	\$20.0
PVTA		Information Technology Systems	2022 - \$232,336	\$232,336				·}	\$0	\$2,636,4
VTA	114402	NTF rehabs: bathrooms, bays, ceilings, MEP upgrades, IT Room, etc.	2022 - \$784,000	\$784,000					\$0	\$980,0
VTA		Transporation planning	2022 - \$196,000	\$196,000			\$49,000		\$0	\$245,0
				L 	•				L	
PVTA	117C00	ADA service subsidy	2022 - \$1,307,113	\$1,307,113	\$C) \$C	\$326,778	\$0	\$0	\$1,633,8
PVTA	117A00	Preventive Maintenance	2022 - \$4,972,258		\$0	\$0	\$1,243,065	\$0	\$0	\$6,215,3
PVTA		REHAB/REBUILD 40-FT BUS (4)		\$900,000	\$600,000) \$C	\$0	\$0	\$0	\$1,500,0
VTA		REHAB/RENOVATE - SHOP EQUIPMENT	2022 - \$120,000	\$120,000	\$30,000) \$0	\$0	\$0	\$150,0
RTA		SHORT RANGE TRANSIT PLANNING	2022 - \$72,000	\$72,000) \$C) .	\$0	\$18,000	\$90,0
RTA		ADA OPERATING ASSISTANCE	2021 - \$160,000	\$160,000	\$0) <u> </u>	\$40,000	\$0	\$0	\$200,0
RTA		ACQUIRE - ADP HARDWARE / SOFTWARE (ITS)	2022 - \$120,000	\$120,000	\$30,000)¦ \$0	\$0		\$0	\$150,0
RTA	117A00	PREVENTIVE MAINTENANCE	2021 - \$800,000	\$800,000	\$0) \$C	\$200,000	\$0	\$0	\$1,000,0
			2021 -							
			\$4,300,000; 2022 -							
SRTA		UP TO 50% FEDERAL SHARE - Operating	\$1,985,432	\$6,285,432						\$12,570,8
SRTA		ACQUIRE - OPS/MAINT SUPPORT VEHICLES (1)	2022 - \$32,000	\$32,000						\$40,0
SRTA		BUY REPLACEMENT 35-FT BUS (2)	2022 - \$500,000	\$500,000				\$0	\$0	\$1,000,0
SRTA		LEASE ASSOC CAP MAINT ITEMS (Tire Lease)	2022 - \$72,000	\$72,000					\$0	\$90,0
SRTA		ACQUIRE - TRANSIT ENHANCEMENTS	2022 - \$8,000	\$8,000) \$0	\$0	\$0	\$10,0
SRTA SRTA		ENGINEERING & DESIGN - BUS SUPPORT EQUIP/FACILITIES	2022 - \$30,000	\$30,000				+	<u> </u>	\$37,5 \$40,0
		ACQUIRE - MISC OPS/MAINT SUPPORT EQUIPMENT	2022 - \$32,000	\$32,000	·				<u>\$0</u>	\$40,0 \$2,876,9
VRTA VRTA		BUY REPLACEMENT 40-FT BUS (5)	+	\$2,876,951	\$0 \$22,000)¦ \$0	\$575,390	\$0 *0	
VRTA			+	\$88,000				δ <u>υ</u> δ	\$0 \$0	\$110,0
		ACQUIRE - MISC SUPPORT EQUIPMENT	 	\$40,000	\$10,000			\$0 \$0	\$0 \$0	\$50,0
VRTA VRTA		MISCELLANEOUS EQUIPMENT BUY ASSOC CAP MAINT ITEMS		\$77,792				\$0 \$0	i <u>\$0</u> j	\$97,2 \$720.0
VRTA		ACQUIRE - ADP HARDWARE		\$576,731					\$0 \$0	\$720,9 \$57,5
VRTA		ACQUIRE - ADP HARDWARE	i 	\$46,000 \$87,600				· • • • • • • • • • • • • • • • • • • •	\$0 \$0	, ۵۵7,۵ \$109,5
VRTA		PURCHASE BUS SHELTERS		\$87,600				· · · · · · · · · · · · · · · · · · ·	\$0 \$0	\$109,5 \$37,5
VRTA		PURCHASE BUS SHELLERS	+	\$30,000				·•	\$0 \$0	, ۵۵7, ۵ \$20,0
VRTA		REHAB/RENOVATE - BUS TERMINAL	+	\$16,000					\$0 \$0	\$20,0 \$20,0
VRTA		UP TO 50% FEDERAL SHARE	÷	\$6,212,065				L	\$0 \$0	<u>\$20,0</u> \$12,424,1
VRTA		REHAB/RENOVATE - MAINTENANCE FACILITY	+	\$28,000				\$0 \$0	\$0 \$0	<u>φ12,424,</u> \$35,(
	111402		Subtotal					Ψ~		\$312,190,6
310				,,002,020	, , , , , , , , , , , , , , , , , , ,	φ.	,,,,,,,,,,,,,,,,,,,,,,,,,,,,,,,,,,,,,,,	,,,,,,,,,,,,,,,,,,,,,,,,,,,,,,,,,,,,,,	·	,,,,,,,,,,,,,,,,,,,,,,,,,,,,,,,,,,,,,,,
lassDOT	111200	Mobility Assistance Program		\$6,035,578) \$C	\$0	\$0	\$10,035,5
		žž.	Subtotal					\$0		\$10,035,5
311										
lassDOT	300900	Rural Formula		\$3,749,029	\$0) \$C		\$0	\$3,749,029	\$7,498,0
IRTA		Rural Operating Assistance		\$618,620						\$1,237,2
/TA		UP TO 50% FÉDERAL SHARE	- -	\$1,750,000	\$C) <u> </u> \$C	\$0) ¦ \$0	l \$01	\$1,750,0
			Subtotal) \$C		·•	\$4,367,649	\$10,485,2
337										
GATRA	123402	REHAB/RENOV - RAIL STATION	2020 - \$1,013,370	\$1,013,370	\$C) \$C	\$0	\$0	\$253,343	\$1,266,7
		Bridge & Tunnel Program - 5337	-r	\$42,698,292	\$C) \$C	\$0	\$0	\$10,674,573	\$53,372,8

		i	í	·					í
Transit Agency	FTA Activity Line Item	Carryover (unobligated)	Federal Funds	RTACAP	МАР	SCA	TDC	Local Funds	Total Cost
MBTA	121200 Revenue Vehicle Program - 5337		\$16,986,118		\$0)	\$0 \$(\$4,246,530	\$21,232,648
MBTA	126301 Signals/Systems Upgrade Program - 5337		\$28,932,637		\$0)	\$0\$(
MBTA	123400 Stations and Facilities Program - 5337		\$64,239,691		\$0)	\$0\$) \$16,059,923	
WRTA	113403 TERMINAL, INTERMODAL (TRANSIT)		\$2,544,730) \$0	\$0		\$0\$(
		Subtota	\$156,414,838	3 \$0	\$0)	\$0\$() \$39,103,710	\$195,518,548
5339									
CCRTA	119302 CONSTRUCTION - BUS SHELTERS	2018 - \$30,400	\$30,400				\$0 \$		
MassDOT	111200 Bus and Bus Facilities (Statewide)		\$1,721,158		+		\$0 \$0		
MBTA	111400 Bus Program - 5339		\$6,991,968				\$0 \$(
SRTA	111215 BUY REPLACEMENT VAN (3)	2022 - \$144,000	\$144,000				\$0 \$(
WRTA	111201 BUY REPLACEMENT 40-FT BUS (1)		\$595,921		\$0		\$0 \$119,18		
		Subtota	\$9,483,447	7 \$43,600	\$0)	\$0\$119,18 [,]	4 \$2,178,282	\$11,705,329
Other Federal									
MBTA	126301 PTC - RRIF/TIFIA Financing		\$115,680,000	\$0	\$0		\$0 \$0	D \$0	\$115,680,000
PVTA	114400 REHAB/RENOVATE BUS SUPPORT FACIL/EQUIP - Holyoke ITC	2022 - \$280,000	\$2,500,000		·	\$70,0	00 \$0	D \$0	
SRTA	111202 BUY REPLACEMENT 35-FT BUS (3) Statewide 5339		\$750,000	\$750,000			\$0 \$(\$0	
		Subtota	\$118,930,000			\$70,0) \$0	\$120,030,000
Other Non- Federal									
CATA	111240 BUY ASSOC CAP MAINT ITEMS		\$0	\$30,000			\$0 \$	D <mark>\$0</mark>	\$30,000
FRTA	114220 ACQUIRE - MISC SUPPORT EQUIPMENT		\$0	\$25,000	\$0)[\$0 \$0) \$0	\$30,000 \$25,000 \$15,000
FRTA	111240 BUY ASSOC CAP MAINT ITEMS		\$0 \$0	\$15,000	\$0)	\$0 \$0) \$0	\$15,000
FRTA	114406 REHAB/RENOVATE - SHOP EQUIPMENT		\$0	\$10,000	\$0)	\$0\$) \$0	\$10.000
FRTA	111202 BUY REPLACEMENT 35-FT BUS (3)		\$0	\$1,500,000	\$0		\$0 \$) \$0	
FRTA	114210 ACQUIRE - MOBILE FARE COLL EQUIP		\$0	\$500,000	\$0)	\$0 \$	50 \$0	\$500,000
GATRA	111204 BUY REPLACEMENT <30 FT BUS (5)		\$0 \$0	\$0	\$0)	\$0 \$	\$375,000	\$375,000
GATRA	111215 BUY REPLACEMENT VAN (5)		\$0	\$0	\$0		\$0 \$(5325,000	\$325,000
MassDOT	900000 Transit Technical Assistance		\$0	\$2,000,000)[\$0 \$); \$0	i \$2.000.000
MassDOT	400000 RTA Planning Assistance		\$0)	\$0 \$0		\$2,000,000
MassDOT	112220 RTA: Facility and System Modernization		\$0		(an an a)	\$0 \$0		
MWRTA	114210 ACQUIRE - MOBILE FARE COLL EQUIP		\$0				· ·) \$ 0	
NRTA	111204 BUY REPLACEMENT <30 FT BUS		\$0)	\$0\$) \$ 0	
NRTA	995000 TRAVELER INFORMATION		\$0				\$0 \$(\$75,000
NRTA	1000002 PREVENTIVE MAINTENANCE		<u>\$</u> 0				\$0 <u>i</u> \$0	- -	+ <u>-</u> <u>-</u>
NRTA	114306 CONSTRUCT - SHOP EQUIPMENT	 	\$0				\$0 <u> </u> \$0		
NRTA	114410 REHAB/RENOVATE - MOBILE FARE COLL EQUIP		\$0				\$0 \$		
NRTA	114409 REHAB/RENOVATE - MOBILE SURVEILL/SECURITY EQUIP		\$0	\$0	\$0) \$5,00	00 <u></u> \$) \$0	\$5,000
PVTA	BUY REPLACEMENT 40-FT BUS - Electric (5) (RTACAP should be VW 111201 Mitigation)		\$0	\$2,929,415	\$0)	\$0\$(\$0	\$2,929,415
	BUY REPLACEMENT 35-FT BUS - Electric (5) (RTACAP should be VW						*		#0.010 ==
PVTA	111202 Mitigation)		\$0				\$0 \$0		
VTA	114200 ACQUISITION OF BUS SUPPORT EQUIP/FACILITIES		\$0				\$0 \$(\$75,000
	113209 ACQUIRE - BUS ROUTE SIGNING		\$0				\$0 \$(\$20,000
VTA			\$0) \$50,000			\$0\$(\$0	
VTA	113310 CONSTRUCT - BUS PASSENGER SHELTERS		\$0	50,000			\$0 \$	<u>\$0</u>	
VTA	111202 BUY REPLACEMENT 35-FT BUS (3)		\$0				\$0 \$	0 \$0	
VTA VTA		i 	\$0 \$0				\$0 \$(\$0 \$() \$0) \$0	\$490,000 \$150,000
VTA VTA	114211 ACQUIRE - SUPPORT VEHICLES		\$0 \$0				\$0 <u> </u> \$0 \$0!\$	- -	
VTA VTA	111215 BUY REPLACEMENT VAN - 2		\$0 \$0			/			\$180,000
			\$0 \$0) \$250,000) \$800,000	\$0	<u>/</u>	\$0 \$(·	\$250,000
VTA			\$0	5800,000			\$0 <u>\$</u>) \$ 0	\$100,000 \$250,000 \$800,000 \$1,000,000
VTA	114210 ACQUIRE - MOBILE FARE COLL EQUIP		\$0	1,000,000				50 \$0	\$1,000,000
		Subtota							\$37,152,631
		Tota	\$524,673,541	1 \$47,498,026	\$4,000,000) \$30,472,34	40 \$943,08	7 \$88,684,082	\$697,117,999

Transit	FTA Activity	Project Description	Carryover	Federal Funds	RTACAP	MAP	SCA	TDC	Local Funds	Total Cost
<u> </u>	Line Item		(unobligated)							
5307 BRTA	111204	BUY REPLACEMENT <30 FT BUS (3) FIXED ROUTE		\$298,066	\$74,516	\$0	\$0	\$0	\$0	372,582
BRTA	1000002	PREVENTIVE MAINTENANCE		\$160,000	\$40,000	\$0	\$0	\$0	\$0	200,000
BRTA	11/220	ACQUIRE - MISC SUPPORT EQUIPMENT- Purchase (2) Electric Chargers		\$80,000	\$20,000	\$0	\$0	\$0	\$0	\$100.000
CATA		PREVENTIVE MAINTENANCE	2023 - \$285,000	\$285,000		·•			\$71,250	
CATA	114403	REPAVE LOT	2023 - \$80,000	\$80,000				. <u>.</u>	·•	
CCRTA	113400	REHAB/RENOVATE BUS STATIONS	2020 - \$133,656; 2021 - \$1,466,344	\$1,600,000	\$0	\$0	\$400,000	\$0	\$0	\$2,000,000
	110100				Ψ.	φ.	\$100,000	Ψ.	¢¢	φ2,000,000
			2020 - \$778,090;							
CCRTA	117400	PREVENTIVE MAINTENANCE	2021 - \$302,097; 2022 - \$4,919,813	\$6,000,000	\$0	\$0	\$1,500,000	\$0	\$0	\$7,500,000
CCRTA		UP TO 50% FEDERAL SHARE	2022 - \$800,000	\$800,000				i		
CCRTA	117L00		2020 - \$1,200,000	\$1,200,000	\$0	\$C	\$300,000	\$0	\$0	0 \$1,500,000
CCRTA	117C00	NON FIXED ROUTE ADA PARA SERV	2022 - \$95,542; 2023 - \$504,458	\$600,000	\$0	\$0	\$150,000	\$0	\$0	\$750,000
GATRA		ACQUIRE - MISC SUPPORT EQUIPMENT		\$60,000	\$15,000	\$0	\$0	·	\$0	°75 000
GATRA		SHORT RANGE TRANSIT PLANNING		\$80,000			\$0	\$0	\$(\$73,000 \$100,000 \$1,300,000 \$1,300,000 \$1,600,000 \$1,300,000 \$1,300,000 \$1,300,000 \$3,500,000
GATRA GATRA		BUY REPLACEMENT 35-FT BUS (2) NON FIXED ROUTE ADA PARA SERV	2023 - \$240,000	\$1,040,000			\$0	§0	,	0 \$1,300,000 \$1,600,000
GATRA		OPERATING ASSISTANCE		\$1,280,000 \$650,000			\$320,000 \$650,000			51,600,000 \$1,300,000
GATRA		PREVENTIVE MAINTENANCE	-+	\$2,800,000	\$0	\$0 \$0	\$700.000	\$0	\$0	3,500,000
LRTA		OPERATING ASSISTANCE 2024	2023 - \$22,375	\$3,719,542 \$80,000	\$0		\$4,308,815			7 \$11,345,584
LRTA		TERMINAL & BUILDING EQUIPMENT AND MAINTENANCE BUY ASSOC CAP MAINT ITEMS (SPARE PARTS)	2023 - \$80,000	\$80,000	\$20,000	\$0				0 \$100,000
<u>LRTA</u> LRTA		SHORT RANGE TRANSIT PLANNING 2024	2023 - \$60,000	\$80,000 \$88,000	\$20,000 \$0		·}		·•	5 \$100,000 5 \$110,000
LRTA		BUY REPLACEMENT 35-FT BUS (1)		\$463,050	\$115,763		· · · · · · · · · · · · · · · · · · ·	· · · · · · · · · · · · · · · · · · ·	\$0 \$0	
LRTA		BUY ASSOC CAP MAINT ITEMS (ITS EQUIPMENT)	2023 - \$8,000	\$8,000			\$0	\$0	\$(
MVRTA MVRTA		SGR Replace model yr 2011 buses delivery 2024 4 of 8 Preventative Maintenance		\$1,049,850 \$2,894,615		·~~~~~~~~~~~~~~~~~	\$0 \$723,650	\$0 \$0	\$0 \$0	
MVRTA		Operating Assistance		\$714,840					*	
MVRTA	117C00	Non fixed route ADA paratransit service		\$1,444,205		\$0	\$361,050		·p	
MVRTA		SHORT RANGE TRANSIT PLANNING		\$80,000				· · · · · · · · · · · · · · · · · · ·		
SRTA SRTA		SHORT RANGE TRANSIT PLANNING ADA OPERATING ASSISTANCE	2023 - \$72,000 2022 - \$160,000	\$72,000 \$160,000		. <u> </u>		······	,	
SRTA		ACQUIRE - ADP HARDWARE / SOFTWARE (ITS)	2023 - \$120,000	\$120,000				\$0 \$0	·	
SRTA	117A00	PREVENTIVE MAINTENANCE	2022 - \$800,000	\$800,000	\$0	\$0	\$200,000	\$0	\$(0 \$1,000,000
			2022 - \$4,300,000; 2023 ·							
SRTA	300901	UP TO 50% FEDERAL SHARE - Operating	\$1,985,432	\$6.285.432	\$0	\$0	\$6,285,432	\$0	\$0	\$12,570,864
SRTA		ACQUIRE - OPS/MAINT SUPPORT VEHICLES (1)	2023 - \$32,000	\$32,000				\$0	\$0	
SRTA		BUY REPLACEMENT 35-FT BUS (2)	2023 - \$500,000	\$500,000						
SRTA SRTA		ACQUIRE - TRANSIT ENHANCEMENTS ILEASE ASSOC CAP MAINT ITEMS (Tire Lease)	2023 - \$8,000 2023 - \$72,000	\$8,000 \$72,000					\$0 \$0	0 \$10,000 0 \$90,000
WRTA		UP TO 50% FEDERAL SHARE	12023 - \$72,000	\$6,336,307	\$0	\$0	\$6,336,307			1 \$12 672 614
WRTA	111201	BUY REPLACEMENT 40-FT BUS (4)		\$2,436,885	\$0	\$0	\$0		\$(2,436,885
WRTA WRTA		ACQUIRE - SUPPORT VEHICLES	-+	\$56,000						0 \$70,000
WRTA WRTA		ACQUIRE - MISC SUPPORT EQUIPMENT BUY REPLACEMENT VAN		\$40,000 \$51,051	\$10,000 \$12,763	· · · · · · · · · · · · · · · · · · ·	\$0 \$0	\$0 \$0		0 \$50,000 \$63,814
WRTA		BUY ASSOC CAP MAINT ITEMS		\$491,248			\$0	\$0		J ! \$614.06 0
WRTA		ACQUIRE - ADP HARDWARE		\$32,000	\$8,000	\$0	\$0	\$0	\$0	\$40.000
WRTA WRTA		ACQUIRE - ADP SOFTWARE		\$20,000		\$0			·	0 \$25,000 0 \$37,500 0 \$20,000
WRTA WRTA	119402 119208	BUS SHELTERS PURCHASE SIGNAGE		\$30,000 \$16,000		\$0 \$0	\$0 \$0 \$0		\$0 \$0	537,500 520,000
WRTA		REHAB/RENOVATE - BUS TERMINAL		\$16,000					·•	5 (000 5 (000 5 (000 5 (000) 5
			2023 - \$518,371;		 		······································	······································		- -
PVTA		Replacement 40' Bus (5)	2023 - \$682,067	\$682,067				. <u>.</u>		
PVTA PVTA		PURCHASE BUS SHELTERS Signage and Lighting	2023 - \$106,567 2023 - \$16,000	\$106,567 \$16,000		\$0 \$0	\$0 \$0	<u>-</u>		0 \$133,208 0 \$20,000
PVTA	119206	Bike access Equipment	2023 - \$16,000	\$10,000	}					5 <u>\$20,000</u> 5 \$7,000

Transit	FTA Activity	Project Description	Carryover	Federal Funds	RTACAP	MAP	SCA	TDC	Local Funds	Total Cost
Agency	Line Item		(unobligated)							
PVTA	114220	Information Technology Systems	2023 - \$1,194,369	\$1,194,369	\$1,194,369	\$0	\$C	\$0	\$0	\$2,388,738
PVTA	114403	Rehab Northampton Maint Facility, Year 4	2023 - \$1,040,000	\$1,040,000				\$0	\$0	\$1,300,000
PVTA	114402	UMTS - Upgrade office restrooms	2023 - \$80,000	\$80,000						
PVTA		HITC-Bus Bay Canopy/Pavement Upgrades	2023 - \$480,000	\$480,000			+		\$0	
PVTA PVTA		Purchase Shop Equipment - All Garages	2023 - \$120,000	\$120,000					\$0 \$0	
PVIA	114402	Enviromental Compliance	2023 - \$4,000	\$4,000	\$1,000	\$0	\$C	δ <u></u>	<u>۵</u> 0	\$5,000
PVTA	300900	ADA Operating Assistance	2023 - \$1,326,720	\$1,326,720	\$0	\$0	\$331,680	\$0	\$0	\$1,658,400
PVTA PVTA		PLANNING	2023 - \$200,000	\$200,000	\$0	\$0	\$50,000) \$0	\$0	\$250,000
PVTA	117400	PREVENTIVE MAINTENANCE	2023 - \$5,320,986	\$5,320,986	\$0	\$0	\$1,330,247	, \$0	\$0	\$6,651,233
BAT		BUY REPLACEMENT 40-FT BUS (4)	2023 - \$5,520,900	\$1,225,000						
BAT		BUY REPLACEMENT 35-FT BUS (2)		\$650,000						\$1,300,000
BAT		BUY ASSOC CAP MAINT ITEMS	+	\$100,000						
BAT		ACQUIRE - SHOP EQUIPMENT Sand Sweeper, Bus Washer		\$324,000					\$0	\$405,000
BAT	116202	PURCHASE COMMUNICATIONS SYSTEM	+ ! !	\$40,000			\$C			\$50,000 \$75,000 \$50,000 \$45,000
BAT	113404	REHAB/RENOVATE - BUS PARK & RIDE LOT		\$60,000	\$15,000	\$0	\$C	\$0	\$0	\$75,000
BAT	114220	ACQUIRE - MISC SUPPORT EQUIPMENT		\$40,000	\$10,000	\$0	\$C	\$0	\$0	\$50,000
BAT	114211	ACQUIRE - SUPPORT VEHICLES (1)		\$36,000		\$0	Ψ°	\$0		\$45,000
BAT		OPERATING ASSISTANCE		\$2,800,000		\$0				\$5,600,000
MART		ADA Operating Assistance	¦ 	\$300,000		\$0	<i>+ - ,</i>	\$0	\$0	\$362,500
MART		50/50 Federal Operating Assistance		\$2,100,000		\$0	\$2,100,000	\$0	\$0	\$4,200,000
MART		Buy Replacement Cutaways (5)		\$284,000	\$71,000	\$0 \$0	\$C		\$0 \$0	\$355,000 \$150,000
MART	114420	Replace/Upgrade IT Related Support Equipment		\$120,000	\$30,000	\$0	\$0	\$0	\$0	\$150,000
MWRTA	117C00	NON FIXED ROUTE ADA PARA SERVICE	2023 - \$1,600,000	\$1,600,000	\$0	\$0	\$400,000	\$0	\$0	\$2,000,000
MWRTA		ACQUISITION OF BUS SUPPORT EQUIP/FACILITIES	2023 - \$225,000	\$225,000	\$225,000	\$0	\$C	\$0	\$0 \$0 \$0 \$0	\$450,000 \$300,000
MWRTA		TECHNOLOGY SUPPORT/CAPITAL OUTREACH	2023 - \$150,000	\$150,000	\$150,000	\$0			\$0	\$300,000
MWRTA	113403	TERMINAL, INTERMODAL (TRANSIT) - BLANDIN		\$225,000	\$225,000	\$0	\$C	\$0	\$0	\$450,000
MWRTA	112402	TERMINAL, INTERMODAL (TRANSIT) - Framingham Commuter Rail Station (FCRS)		\$34,000	\$34,000	\$0	<u>م</u> ه	\$0	\$0	\$68,000
MVRTA		SGR Replace 1 Model Year 2018 Supervisory Vehicle	+	\$41,475						
GATRA		MOBILITY MANAGEMENT	2022 - \$140,000	\$140,000				\$0 \$0		
SRTA		ENGINEERING & DESIGN - BUS SUPPORT EQUIP/FACILITIES	2022 \$140,000	\$30,000		\$0		\$0		
SRTA		ACQUIRE - MISC OPS/MAINT SUPPORT EQUIPMENT	2023 - \$32,000	\$32,000				\$0	\$0	\$40.000
CCRTA		BUY REPLACEMENT 35-FT BUS (\$750,000 Stewide 5339)		\$600,000						\$1,500,000
MART		Rehab Fitchburg Admin/Maintenance Facility		\$80,000			\$C			
BAT		VEH OVERHAUL (UP TO 20% VEH MAINT) (4)		\$500,000	\$500,000	\$0	\$C	\$0	\$0	\$1,000,000
WRTA		REHAB/RENOVATE - MAINTENANCE FACILITY		\$28,000		\$0	\$0	\$0	\$0	\$1,000,000 \$35,000 \$2,675,755
PVTA		BUY REPLACEMENT 40-FT BUS - Electric (6)	 	\$2,140,604		\$0	\$C	\$0	\$0	\$2,675,755
PVTA	111401	REHAB/REBUILD 40-FT BUS (3)	2023 - \$675,000	\$675,000	\$450,000	\$0	\$C) <u>\$0</u>	\$0	\$1,125,000
PVTA	114402	REHAB/RENOVATE - MAINTENANCE FACILITY - Paratransit steel painting	2023 - \$360,000	\$360,000	\$90,000	\$0	\$C	\$0	\$0	\$450,000
	444404			¢200.000	¢00.000	ф. Ф.			¢0	¢450.000
PVTA MART		REHAB/RENOVATE - ADMINISTRATIVE FACILITY - Replace rooftop HVAC Buy Replacement Size C Low-floor Cutaways (2)	12023 - \$300,000	\$360,000 \$180,000			·}	- -	<u>_</u>	
MVRTA		BUY REPLACEMENT 35-FT BUS	+	\$180,000			·			
MBTA		Revenue Vehicle Program - 5307		\$129,957,124			. .			\$162,446,405
MBTA		Signals/Systems Upgrade Program - 5307	 !	\$27,136,607		\$0 ! \$0	.L			\$33,920,759
MBTA		Stations and Facilities Program - 5307	- -	\$1,439,088		\$0	\$C	\$0		
MWRTA		BUY REPLACEMENT <30 FT BUS - \$1,901,000 Statewide 5339		\$591,000	\$591,000			φφ,=ου	\$0	\$3,083,000
5310			Subtotal	\$230,931,243	\$10,383,951	\$0	\$30,899,521	\$1,262,627	\$43,081,682	\$318,111,093
MassDOT	111200	Mobility Assistance Program	2023 - \$6,035,579			\$4,000,000	\$0		\$0 \$0	\$10,035,579
5311			Subtotal	\$6,035,579	\$0	\$4,000,000	\$C	\$0	\$0	\$10,035,579
MassDOT	300900	Rural Formula		\$3,749,029		\$0	\$C			\$7,498,058
VTA	300901	UP TO 50% FEDERAL SHARE		\$2,000,000	\$0	\$0	\$0		L	\$2,000,000
			Subtotal	\$5,749,029	\$0	\$0	\$0	\$0	\$3,749,029	\$9,498,058
5337										

Transit Agency	FTA Activity Line Item	Project Description	Carryover (unobligated)	Federal Funds	RTACAP	MAP	SCA	TDC	Local Funds	Total Cost
GATRA	123402	REHAB/RENOV - RAIL STATION	2021 - \$1,030,800	\$1,030,800	\$0	\$0	\$0	\$0	\$257,700	\$1,288,500
WRTA	123403	TERMINAL, INTERMODAL (TRANSIT)		\$2,570,177	\$0	\$0	\$0	\$(\$642,544	\$3,212,721
MBTA		Bridge & Tunnel Program - 5337		\$42,698,292	\$0	\$0	\$0	\$(\$10,674,573	\$53.372.865
MBTA	121200	Revenue Vehicle Program - 5337 Signals/Systems Upgrade Program - 5337		\$16,986,118	\$0 \$0 \$0 \$0 \$0	\$0	\$0	\$(\$4,246,530	\$21,232,648 \$36,165,796 \$83,566,926
MBTA	126301	Signals/Systems Upgrade Program - 5337		\$28,932,637	' \$0	\$0	\$0	\$(\$7,233,159	\$36,165,796
MBTA	123400	Stations and Facilities Program - 5337		\$66,853,541	\$0	\$0	\$0	\$(\$83,566,926
5000			Subtotal	\$159,071,565	\$0	\$0	\$0	\$() \$39,767,891	\$198,839,456
5339 CCRTA	114200	ACQUISITION OF BUS SUPPORT EQUIP/FACILITIES	2019 - \$685,154	\$685,154	\$171,289	\$0	\$0	\$() \$0	\$856,443
SRTA		BUY REPLACEMENT VAN (3)	2023 - \$144,000	\$144,000		\$0	L	\$(
WRTA		BUY REPLACEMENT 40-FT BUS		\$601,880		\$0		\$120,376	\$0	\$601,880
MART	111203	Buy Replacement 30ft Bus (3)		\$720,000	\$270,000	\$0	\$0	¢0,014		\$1,350,000
MassDOT	111200	Bus and Bus Facilities (Statewide)		\$1,721,158		\$0	\$0	\$(\$430,290	\$2.151.448
MBTA	111400	Bus Program - 5339		\$7,111,531	\$0	\$0			\$1,777,883	
			Subtotal	\$10,983,723		\$0	\$0	\$120,376		
Other Federal										
SRTA		BUY REPLACEMENT 35-FT BUS (3) Statewide 5339	l	\$750,000		\$0	\$0	\$(
BRTA		BUY REPLACEMENT 35-FT BUS (2)		\$794,981	\$198,745	\$0	\$0	\$(\$993,726
MBTA	126301	PTC - RRIF/TIFIA Financing		\$80,000,000) \$0	\$0	\$0	\$() \$0) \$0	\$993,726 \$80,000,000 \$82,493,726
0.1			Subtotal	\$81,544,981	\$948,745	\$0	\$0	\$() \$0	\$82,493,726
Other Non- Federal										A 15.000
CATA		BUY ASSOC CAP MAINT ITEMS		\$0		\$0		\$(<u> </u>
FRTA FRTA				\$0 \$0	\$15,000	\$0		\$(\$(\$0	
		REHAB/RENOVATE - SHOP EQUIPMENT		\$0 \$0	\$10,000	<u>\$0</u>		\$(\$(
GATRA		BUY REPLACEMENT VAN (6) BUY REPLACEMENT <30 FT BUS (4)		\$0 \$0) \$0) \$0	\$0 \$0		\$(\$(
GATRA VTA		BUY REPLACEMENT <30 FT BUS (4) BUY REPLACEMENT 40-FT BUS (2)		\$0 \$0	ان (1,700,000	<u>\$0</u> \$0	<u>۵</u> ۵	\$(\$(
VTA		BUY REPLACEMENT 35-FT BUS (2)		\$0 \$0		مې مې	φ0 ΦΦ	هر \$(
VTA		REHAB/REBUILD - CAPITOL BUS		\$0 \$0) \$75,000		پ و ۵۵	\$(\$(\$0 \$0	\$75,000
VTA		BUY REPLACEMENT VAN		\$0 \$0		\$0 \$0				
VTA		REHAB/RENOVATE - ADMIN/MAINT FACILITY		\$0 \$0	\$75,000	\$0 \$0		\$(\$0	\$75,000
VTA		ACQUIRE - BUS PASSENGER SHELTERS		\$0	\$50.000	\$0	\$0	\$(
VTA VTA	113209	ACQUIRE - BUS ROUTE SIGNING		\$0 \$0 \$0	\$50,000 \$20,000 \$75,000 \$75,000	\$0	\$0	\$(\$0	\$50,000 \$50,000 \$20,000 \$75,000 \$75,000
NRTA	1000002	PREVENTIVE MAINTENANCE		\$0	\$75,000	\$0		\$(\$(\$0	\$75,000
NRTA	995000	TRAVELER INFORMATION		\$0	\$75,000	\$0	\$0	\$0	\$0	\$75,000
MassDOT	112220	RTA: Facility and System Modernization		\$0	\$32,416,455	\$0	\$0	\$(\$32,416,455
MassDOT	400000	RTA Planning Assistance Transit Technical Assistance		\$0	\$2,000,000	\$0	\$0	\$(\$0	
MassDOT	900000	Transit Technical Assistance	[\$0	\$2,000,000	\$0	\$0	\$(\$0	\$2,000,000 \$60,000
VTA	114211	ACQUIRE - SUPPORT VEHICLES		\$0	\$60,000	\$0	\$0	\$(\$60,000
CATA		AFC 2.0		\$0		\$0	\$0	\$(\$300,000
NRTA		REHAB/RENOVATE - MOBILE FARE COLL EQUIP		\$0	\$20,000	<u>\$0</u>		\$(\$20,000
FRTA	113210	ACQUIRE - BUS PASSENGER SHELTERS		\$0 \$0		\$0		\$0 \$0) <u>\$0</u>	
		i	Subtotal	\$0 \$494,316,120		\$0	\$0 \$30,899,521	\$0 \$1,383,003		\$41,476,455 \$674,483,552

j	ansit Proje			!	i			!	į	ļ
Transit	FTA Activity	Project Description	Carryover	Federal Funds	RTACAP	МАР	SCA	TDC	Local Funds	Total Cost
Agency	Line Item		(unobligated)							
5307				A (a a a a a a a a a a	A 05 000	.				A 4 9 5 9 9 9
BAT BAT		BUY ASSOC CAP MAINT ITEMS VEH OVERHAUL (UP TO 20% VEH MAINT) (4)		\$100,000		\$0 \$0	\$	D \$(
BAT		REHAB/RENOVATE - BUS PARK & RIDE LOT		\$500,000 \$60,000		\$0 \$0	ې م)))))) \$(
BAT		ACQUIRE - MISC SUPPORT EQUIPMENT		\$40,000				5 0 \$(
BAT		ACQUIRE - SUPPORT VEHICLES (1)		\$36,000						\$45,000
BAT		TERMINAL, INTERMODAL (TRANSIT) - Bathrooms, OSS secure area		\$220,000		\$0) \$(\$(
BAT		ACQUIRE - MISC SUPPORT EQUIPMENT - Parking System		\$80,000		\$0	\$() i \$(\$100,000
BAT		OPERATING ASSISTANCE Operating, ADA, PM		\$2,900,000		\$0	\$2,900,00		\$(\$5,800,000
BRTA	1000002	PREVENTIVE MAINTENANCE		\$160,000	\$40,000	\$0	\$(D \$() \$(\$200,000
BRTA		BUY REPLACEMENT <30 FT BUS (4)		\$437,162		\$0	\$	D \$ () <mark> \$</mark> (
CATA		PREVENTIVE MAINTENANCE	2024 - \$285,000	\$285,000		\$0	\$	D \$ () \$356,250
CATA		Acquire Small Capital	2024 - \$55,000	\$55,000			\$(0 \$() \$() \$83,750
CATA		Replace 1 30' bus	2024 - \$225,000	\$225,000		\$0	\$	0 \$(\$(
CCRTA	300901	UP TO 50% FEDERAL SHARE	2023 - \$800,000	\$800,000	\$0	\$0	\$800,00	D \$0	\$0	\$1,600,000
CODTA	1171.00	MOBILITY MANAGEMENT	12024 ¢1 200 000	¢1 200 000	¢0	ድሳ	¢200.00	ი. ღ ი		¢1 500 000
CCRTA CCRTA		NOBILITY MANAGEMENT	2024 - \$1,200,000	\$1,200,000 \$600,000		\$0 \$0	\$300,00 \$150,00) \$() \$() \$1,500,000 \$750,000
CCRTA		PREVENTIVE MAINTENANCE	12023 - \$000,000	\$5,600,000		\$0 \$0	\$1,400,00			
CCRTA		BUY REPLACEMENT 35-FT BUS (\$750,000 Statewide 5339)	2024 - \$150,000	\$600,000	پر \$150,000	\$0 \$0	\$1,400,000 \$			\$1,500,000
CCRTA		REHAB/RENOVATE - MAINTENANCE FACILITY	2023 - \$640,000	\$640,000	\$160,000	\$0 \$0	\$ \$		γ <u></u>) \$(\$800,000
CCRTA		REHAB/RENOVATE - BUS TERMINAL	2024 - \$400,000	\$400,000	\$100,000	\$0) 	500,000
CCRTA		CONSTRUCTION - BUS SHELTERS	2023 - \$60,800	\$60,800	\$15,200	\$0	\$) \$()	\$76,000
GATRA		MOBILITY MANAGEMENT	2023 - \$140,000	\$140,000		\$0	\$35.00) \$() \$(\$175,000
GATRA	117C00	NON FIXED ROUTE ADA PARA SERV				\$0	\$330.00	D \$() \$(\$1,650,000
GATRA	300901	OPERATING ASSISTANCE		\$1,320,000 \$650,000	\$0	\$0	\$650,00	D \$ (\$(\$1,300,000
			2020 - \$157,757;							
			2021 - \$16,571;							
			2022 - \$771,732;							
			2023 - \$389,288;							
GATRA		PREVENTIVE MAINTENANCE	2024 - \$99,288	\$4,480,000	\$0	\$0	\$1,120,00) \$(
GATRA		SHORT RANGE TRANSIT PLANNING		\$80,000	\$0	\$0	\$20,00) \$(
LRTA		Terminal & Building Equipment and Maintenance		\$80,000	\$20,000			~		
LRTA		BUY ASSOC CAP MAINT ITEMS (IT EQUIPMENT)		\$8,000			<u>\$</u>	D \$(
LRTA		BUY ASSOC CAP SPARE PARTS 2025	0004 \$454.000	\$80,000		\$0 \$0	\$ ¢4 400 07	0 <mark>; \$(</mark>		
		OPERATING ASSISTANCE 2025 SHORT RANGE TRANSIT PLANNING 2025	2024 - \$154,333	\$3,831,128 \$88,000		\$0 \$0		9 <u>i \$0</u> 0i \$0		
LRTA MART		Rehab Historic Transit Bldg - Athol Depot		\$240,000		\$0 \$0) \$22,000) \$0	
MART		50/50 Federal Operating Assistance		\$2,100,000		\$0 \$0			- -	
MART		ADA Operating Assistance		\$300,000		\$0 \$0	\$75,00			
MART		Buy Replacement Cutaways (5)		\$288,000	\$72,000	\$0	φ/0,000 \$	5 5 5	\$0) \$375,000) \$360,000
MART		Buy Replacement Mini-buses (2)		\$200,000		\$0	\$	0. \$(\$250.000
MART		Replace/Upgrade IT Related Support Equipment		\$64,000		\$0	\$	D \$(
MART		Rehab Leominster Admin/Storage Facility		\$200,000		\$0	\$			\$250,000
MART	113404	Rehab Fitchburg Parking Garage		\$200,000	\$50,000	\$0	\$(D \$(\$(\$250,000
MART		Rehab Ayer Parking Garage		\$16,000		\$0	\$() \$ () \$(\$20,000
MART		Rehab Gardner Maintenance Facility		\$64,000		\$0	\$(D \$(-konserve en sie se sie se se
MBTA		Revenue Vehicle Program - 5307		\$132,668,035		\$0				\$165,835,044
MBTA	126301	Signals/Systems Upgrade Program - 5307		\$27,136,607	\$0	\$0	\$(0 \$0	\$6,784,152	\$33,920,759
	400.000	Otations and Facilities December 5007				* -	-			A FO C C C C C C C C C C
		Stations and Facilities Program - 5307	2021 - \$1,439,088			\$0	\$(0 \$(0 \$(2 \$1,798,860
MVRTA MVRTA	111202	SGR Replace model yr 2012 buses 4 of 8 delivery 2025 SHORT RANGE TRANSIT PLANNING		\$1,096,920 \$80,000		\$0 \$0	\$() <u>\$(</u>) \$() \$2,193,840 \$100,000
MVRTA	442400	PREVENTIVE MAINTENANCE		ې۵0,000 ۵۵ موې ومو	\$0 \$0	\$0 \$0	ه \$738,12			
MVRTA				\$2,952,505 \$729,135	1 \$0 \$0	\$0 \$0) \$() \$(00,030,030
MVRTA		NON FIXED ROUTE ADA PARA SERV		\$1,473,090	\$0 \$0				\$() \$()
MVRTA	114211	SGR Replace 1 Model Year 2019 Supervissory Vehicle		\$42,305				5 0 5 \$		
MWRTA	114200	ACQUISITION OF BUS SUPPORT EQUIP/FACILITIES	2024 - \$225,000	\$225,000				51 51 \$(
MWRTA		TECHNOLOGY SUPPORT/CAPITAL OUTREACH	2024 - \$172,600	\$172,600				5 0 1 \$() \$() \$345.200
MWRTA		TERMINAL, INTERMODAL (TRANSIT) - BLANDIN		\$250,000		\$0 \$0		0 \$(\$500,000
				+,	,, ,,	0 0	Ψ	<u> </u>	<u>*`</u>	+====;====
MWRTA	117C00	NON FIXED ROUTE ADA PARA SERV	2024 - \$1,600,000	\$1,600,000	\$0	\$0	\$400,00	D \$0) \$(\$2,000.000
MWRTA		BUY REPLACEMENT < 30 FT BUS		\$616,000		\$0	\$	5 \$0	\$() \$2,000,000) \$1,232,000
PVTA	111106	REHAB/RENOVATE - SHOP EQUIPMENT	2024 - \$120,000	\$120,000		\$0	\$	0 \$(

Agency Line Network Process P						Comprover		
PriMa Histologic Human Entrory Recht Corport 2024 - 110.000 510.000 54,000 55 56 56 56 56 56 56 56 56 56 56 56 56 56 56 56 56 56 56 56 56 56 56 56 56 56 56 56 56 56 56 56 56 56 56 56 56 56 56 56 56 56 56 56 56 56 56 56 56 56 56 56 56 56 56 56 56 56 56 56 56 56 56 56 56 56 56 56 56 56 56 56 56 56 56 56 56 56 56 56 56 56 56 56 56 56 56 56 56 56 56 56 56 56<	TDC Local Funds Total Cost	SCA TDC	MAP	RTACAP	Federal Funds	Carryover (unobligated)	^{ry} Project Description	ency Line Item
P/TA I14048 PERIARENOV ADRALOZ 2024. \$14,000 \$1,000 \$6 \$6 \$6 \$6 P/TA ITADE REPORTS EACL & EQUES FACL & EQUE PACLYTY. CONVENT LANCE 2024. \$13,000 \$10,000 \$10,000 \$10,000 \$10,000 \$10,000 \$10,000 \$10,000 \$10,000 \$10,000 \$10,000 \$10,000 \$10,000 \$10,000 \$10,000 \$10,000 \$10,000 \$10,000 \$10,000 \$10,000 \$10,000 \$10,000 \$10,000 \$10,000 \$10,000 \$10,000 \$10,000 \$10,000 \$10,000 \$10,000 \$10,000 \$10,000 \$10,000 \$10,000 \$10,000 \$10,000 \$10,000 \$10,000 \$10,000 \$10,000 \$10,000 \$10,000 \$10,000 \$10,000 \$10,000 \$10,000 \$10,000 \$10,000 \$10,000 \$10,000 \$10,000 \$10,000 \$10,000 \$10,000 \$10,000 \$10,000 \$10,000 \$10,000 \$10,000 \$10,000 \$10,000 \$10,000 \$10,000 \$10,000 \$10,000 \$10,000 \$10,000 \$10,000 <	\$0 \$0 \$0 \$ ^t	\$0	\$0	\$1,000	\$4,000	2024 - \$4,000	02 REHAB/RENOVATE - MAINTENANCE FACILITY - Environmental Compliance	TA 114402
P/IA 11998/BEHARKENDV RCTCLACCESS FACLS FLOUP ON BUSIES 2021-98.00 50000 50100 50100 50100 50100 50100 50100 50100 50100 50100 50100 50100 50100 50100 50100 50100 50100 50100 50100 50100 50100 50100 50100 50100 50100 50100 50100 50100 50100 50100 50100 50100 50100 50100 50100 50100 50100 50100 50100 50100 50100 50100 50100 50100 50100 50100 50100 50100 50100 50100 50100 50100 50100 50100 50100 50100 50100 50100 50100 50100 50100 501000 501000 501000 501000 501000 501000 501000 501000 501000 5010000 5010000 5010000 5010000 5010000 5010000 5010000 5010000 5010000 50100000 50100000 501000000		\$0	\$0	\$4,000		2024 - \$16,000	08 REHAB/RENOV SIGNAGE	TA 119408
MYIA 11422 PERABENDOVITE MAINTERNACE FACULTY Conventionability 2021-450.000 \$80.000 \$80.000 \$80.000 \$80.000 \$80.000 \$80.000 \$80.000 \$80.000 \$80.000 \$80.000 \$80.000 \$80.000 \$80.000 \$80.000 \$80.000 \$80.000 \$80.000 \$80.000 \$80.000 \$80.000 \$80.000 \$80.000 \$80.000 \$80.000 \$80.000 \$80.000 \$80.000 \$80.000 \$80.000 \$80.000 \$80.000 \$80.000 \$80.000 \$80.000 \$80.000 \$80.000 \$80.000 \$80.000 \$80.000 \$80.000 \$80.000 \$80.000 \$80.000 \$80.000 \$80.000 \$80.000 \$80.000 \$80.000 \$80.000 \$80.000 \$80.000 \$80.000 \$80.000 \$80.000 \$80.000 \$80.000 \$80.000 \$80.000 \$80.000 \$80.000 \$80.000 \$80.000 \$80.000 \$80.000 \$80.000 \$80.000 \$80.000 \$80.000 \$80.000 \$80.000 \$80.000 \$80.000 \$80.000 \$80.000 \$80.000 \$80.000 \$80.000 \$80.000 \$80.000 \$80.000 \$80.000 \$80.000 \$80.000 \$80.000 \$80.000 \$80.000 \$80.000 \$80.000 \$80.000 \$80.000 <t< td=""><td>\$0! \$0! \$0! \$1</td><td>\$0</td><td>\$0</td><td></td><td>\$5,600</td><td></td><td>06 REHAB/RENOV BICYCLE ACCESS, FACIL & EQUIP ON BUSES</td><td>A 119406</td></t<>	\$0! \$0! \$0! \$1	\$0	\$0		\$5,600		06 REHAB/RENOV BICYCLE ACCESS, FACIL & EQUIP ON BUSES	A 119406
P/TA THADE TRANSPERSION TE - MARTE NAME PRACTIFY CLASSEs ADD to the set of the se	\$0							A 119402
Price International Processing Price State Sta	\$0 \$0 \$0 \$100							
P/TA 111402/encodence S02 S0 S0 <td>\$0 \$0 \$0 \$250</td> <td>\$0</td> <td>\$0</td> <td>\$50,000</td> <td>\$200,000</td> <td>2024 - \$200,000</td> <td></td> <td>A 114402</td>	\$0 \$0 \$0 \$250	\$0	\$0	\$50,000	\$200,000	2024 - \$200,000		A 114402
PYTA 44000/ELANNING 2024 S20,000 SS 0,000 SS 0 SS 0 SS 1,000 SS 0 P/TA 11000/PERVENTVE MARTENANCE 2024 S3,20,700 \$1,302,007 \$0 \$0 \$1,302,007 \$0 \$0 \$0 \$0 \$0 \$0 \$0 \$0 \$0 \$0 \$0 \$0 \$0 \$0 \$0 \$0 \$0 \$0 \$0 \$0 \$0 \$0 \$0 \$0 \$0 \$0 \$0 \$0 \$0 \$0 \$0 \$0 \$0 \$0 \$0 \$0 \$0 \$0 \$0 \$0 \$0 \$0 \$0 \$0 \$0 \$0 \$0 \$0 \$0 \$0 \$0 \$0 \$0 \$0 \$0 \$0 \$0 \$0 \$0 \$0 \$0 \$0 \$0 \$0 \$0 \$0 \$0 \$0 \$0 \$0 \$0 \$0 \$0 \$0 \$0 \$0 \$0 \$0 \$0 \$0 \$0	\$0 \$0 \$0 \$1,750	\$0	\$0	\$350,000	\$1,400,000	2024 - \$1,400,000		A 114402
PYTA 44000/ELANNING 2024 S20,000 SS 0,000 SS 0 SS 0 SS 1,000 SS 0 P/TA 11000/PERVENTVE MARTENANCE 2024 S3,20,700 \$1,302,007 \$0 \$0 \$1,302,007 \$0 \$0 \$0 \$0 \$0 \$0 \$0 \$0 \$0 \$0 \$0 \$0 \$0 \$0 \$0 \$0 \$0 \$0 \$0 \$0 \$0 \$0 \$0 \$0 \$0 \$0 \$0 \$0 \$0 \$0 \$0 \$0 \$0 \$0 \$0 \$0 \$0 \$0 \$0 \$0 \$0 \$0 \$0 \$0 \$0 \$0 \$0 \$0 \$0 \$0 \$0 \$0 \$0 \$0 \$0 \$0 \$0 \$0 \$0 \$0 \$0 \$0 \$0 \$0 \$0 \$0 \$0 \$0 \$0 \$0 \$0 \$0 \$0 \$0 \$0 \$0 \$0 \$0 \$0 \$0 \$0						 		
PUTA 300800 ADA OPERATING ASSISTANCE 2024 - 51,027,70 S0 S0 <t< td=""><td></td><td></td><td>}</td><td>\$100,000</td><td></td><td></td><td></td><td></td></t<>			}	\$100,000				
PYTA 11/7A00/FREVENTIVE MAINTENANCE 2024 - \$5, 20, 986 \$5, 20, 986 \$0 \$1, 300, 207 \$0 \$0 PYTA 11/2000/FREVENTIVE MAINTENANCE 2024 - \$1, 67, 307 \$460, 367 \$60, 307 \$60, 307 \$60, 307 \$60, 307 \$60, 307 \$60, 307 \$60, 307 \$60, 307 \$60, 307 \$60, 307 \$60, 307 \$60, 307 \$60, 307 \$60, 307 \$60, 307 \$60, 307 \$60, 307 \$60, 307 \$60, 307 \$60, 307 \$60, 307 \$60, 307 \$60, 307 \$60, 307 \$60, 307 \$60, 307 \$60, 307 \$60, 307 \$60, 307 \$60, 307 \$60, 307 \$60, 307 \$60, 307 \$60, 307 \$60, 307 \$60, 307 \$60, 307 \$60, 307 \$60, 307 \$60, 307 \$60, 307 \$60, 307 \$60, 307 \$60, 307 \$60, 307 \$60, 307 \$60, 307 \$60, 307 \$60, 307 \$60, 307 \$60, 307 \$60, 307 \$60, 307 \$60, 307 \$60, 307 \$60, 307 \$60, 307 \$60, 307 \$60, 307 \$60, 307 \$60, 307 \$60, 307 \$60, 307 \$60, 307	\$50,000 \$0 \$0 \$0 \$250	\$50,000	\$0	\$0	\$200,000	2024 - \$200,000	00 PLANNING	A 440000
PYTA 11/7A00/FREVENTIVE MAINTENANCE 2024 - \$5, 20, 986 \$5, 20, 986 \$0 \$1, 300, 207 \$0 \$0 PYTA 11/2000/FREVENTIVE MAINTENANCE 2024 - \$1, 67, 307 \$460, 367 \$60, 307 \$60, 307 \$60, 307 \$60, 307 \$60, 307 \$60, 307 \$60, 307 \$60, 307 \$60, 307 \$60, 307 \$60, 307 \$60, 307 \$60, 307 \$60, 307 \$60, 307 \$60, 307 \$60, 307 \$60, 307 \$60, 307 \$60, 307 \$60, 307 \$60, 307 \$60, 307 \$60, 307 \$60, 307 \$60, 307 \$60, 307 \$60, 307 \$60, 307 \$60, 307 \$60, 307 \$60, 307 \$60, 307 \$60, 307 \$60, 307 \$60, 307 \$60, 307 \$60, 307 \$60, 307 \$60, 307 \$60, 307 \$60, 307 \$60, 307 \$60, 307 \$60, 307 \$60, 307 \$60, 307 \$60, 307 \$60, 307 \$60, 307 \$60, 307 \$60, 307 \$60, 307 \$60, 307 \$60, 307 \$60, 307 \$60, 307 \$60, 307 \$60, 307 \$60, 307 \$60, 307 \$60, 307 \$60, 307 \$60, 307	\$331,680 \$0 \$0 \$1,658	\$331.680	٩٥	\$0	¢1 326 700	2024 - \$1 326 700		300000
PYTA 116202 PURCHASE COMMUNICATIONS SYSTEM - ITS 2024 - \$1,877,397 \$1,957,387 \$489,346 \$6 \$6 \$6 \$6 \$6 \$6 \$6 \$6 \$6 \$6 \$6 \$6 \$6 \$6 \$6 \$6 \$6 \$6 \$6 \$6 \$6 \$6 \$6 \$6 \$6 \$6 \$6 \$6 \$6 \$6 \$6 \$6 \$6 \$6 \$6 \$6 \$6 \$6 \$6 \$6 \$6 \$6 \$6 \$6 \$6 \$6 \$6 \$6 \$6 \$6 \$6 \$6 \$6 \$6 \$6 \$6 \$6 \$6 \$6 \$6 \$6 \$6 \$6 \$6 \$6 \$6 \$6 \$6 \$6 \$6 \$6 \$6 \$6 \$6 \$6 \$6 \$6 \$6 \$6 \$6 \$6 \$6 \$6 \$6 \$6 \$6 \$6 \$6 \$6 \$6 \$6 \$6		4351,000	φυ	φ0	φ1,320,700	2024 - \$1,520,700		300300
PVTA 1110015007 REPLACEMENT 40-FT BUS (3) 2024 - \$163,666 \$862,067 \$\$163,371 \$30 \$30 \$30 \$30 SRTA 114202 ACQUIRE - MISC OPERALAT SUPPORT EQUIPARALICITIES 2024 - \$30,000 \$30,000 \$30 \$30 \$30 \$30 \$30 \$30 \$30 \$30 \$30 \$30 \$30 \$30 \$30 \$30 \$30 \$30 \$30 \$30 \$30 \$30 \$30 \$30 \$30 \$30 \$30 \$30 \$30 \$30 \$30 \$30 \$30 \$30 \$30 \$30 \$30 \$30 \$30 \$30 \$30 \$30 \$30 \$30 \$30 \$30 \$30 \$30 \$30 \$30 \$30 \$30 \$30 \$30 \$30 \$30 \$30 \$30 \$30 \$30 \$30 \$30 \$30 \$30 \$30 \$30 \$30 \$30 \$30 \$30 \$30 \$30 \$30 \$30 \$30 \$30 \$30 \$30 \$30 \$30 \$30 \$30 \$30 \$30 \$30 \$30 \$30 \$30	1,330,247 \$0 \$0 \$6,65´	\$1,330,247	\$0	\$0	\$5,320,986	2024 - \$5,320,986	00 PREVENTIVE MAINTENANCE	A 117A00
SRTA 14/223/ACQUIRE MISC OPERAMINT SUPPORT EQLIPMENT 2024 - \$22,000 \$32,000 \$30,000 \$30 \$30 \$30 \$30 \$30 \$30 \$30 \$30 \$30 \$30 \$30 \$30 \$30 \$30 \$30 \$30 \$30 \$30 \$30 \$30 \$30 \$30 \$30 \$30 \$30 \$30 \$30 \$30 \$30 \$30 \$30 \$30 \$30 \$30 \$30 \$30 \$30 \$30 \$30 \$30 \$30 \$30 \$30 \$30 \$30 \$30 \$30 \$30 \$30 \$30 \$30 \$30 \$30 \$30 \$30 \$30 \$30 \$30 \$30 \$30 \$30 \$30 \$30 \$30 \$30 \$30 \$30 \$30 \$30 \$30 \$30 \$30 \$30 \$30 \$30 \$30 \$30 \$30 \$30 \$30 \$30 \$30 \$30 \$30 \$30 \$30 \$30 \$30		\$0	\$0	\$489,349	\$1,957,397	2024 - \$1,957,397	02 PURCHASE COMMUNICATIONS SYSTEM - ITS	A 116202
SRTA '14 ATOLIENSINEERING'S DESIGN-SUS SUPPORT VENUEPORT SUPPORT 2024: \$80,000 \$30,000 \$77,500 \$30 \$30 \$30 \$30 \$30 \$30 \$30 \$30 \$30 \$30 \$30 \$30 \$30 \$30 \$30 \$30 \$30 \$30 \$30 \$30 \$30 \$30 \$30 \$30 \$30 \$30 \$30 \$30 \$30 \$30 \$30 \$30 \$30 \$30 \$30 \$30 \$30 \$30 \$30 \$30 \$30 \$30 \$30 \$30 \$30 \$30 \$30 \$30 \$30 \$30 \$30 \$30 \$30 \$30 \$30 \$30 \$30 \$30 \$30 \$30 \$30 \$30 \$30 \$30 \$30 \$30 \$30 \$30 \$30 \$30 \$30 \$30 \$30 \$30 \$30 \$30 \$30 \$30 \$30 \$30 \$30 \$30 \$30 \$30 \$30 \$30 \$30 \$30				\$518,371	\$682,067			-
SRTA 114211 ACQUIRE: OPENALINT SUPPORT VEHICLES (1) 2024: \$82,000 \$80,000 \$60 \$0 \$0 \$0 \$0 \$0 \$0 \$0 \$0 \$0 \$0 \$0 \$0 \$0 \$0 \$0 \$0 \$0 \$0 \$0 \$0 \$0 \$0 \$0 \$0 \$0 \$0 \$0 \$0 \$0 \$0 \$0 \$0 \$0 \$0 \$0 \$0 \$0 \$0 \$0 \$0 \$0 \$0 \$0 \$0 \$0 \$0 \$0 \$0 \$0 \$0 \$0 \$0 \$0 \$0 \$0 \$0 \$0 \$0 \$0 \$0 \$0 \$0 \$0 \$0 \$0 \$0 \$0 \$0 \$0 \$0 \$0 \$0 \$0 \$0 \$0 \$0 \$0 \$0 \$0 \$0 \$0 \$0 \$0 \$0 \$0 \$0 \$0 \$0 \$0 \$0 \$0 \$0 \$0	\$0 \$0 \$0 \$40		T -					
SRTA 111202[20]/Y REFLACEMENT 35/FT RUS [2] 2024 : 550,000 560,000 560,000 560,000 560,000 560,000 560,000 560,000 560,000 560,000 560,000 560,000 560,000 560,000 560,000 560,000 560,000 560,000 560,000 560,000 560,000 560,000 560,000 560,000 560,000 560,000 560,000 560,000 560,000 560,000 560,000 560,000 560,000 560,000 560,000 560,000 560,000 560,000 560,000 560,000 560,000 560,000 560,000 560,000 560,000 560,000 560,000 560,000 560,000 560,000 560,000 560,000 560,000 560,000 560,000 560,000 560,000 560,000 560,000 560,000 560,000 560,000 560,000 560,000 560,000 560,000 560,000 560,000 560,000 560,000 560,000 560,000 560,000 560,000 560,000 560,000 560,000 560,000	\$0 \$0 \$0 \$0	[*]						ra 114100
SRTA 1142206/CQUIRE: TRANSIT EMANCEMENTS 2024: 50:00 58:000 52:000 50 50 50 50 50 50 50 50 50 50 50 50 50 50 50 50 50 50 50 50 50 50 50 50 50 50 50 50 50 50 50 50 50 50 50 50 50 50 50 50 50 50 50 50 50 50 50 50 50 50 50 50 50 50 50 50 50 50 50 50 50 50 50 50 50 50 50 50 50 50 50 50 50 50 50 50 50 50 50 50 50 50 50 50 50 50 50 50 50 50 50 50 50 50								TA 114211
SRTA 111215(BUY REPLACEMENT VAN (b) 2024 - \$124,000 \$14,000 \$35,000 \$01 \$02 \$02 \$120,000 \$120,000 \$01 \$02 \$02 \$120,000 \$01 \$02 \$02 \$120,000 \$01 \$01 \$02 \$02 \$120,000 \$01 \$01 \$02 \$120,000 \$01 \$01 \$01 \$01 \$01 \$01 \$01 \$01 \$01 \$01 \$01 \$01 \$01 \$01 \$01 \$01 \$01 \$01 \$01 \$01 \$01 \$01 \$01 \$01 \$01 \$01 \$01 \$01 \$01 \$01 \$01 \$01 \$01 \$01 \$01 \$01 \$01 \$01 \$01 \$01 \$01 \$01 \$01 \$01 \$01 \$01 \$01 \$01 \$01 \$01 \$01 \$01 \$01 \$01 \$01 \$01 \$01 \$01 \$01 \$01 \$01 \$01 \$01 \$01 \$01 \$01	\$0 \$0 \$0 \$1,000			\$500,000	\$500,000			TA 111202
SRTA 114207/ACQUIRE - ADP HARDWARE (SOFTWARE (TS)) 2024 - \$72,000 \$12,000 \$30 \$61 \$61 \$61 \$61 \$61 \$61 \$61 \$61 \$61 \$61 \$61 \$61 \$61 \$61 \$61 \$61 \$61 \$61 \$61 \$61 \$61 \$61 \$61 \$61 \$61 \$61 \$61 \$61 \$61 \$61 \$61 \$61 \$61 \$61 \$61 \$61 \$61 \$61 \$61 \$61 \$61 \$61 \$61 \$61 \$61 \$61 \$61 \$61 \$61 \$61 \$61 \$61 \$61 \$61 \$61 \$61 \$61 \$61 \$61 \$61 \$61 \$61 \$61 \$61 \$61 \$61 \$61 \$61 \$61 \$61 \$61 \$61 \$61 \$61 \$61 \$61 \$61 \$61 \$61 \$61 \$61 \$61 \$61 \$61 \$61 \$61 \$61 \$61 \$61							· · · · · · · · · · · · · · · · · · ·	A 114220
SRTA 442400/SHORT RANGE TRANSIT PLANING 2024 : \$72,000 \$37,2000 \$30 \$30 \$30 \$30 \$30 \$30 \$30 \$30 \$30 \$30 \$30 \$30 \$30 \$30 \$30 \$30 \$30 \$30 \$30 \$30 \$30 \$30 \$30 \$30 \$30 \$30 \$30 \$30 \$30 \$30 \$30 \$30 \$30 \$30 \$30 \$30 \$30 \$30 \$30 \$30 \$30 \$30 \$30 \$30 \$30 \$30 \$30 \$30 \$30 \$30 \$30 \$30 \$30 \$30 \$30 \$30 \$30 \$30 \$30 \$30 \$30 \$30 \$30 \$30 \$30 \$30 \$30 \$30 \$30 \$30 \$30 \$30 \$30 \$30 \$30 \$30 \$30 \$30 \$30 \$30 \$30 \$30 \$30 \$30 \$30 \$30 \$30 \$30 \$30 \$30 \$			<u> </u>					IA 111215
SRTA 111601LEASE ASSOC CAP MAINT TENS (The Lesse) 2024 : \$72,000 \$72,000 \$18,000 \$00 \$00 \$00 \$00 \$00 \$00 \$00 \$00 \$00 \$00 \$00 \$00 \$00 \$00 \$00 \$00 \$00 \$00 \$00 \$00 \$00 \$00 \$00 \$00 \$00 \$00 \$00 \$00 \$00 \$00 \$00 \$00 \$00 \$00 \$00 \$00 \$00 \$00 \$00 \$00 \$00 \$00 \$00 \$00 \$00 \$00 \$00 \$00 \$00 \$00 \$00 \$00 \$00 \$00 \$00 \$00 \$00 \$00 \$00 \$00 \$00 \$00 \$00 \$00 \$00 \$00 \$00 \$00 \$00 \$00 \$00 \$00 \$00 \$00 \$00 \$00 \$00 \$00 \$00 \$00 \$00 \$00 \$00 \$00 \$00 \$00 \$00 \$00 \$00								IA 114207
SRTA 3008001 OP FEATING ASSISTANCE 2023 Stanow 5180.000 S0 S0 S40.000 S0 S0 <ths0< th=""> S0 <ths0< th=""></ths0<></ths0<>				ېU 40,000	\$72,000 \$72,000			
2001 2003 2003 2003 2003 2003 2003 2003 2003 2003 2003 2003 2003 2003 2003 2003 2003 2003 2003 2003 2003 2003 2003 2003 2003 2003 2003 2003 2003 2003 2003 2003 2003 2003 2003 2003 2003 2003 2003 2003 2003 2003 2003 2003 2003 2003 2003 2003 2003 2003 2003 2003 2003 2003 2003 2003 2003 2003 2003 2003 2003 2003 2003 2003 2003 2003 2003 2003 2003 2003 2003 2003 2003 2003 2003 2003 2003 2003 2003 2003 2003 2003 2003 2003 2003 2003 2003 2003 2003 2003 2003 2003 <th< td=""><td>\$0, \$0, \$0, \$0, \$0, \$0, \$0, \$0, \$0, \$0,</td><td></td><td></td><td></td><td></td><td></td><td></td><td></td></th<>	\$0, \$0, \$0, \$0, \$0, \$0, \$0, \$0, \$0, \$0,							
SRTA Mail of the constraint of the constrain	<u> </u>	\$40,000	φ0	φ0	φ100,000	2023 - \$100,000		JA 500900
SRTA 300001 UP TO S0% FEDERAL SHARE - Operating \$1885.432 \$26, 285, 432 \$00 \$6, 285, 432 \$00 \$00 \$200, 000 \$00 \$200, 000 \$00 \$200, 000 \$00 \$200, 000 \$00 \$00 \$00 \$00 \$00 \$00 \$00 \$00 \$00 \$00 \$00 \$00 \$00 \$00 \$00 \$00 \$00 \$00 \$00 \$00 \$00 \$00 \$00 \$00 \$00 \$00 \$00 \$00 \$00 \$00 \$00 \$00 \$00 \$00 \$00 \$00 \$00 \$00 \$00 \$00 \$00 \$00 \$00 \$00 \$00 \$00 \$00 \$00 \$00 \$00 \$00 \$00 \$00 \$00 \$00 \$00 \$00 \$00 \$00 \$00 \$00 \$00 \$00 \$00 \$00 \$00 \$00 \$00 \$00 \$00 \$00 \$00 \$00 \$00 \$00 \$00 \$00 \$0								
SRTA 117A00[PREVENTIVE WAINTENANCE 2023 - \$800,000 \$90 \$200,000 \$30 \$30 \$30 \$30 \$30 \$30 \$30 \$30 \$30 \$30 \$30 \$30 \$30 \$30 \$30 \$30 \$30 \$30 \$30 \$30 \$30 \$30 \$30 \$30 \$30 \$30 \$30 \$30 \$30 \$30 \$30 \$30 \$30 \$30 \$30 \$30 \$30 \$30 \$30 \$30 \$30 \$30 \$30 \$30 \$30 \$30 \$30 \$30 \$30 \$30 \$30 \$30 \$30 \$30 \$30 \$30 \$30 \$30 \$30 \$30 \$30 \$30 \$30 \$30 \$30 \$30 \$30 \$30 \$30 \$30 \$30 \$30 \$30 \$30 \$30 \$30 \$30 \$30 \$30 \$30 \$30 \$30 \$30 \$30 \$30 \$30 \$30 \$30 \$30 \$30 </td <td>6,285,432 \$0 \$0 \$12,570</td> <td>\$6,285,432</td> <td>\$0</td> <td>\$0</td> <td>\$6,285,432</td> <td>•</td> <td>01 UP TO 50% FEDERAL SHARE - Operating</td> <td>TA 300901</td>	6,285,432 \$0 \$0 \$12,570	\$6,285,432	\$0	\$0	\$6,285,432	•	01 UP TO 50% FEDERAL SHARE - Operating	TA 300901
WRTA 300901UP TO 50% FEDERAL SHARE \$64.463.033 \$01 \$50 \$56.463.033 \$00 \$50 \$50 \$50 \$50 \$50 \$50 \$50 \$50 \$50 \$50 \$50 \$50 \$50 \$50 \$50 \$50 \$50 \$50 \$50 \$50 \$50 \$50 \$50 \$50 \$50 \$50 \$50 \$50 \$50 \$50 \$50 \$50 \$50 \$50 \$50 \$50 \$50 \$50 \$50 \$50 \$50 \$50 \$50 \$50 \$50 \$50 \$50 \$50 \$50 \$50 \$50 \$50 \$50 \$50 \$50 \$50 \$50 \$50 \$50 \$50 \$50 \$50 \$50 \$50 \$50 \$50 \$50 \$50 \$50 \$50 \$50 \$50 \$50 \$50 \$50 \$50 \$50 \$50 \$50 \$50 \$50 \$50 \$50 \$50 \$50 \$50 \$50 \$50 <td></td> <td></td> <td><u>↓</u></td> <td>*</td> <td></td> <td></td> <td>· · · · · · · · · · · · · · · · · · ·</td> <td></td>			<u>↓</u>	*			· · · · · · · · · · · · · · · · · · ·	
WRTA 1142111ACQUIRE - INSC SUPPORT VEHICLES \$56,000 \$14,000 \$00 \$00 \$00 \$00 \$00 \$00 \$00 \$00 \$00 \$00 \$00 \$00 \$00 \$00 \$00 \$00 \$00 \$00 \$00 \$00 \$00 \$00 \$00 \$00 \$00 \$00 \$00 \$00 \$00 \$00 \$00 \$00 \$00 \$00 \$00 \$00 \$00 \$00 \$00 \$00 \$00 \$00 \$00 \$00 \$00 \$00 \$00 \$00 \$00 \$00 \$00 \$00 \$00 \$00 \$00 \$00 \$00 \$00 \$00 \$00 \$00 \$00 \$00 \$00 \$00 \$00 \$00 \$00 \$00 \$00 \$00 \$00 \$00 \$00 \$00 \$00 \$00 \$00 \$00 \$00 \$00 \$00 \$00 \$00 \$00 \$00 \$00 \$00 \$00 \$00 \$00 </td <td></td> <td></td> <td></td> <td></td> <td></td> <td></td> <td></td> <td></td>								
WRTA 114220/ACQUIRE - MISC SUPPORT EQUIPMENT \$99,208 \$24,802 \$0 \$0 \$0 \$0 WRTA 114200/ACQUIRE - ADP MAINT TEMS \$64,4000 \$16,000 \$0 \$0 \$0 \$0 \$0 \$0 \$0 \$0 \$0 \$0 \$0 \$0 \$0 \$0 \$0 \$0 \$0 \$0 \$0 \$0 \$0 \$0 \$0 \$0 \$0 \$0 \$0 \$0 \$0 \$0 \$0 \$0 \$0 \$0 \$0 \$0 \$0 \$0 \$0 \$0 \$0 \$0 \$0 \$0 \$0 \$0 \$0 \$0 \$0 \$0 \$0 \$0 \$0 \$0 \$0 \$0 \$0 \$0 \$0 \$0 \$0 \$0 \$0 \$0 \$0 \$0 \$0 \$0 \$0 \$0 \$0 \$0 \$0 \$0 \$0 \$0 \$0 \$0 \$0 \$0 \$0 \$0 \$0 \$0 \$0 \$0 \$0 \$0 \$0 \$0 \$0 \$0 \$0 \$0 <	\$0 <u></u> \$0 <u>\$0</u> \$0 <u>\$0</u> \$70					 		TA 114211
WRTA 111240[BUY ASSOC CAP MAINT ITEMS \$644.000 \$161.000 \$00 \$00 \$00 \$00 \$00 \$00 \$00 \$00 \$00 \$00 \$00 \$00 \$00 \$00 \$00 \$00 \$00 \$00 \$00 \$00 \$00 \$00 \$00 \$00 \$00 \$00 \$00 \$00 \$00 \$00 \$00 \$00 \$00 \$00 \$00 \$00 \$00 \$00 \$00 \$00 \$00 \$00 \$00 \$00 \$00 \$00 \$00 \$00 \$00 \$00 \$00 \$00 \$00 \$00 \$00 \$00 \$00 \$00 \$00 \$00 \$00 \$00 \$00 \$00 \$00 \$00 \$00 \$00 \$00 \$00 \$00 \$00 \$00 \$00 \$00 \$00 \$00 \$00 \$00 \$00 \$00 \$00 \$00 \$00 \$00 \$00 \$00 \$00 \$00 \$00 \$00 \$00 \$00 \$00 \$00 \$00 \$00 \$00 \$00 \$00 <td< td=""><td>\$0 \$0 \$0 \$50</td><td>\$0</td><td>\$0</td><td>\$10,000</td><td>\$40,000</td><td> !</td><td>20 ACQUIRE - MISC SUPPORT EQUIPMENT</td><td></td></td<>	\$0 \$0 \$0 \$50	\$0	\$0	\$10,000	\$40,000	 !	20 ACQUIRE - MISC SUPPORT EQUIPMENT	
WRTA 114207/ACQUIRE: ADP HARDWARE \$60,000 \$15,000 \$00 \$00 \$00 \$00 \$00 \$00 \$00 \$00 \$00 \$00 \$00 \$00 \$00 \$00 \$00 \$00 \$00 \$00 \$00 \$00 \$00 \$00 \$00 \$00 \$00 \$00 \$00 \$00 \$00 \$00 \$00 \$00 \$00 \$00 \$00 \$00 \$00 \$00 \$00 \$00 \$00 \$00 \$00 \$00 \$00 \$00 \$00 \$00 \$00 \$00 \$00 \$00 \$00 \$00 \$00 \$00 \$00 \$00 \$00 \$00 \$00 \$00 \$00 \$00 \$00 \$00 \$00 \$00 \$00 \$00 \$00 \$00 \$00 \$00 \$00 \$00 \$00 \$00 \$00 \$00 \$00 \$00 \$00 \$00 \$00 \$00 \$00 \$00 \$00 \$00 \$00 \$00 \$00 \$00 \$00 \$00 \$00 \$00 \$00 \$00 \$00 </td <td></td> <td>\$0</td> <td>\$0</td> <td>\$24,802</td> <td>\$99,208</td> <td></td> <td>20 ACQUIRE - MISC SUPPORT EQUIPMENT</td> <td>TA 114220</td>		\$0	\$0	\$24,802	\$99,208		20 ACQUIRE - MISC SUPPORT EQUIPMENT	TA 114220
WRTA 114208 ACQUIRE - ADP SOFTWARE \$40,000 \$10,000 \$00 \$00 \$00 \$00 \$00 \$00 \$00 \$00 \$00 \$00 \$00 \$00 \$00 \$00 \$00 \$00 \$00 \$00 \$00 \$00 \$00 \$00 \$00 \$00 \$00 \$00 \$00 \$00 \$00 \$00 \$00 \$00 \$00 \$00 \$00 \$00 \$00 \$00 \$00 \$00 \$00 \$00 \$00 \$00 \$00 \$00 \$00 \$00 \$00 \$00 \$00 \$00 \$00 \$00 \$00 \$00 \$00 \$00 \$00 \$00 \$00 \$00 \$00 \$00 \$00 \$00 \$00 \$00 \$00 \$00 \$00 \$00 \$00 \$00 \$00 \$00 \$00 \$00 \$00 \$00 \$00 \$00 \$00 \$00 \$00 \$00 \$00 \$00 \$00 \$00 \$00 \$00 \$00 \$00 \$00 \$00 \$00 \$00 \$00 \$00	\$0 \$0 \$0 \$805 \$0 \$0 \$0 \$75	\$0	\$0	\$161,000	\$644,000			TA 111240
WRTA 119402 BUS SHELTERS \$30,000 \$7,500 \$00 \$00 \$00 \$00 \$00 \$00 \$00 \$00 \$00 \$00 \$00 \$00 \$00 \$00 \$00 \$00 \$00 \$00 \$00 \$00 \$00 \$00 \$00 \$00 \$00 \$00 \$00 \$00 \$00 \$00 \$00 \$00 \$00 \$00 \$00 \$00 \$00 \$00 \$00 \$00 \$00 \$00 \$00 \$00 \$00 \$00 \$00 \$00 \$00 \$00 \$00 \$00 \$00 \$00 \$00 \$00 \$00 \$00 \$00 \$00 \$00 \$00 \$00 \$00 \$00 \$00 \$00 \$00 \$00 \$00 \$00 \$00 \$00 \$00 \$00 \$00 \$00 \$00 \$00 \$00 \$00 \$00 \$00 \$00 \$00 \$00 \$00 \$00 \$00 \$00 \$00 \$00 \$00 \$00 \$00 \$00 \$00 \$00 \$00 \$00			L			! ! 		
WRTA 119208 PURCHASE SIGNAGE \$16,000 \$4,000 \$00 \$00 \$00 \$00 \$00 \$00 \$00 \$00 \$00 \$00 \$00 \$00 \$00 \$00 \$00 \$00 \$00 \$00 \$00 \$00 \$00 \$00 \$00 \$00 \$00 \$00 \$00 \$00 \$00 \$00 \$00 \$00 \$00 \$00 \$00 \$00 \$00 \$00 \$00 \$00 \$00 \$00 \$00 \$00 \$00 \$00 \$00 \$00 \$00 \$00 \$00 \$00 \$00 \$00 \$00 \$00 \$00 \$00 \$00 \$00 \$00 \$00 \$00 \$00 \$00 \$00 \$00 \$00 \$00 \$00 \$00 \$00 \$00 \$00 \$00 \$00 \$00 \$00 \$00 \$00 \$00 \$00 \$00 \$00 \$00 \$00 \$00 \$00 \$00 \$00 \$00<	\$0 \$0 \$0 \$50					! ! 		
WRTA 113401 REHAB/RENOVATE - BUS TERMINAL \$16,000 \$0 \$0 \$0 \$0 \$0 \$0 \$0 \$0 \$0 \$0 \$0 \$0 \$0 \$0 \$0 \$0 \$0 \$0 \$0 \$0 \$0 \$0 \$0 \$0 \$0 \$0 \$0 \$0 \$0 \$0 \$0 \$0 \$0 \$0 \$0 \$0 \$0 \$0 \$0 \$0 \$0 \$0 \$0 \$0 \$0 \$0 \$0 \$0 \$0 \$0 \$0 \$0 \$0 \$0 \$0 \$0 \$0 \$0 \$0 \$0 \$0 \$0 \$0 \$0 \$0 \$0 \$0 \$0 \$0 \$0 \$0 \$0 \$0 \$0 \$0 \$0 \$0 \$0 \$0 \$0 \$0 \$0 \$0 \$0 \$0 \$0 \$0 \$0 \$0 \$0 \$0 \$0 \$0 \$0 \$0 \$0 \$0 \$0 \$0 \$0 \$0 \$0 \$0 \$0 \$0 \$0 <			<u> </u>			; 		
WRTA 114402 REHAB/RENOVATE - MAINTENANCE FACILITY \$28,000 \$7,000 \$00 \$00 \$00 \$00 \$00 \$00 \$00 \$00 \$00 \$43,842,341 MassDOT 111200 BUY REPLACEMENTS - CAPITOL BUS \$6,035,579 \$00 \$4,000,000 \$00 \$00 \$00 \$00 \$00 \$00 \$00 \$00 \$00 \$00 \$00 \$00 \$00 \$00 \$00 \$00 \$00 \$00 \$00 \$00 \$00 \$00 \$00 \$00 \$00 \$00 \$00 \$00 \$00 \$00 \$00 \$00 \$00 \$00 \$00 \$00 \$00 \$00 \$00 \$00 \$00 \$00 \$00 \$00 \$00 \$00 \$00 \$00 \$00 \$00 \$00 \$00 \$00 \$00 \$00 \$00 \$00 \$00 \$00 \$00 \$00 \$00 \$00 \$00 \$00 \$00 \$00 \$00 \$00 \$00 \$00 \$00 \$00 \$00 \$00 \$00 \$00 \$00 \$00		·//				i ! *		
Subtetal Subtetal Subtetal S227,476,364 \$6,650,899 \$0 \$31,254,006 \$150,000 \$43,842,341 Solo Sec.035,579 \$0 \$4,000,000 \$0 \$0 \$0 \$0 Solo Subtetal \$6,035,579 \$0 \$4,000,000 \$0 \$0 \$0 \$0 Solo Subtetal \$6,035,579 \$0 \$4,000,000 \$0 \$0 \$0 \$0 \$0 \$0 \$0 \$0 \$0 \$0 \$0 \$0 \$0 \$0 \$0 \$0 \$0 \$0 \$0 \$0 \$0 \$0 \$0 \$0 \$0 \$0 \$0 \$0 \$0 \$0 \$0 \$0 \$0 \$0 \$0 \$0 \$0 \$0 \$0 \$0 \$0 \$0 \$0 \$0 \$0 \$0 \$0 \$0 \$0 \$0 \$0 \$0 \$0 \$0 \$0 \$0 \$0 \$0 \$0 \$0 \$0 <th< td=""><td>\$0; \$0; \$0; \$0; \$0; \$0; \$0; \$0; \$0; \$0;</td><td>· · · · · · · · · · · · · · · · · · ·</td><td>·</td><td></td><td></td><td>¦ </td><td></td><td></td></th<>	\$0; \$0; \$0; \$0; \$0; \$0; \$0; \$0; \$0; \$0;	· · · · · · · · · · · · · · · · · · ·	·			¦ 		
MassDOT 111200 BUY REPLACEMENTS - CAPITOL BUS \$6,035,579 \$0 \$4,000,000 \$0 \$0 \$0 \$0 5311 Subtotal \$6,035,579 \$0 \$4,000,000 \$0 \$0 \$0 \$0 5311 Subtotal \$2,000,000 \$0 \$0 \$0 \$0 \$0 \$0 \$0 \$0 \$0 \$0 \$0 \$0 \$0 \$0 \$0 \$0 \$0 \$0 \$0 \$0 \$0 \$0 \$0 \$0 \$0 \$0 \$0 \$0 \$0 \$0 \$0 \$0 \$0 \$0 \$0 \$0 \$0 \$0 \$0 \$0 \$0 \$0 \$0 \$0 \$0 \$0 \$0 \$0 \$0 \$0 \$0 \$0 \$0 \$0 \$0 \$0 \$0 \$0 \$0 \$0 \$0 \$0 \$0 \$0 \$0 \$0 \$0 \$0 \$0 \$0 \$0 \$0 \$0 \$0 \$0 \$0 \$0 \$0 \$0 \$0 \$0 \$0 \$0		Ψ~Ι	Ψ~I			Subtotal	02 REHAB/RENOVATE - MAINTENANCE FACILITY	TA 114402
Subtotal \$6,035,579 \$0 \$4,000,000 \$0 \$0 \$0 \$0 5311 Subtotal \$6,035,579 \$0 \$4,000,000 \$0 \$0 \$0 \$0 \$0 \$0 \$0 \$0 \$0 \$0 \$0 \$0 \$0 \$0 \$0 \$0 \$0 \$0 \$0 \$0 \$0 \$0 \$0 \$0 \$0 \$0 \$0 \$0 \$0 \$0 \$0 \$0 \$0 \$0 \$0 \$0 \$0 \$0 \$0 \$0 \$0 \$0 \$0 \$0 \$0 \$0 \$0 \$0 \$0 \$0 \$0 \$0 \$0 \$0 \$0 \$0 \$0 \$0 \$0 \$0 \$0 \$0 \$0 \$0 \$0 \$0 \$0 \$0 \$0 \$0 \$0 \$0 \$0 \$0 \$0 \$0 \$0 \$0 \$0 \$0 \$0 \$0 \$0 \$0 \$0 <t< td=""><td></td><td></td><td>* 4 000 000</td><td>A</td><td>A0.005.570</td><td></td><td></td><td></td></t<>			* 4 000 000	A	A 0.005.570			
S311 Subtotal \$2,000,000 \$0 \$0 \$0 \$0 VTA 300901 UP TO 50% FEDERAL SHARE \$2,000,000 \$0 \$0 \$0 \$0 \$0 \$0 \$0 \$0 \$0 \$0 \$0 \$0 \$0 \$0 \$0 \$0 \$0 \$0 \$0 \$0 \$0 \$0 \$0 \$0 \$0 \$0 \$0 \$0 \$0 \$0 \$0 \$0 \$0 \$0 \$0 \$0 \$0 \$0 \$0 \$0 \$0 \$0 \$0 \$0 \$0 \$0 \$0 \$0 \$0 \$0 \$0 \$0 \$0 \$0 \$0 \$0 \$0 \$0 \$0 \$0 \$0 \$0 \$0 \$0 \$0 \$0 \$0 \$0 \$0 \$0 \$0 \$0 \$0 \$0 \$0 \$0 \$0 \$0 \$0 \$0 \$0 \$0 \$0 \$0 \$0 \$0 \$0 \$0 \$0 \$0 \$0 \$0 \$0 \$0 \$0 \$0 \$0 \$0 <td< td=""><td></td><td></td><td>kanan manén di kananén manghi</td><td></td><td></td><td>Subtotal</td><td>UUBUY REPLACEMENTS - CAPITOL BUS</td><td>SDOT 111200</td></td<>			kanan manén di kananén manghi			Subtotal	UUBUY REPLACEMENTS - CAPITOL BUS	SDOT 111200
VTA 300901 UP TO 50% FEDERAL SHARE \$2,000,000 \$0 \$0 \$0 \$0 \$0 5337 Subtotal \$2,000,000 \$0 \$0 \$0 \$0 \$0 \$0 \$0 \$0 \$0 \$0 \$0 \$0 \$0 \$0 \$0 \$0 \$0 \$0 \$0 \$0 \$0 \$0 \$0 \$0 \$0 \$0 \$0 \$0 \$0 \$0 \$0 \$0 \$0 \$0 \$0 \$0 \$0 \$0 \$0 \$0 \$0 \$0 \$0 \$0 \$0 \$0 \$0 \$0 \$0 \$0 \$0 \$0 \$0 \$0 \$0 \$0 \$0 \$0 \$0 \$0 \$0 \$0 \$0 \$0 \$0 \$0 \$0 \$0 \$0 \$0 \$0 \$0 \$0 \$0 \$0 \$0 \$0 \$0 \$0 \$0 \$0 \$0 \$0 \$0 \$0 \$0 \$0 \$0 \$0 \$0 \$0 \$0 \$0 \$0 \$0 \$0 \$0 <th< td=""><td>\$01 \$00 \$10,030</td><td>ΨΟ</td><td>\$4,000,000</td><td>φυ</td><td>φ0,033,37<i>9</i></td><td>Subiotal</td><td></td><td>1</td></th<>	\$01 \$00 \$10,030	ΨΟ	\$4,000,000	φυ	φ0,033,37 <i>9</i>	Subiotal		1
Subtota Subtota \$2,000,000 \$0 \$0 \$0 \$0 \$0 5337 GATRA 123402 REHAB/RENOV - RAIL STATION 2022 - \$1,048,530 \$1,048,530 \$0 \$0 \$0 \$0 \$262,133 MBTA 122405 Bridge & Tunnel Program - 5337 2022 - \$1,048,530 \$1,048,530 \$0 \$0 \$0 \$10,674,573 MBTA 122405 Bridge & Tunnel Program - 5337 \$42,698,292 \$0 \$0 \$0 \$10,674,573 MBTA 121200 Revenue Vehicle Program - 5337 \$42,698,292 \$0 \$0 \$0 \$10,674,573 MBTA 121200 Revenue Vehicle Program - 5337 \$16,986,118 \$0 \$0 \$0 \$10,674,573 MBTA 126301 Signals/Systems Upgrade Program - 5337 \$28,932,637 \$0 \$0 \$0 \$17,378,022 MBTA 123400 Stations and Facilities Program - 5337 \$89,512,089 \$0 \$0 \$17,378,022 MBTA 123400 Stations and Facilities Program - 5337 \$80,517		· · · ·	T T T	\$0	\$2,000,000	<u>.</u>	01 UP TO 50% FEDERAL SHARE	
GATRA 123402 REHAB/RENOV - RAIL STATION 2022 - \$1,048,530 \$1,048,530 \$0 \$0 \$0 \$0 \$262,133 MBTA 122405 Bridge & Tunnel Program - 5337 \$42,698,292 \$0 \$0 \$0 \$0 \$10,674,573 MBTA 121200 Revenue Vehicle Program - 5337 \$16,986,118 \$0 \$0 \$0 \$42,46,530 MBTA 126301 Signals/Systems Upgrade Program - 5337 \$16,986,118 \$0 \$0 \$0 \$7,233,159 MBTA 123400 Stations and Facilities Program - 5337 \$69,512,089 \$0 \$0 \$0 \$17,378,022 MBTA 123400 Stations and Facilities Program - 5337 \$69,512,089 \$0 \$0 \$0 \$17,378,022 MBTA 123400 Stations and Facilities Program - 5337 \$69,512,089 \$0 \$0 \$0 \$17,378,022 MBTA 123400 Stations and Facilities Program - 5337 \$0 \$0 \$0 \$0 \$39,794,417 5339 \$0 \$0 \$0 \$0 \$0 \$0 \$0 \$0 \$0 \$0	\$0 \$0 \$0 \$2,000	\$0	\$0	\$0	\$2,000,000	Subtotal		
MBTA 122405 Bridge & Tunnel Program - 5337 \$42,698,292 \$0 \$0 \$0 \$10,674,573 MBTA 121200 Revenue Vehicle Program - 5337 \$16,986,118 \$0 \$0 \$0 \$4,246,530 MBTA 126301 Signals/Systems Upgrade Program - 5337 \$16,986,118 \$0 \$0 \$0 \$4,246,530 MBTA 126301 Signals/Systems Upgrade Program - 5337 \$28,932,637 \$0 \$0 \$0 \$7,233,159 MBTA 123400 Stations and Facilities Program - 5337 \$69,512,089 \$0 \$0 \$0 \$17,378,022 MBTA 123400 Stations and Facilities Program - 5337 \$69,512,089 \$0 \$0 \$0 \$17,378,022 MBTA 123400 Stations and Facilities Program - 5337 \$69,512,089 \$0 \$0 \$0 \$17,378,022 5339 \$0 \$0 \$0 \$0 \$0 \$0 \$0 \$0 \$0 \$0 CCRTA 114220 ACQUIRE - MISC SUPPORT EQUIPMENT 2023 - \$400,000 \$400,000 \$100,000 \$0 \$0 \$0 \$0 \$0								7
MBTA 122405 Bridge & Tunnel Program - 5337 \$42,698,292 \$0 \$0 \$0 \$10,674,573 MBTA 121200 Revenue Vehicle Program - 5337 \$16,986,118 \$0 \$0 \$0 \$4,246,530 MBTA 126301 Signals/Systems Upgrade Program - 5337 \$16,986,118 \$0 \$0 \$0 \$4,246,530 MBTA 126301 Signals/Systems Upgrade Program - 5337 \$28,932,637 \$0 \$0 \$0 \$7,233,159 MBTA 123400 Stations and Facilities Program - 5337 \$69,512,089 \$0 \$0 \$0 \$17,378,022 MBTA 123400 Stations and Facilities Program - 5337 \$69,512,089 \$0 \$0 \$0 \$17,378,022 MBTA 123400 Stations and Facilities Program - 5337 \$69,512,089 \$0 \$0 \$0 \$17,378,022 5339 \$0 \$0 \$0 \$0 \$0 \$0 \$0 \$0 \$0 \$0 \$0 \$0 \$0 \$0 \$0 \$0 \$0 \$0 \$0 \$0 \$0 \$0 \$0 \$0 \$0 \$0<	\$0 \$0 \$262,133 \$1,310	\$0	\$0	\$0	\$1.048.530	2022 - \$1.048.530	02 REHAB/RENOV - RAIL STATION	FRA 123402
MBTA 121200 Revenue Vehicle Program - 5337 \$16,986,118 \$0 \$0 \$0 \$4,246,530 MBTA 126301 Signals/Systems Upgrade Program - 5337 \$28,932,637 \$0 \$0 \$0 \$7,233,159 MBTA 123400 Stations and Facilities Program - 5337 \$69,512,089 \$0 \$0 \$0 \$17,378,022 MBTA 123400 Stations and Facilities Program - 5337 \$0 \$0 \$0 \$0 \$17,378,022 MBTA 123400 Stations and Facilities Program - 5337 \$0 \$0 \$0 \$39,794,417 5339 CCRTA 114220 ACQUIRE - MISC SUPPORT EQUIPMENT 2023 - \$400,000 \$400,000 \$100,000 \$0 \$0 \$0 \$0				\$0		· ····································		
MBTA 126301 Signals/Systems Upgrade Program - 5337 \$0 \$0 \$0 \$0 \$7,233,159 MBTA 123400 Stations and Facilities Program - 5337 \$69,512,089 \$0 \$0 \$0 \$17,378,022 MBTA Subtotal \$159,177,666 \$0 \$0 \$0 \$39,794,417 5339 CCRTA 114220 ACQUIRE - MISC SUPPORT EQUIPMENT 2023 - \$400,000 \$400,000 \$100,000 \$0 \$0 \$0 \$0 \$0 \$0 \$0 \$0 \$0 \$0 \$0 \$0 \$0 \$0 \$0 \$0 \$0 \$0 \$0 \$0 \$0 \$0 \$0 \$0 \$0 \$0 \$0 \$0 \$0 \$0 \$0 \$0 \$0 \$0 \$0 \$0 \$0 \$0 \$0 \$0 \$0 \$0 \$0 \$0 \$0 \$0 \$0 \$0 \$0 \$0 \$0 \$0 \$0 \$0 \$0 \$0 \$0 \$0 \$0 \$0 \$0 \$0 \$0 \$0 \$0 \$0 \$0 \$0						 ! !		
MBTA 123400 Stations and Facilities Program - 5337 \$69,512,089 \$0 \$0 \$17,378,022 Subtotal \$159,177,666 \$0 \$0 \$0 \$0 \$39,794,417 5339 CCRTA 114220 ACQUIRE - MISC SUPPORT EQUIPMENT 2023 - \$400,000 \$400,000 \$100,000 \$0 \$0 \$0 \$0			\$0	\$0		+ ! !		TA 126301
Subtotal \$159,177,666 \$0 \$0 \$0 \$39,794,417 5339 CCRTA 114220 ACQUIRE - MISC SUPPORT EQUIPMENT 2023 - \$400,000 \$400,000 \$100,000 \$0 \$0 \$0 \$0 \$0	\$0 \$0 \$17,378,022 \$86,890		\$01	\$01				TA 123400
CCRTA 114220 ACQUIRE - MISC SUPPORT EQUIPMENT 2023 - \$400,000 \$400,000 \$100,000 \$0 \$0 \$0 \$0 \$0 \$0 \$0			\$0	\$0		Subtotal		
	\$0 \$0 \$500	<u>م</u>	¢o	\$100,000	\$400.000	2023 - \$400.000		9 PTA 114220
$\frac{1}{2}\sqrt{2} + \frac{1}{2}\sqrt{2}\sqrt{2} + \frac{1}{2}\sqrt{2}\sqrt{2}\sqrt{2}\sqrt{2}\sqrt{2}\sqrt{2}\sqrt{2}\sqrt{2}\sqrt{2}$		·}	ው ወ	\$100,000	\$400,000 \$200,000			
CCRTA 111303 BUY 30-FT BUS FOR EXPANSION 2023 - \$960,000 \$960,000 \$240,000 \$0 \$0 \$0 \$0 \$0 \$0		φυ ¢∩	φ <u>0</u> ¢∩			·		

Transit Agency	FTA Activity Line Item	Project Description	Carryover (unobligated)	Federal Funds	RTACAP	МАР	SCA	TDC	Local Funds	Total Cost
			2021 - \$284,224;							
			2022 - \$300,647;							
			2023 - \$312,162;							
GATRA		BUY REPLACEMENT 35-FT BUS (2)	2024 - \$142,967	\$1,040,000						
MassDOT		BUY REPLACEMENTS - CAPITOL BUS		\$1,721,158		\$0				
MBTA	111400	Bus Program - 5339		\$7,233,138	\$0	\$0	\$0	\$0	\$1,808,285	\$9,041,423
PVTA	111401	REHAB/REBUILD 40-FT BUS (7)	2024 - \$1,596,000	\$452,441	\$452.441	\$0	\$0	\$0	\$0	\$2,500,882
PVTA		REHAB/REBUILD 35-FT BUS (5)	2024 - \$712,500	\$449,619	· · · /	L			\$0 \$0	L
WRTA		BUY REPLACEMENT 35-FT BUS	2024 - \$893,397	\$607,899	¢202,001 \$0	·L			L	L
	111202		Subtota		L	L		\$2,614,555		
Other		•		<i>•••••••••••••••••••••••••••••••••••••</i>	•••••••••••••	**	÷**	<i>,,,,,,,,,,,,,,,,,,,,,,,,,,,,,,,,,,,,,</i>	<i></i>	,,,,,,,, .
Federal										
SRTA	111202	BUY REPLACEMENT 35-FT BUS (3) Statewide 5339		\$750,000		\$0	\$0	\$0	\$0	\$1,500,000
WRTA	123403	TERMINAL, INTERMODAL (TRANSIT)		\$2,595,879	\$0	\$0	\$0	\$0	\$648,970	\$3,244,849
			Subtotal	\$3,345,879	\$750,000	\$0	\$0	\$0	\$648,970	
Other										
Non-										
Federal										
BAT		PURCHASE MISC ELEC/POWER EQUIP		\$0		L	L	\$0	Ļ	
FRTA		ACQUIRE - BUS ROUTE SIGNING		\$0	\$75,000		\$0	\$0		
GATRA		BUY REPLACEMENT VAN (6)		\$0	\$0	\$0		\$0		
GATRA		BUY REPLACEMENT <30 FT BUS (5)		\$0 \$0	\$0	\$0		\$0		\$400,000
NRTA		TRAVELER INFORMATION		\$0	\$75,000			\$0	\$0	\$75,000
NRTA				\$0 \$0 \$0	\$75,000			\$0	\$0	\$75,000
NRTA NRTA		REHAB/RENOVATE - MOBILE FARE COLL EQUIP		\$0 \$0	\$20,000		\$0	\$0 \$0	\$0 \$0	
		BUY REPLACEMENT <30 FT BUS		\$0 \$0	\$750,000		\$0	\$0 \$0	\$0 \$0	
NRTA VTA		REHAB/RENOVATE - SUPPORT VEHICLES		\$0 \$0	\$60,000			\$0 \$0	\$0 \$0	\$60,000
		ACQUIRE - BUS PASSENGER SHELTERS		\$U	\$50,000					
VTA VTA		BUY REPLACEMENT 40-FT BUS (2)		\$0 \$0 \$0	\$1,800,000		\$0 \$0			\$1,800,000
VTA		REHAB/RENOVATE - ADMIN/MAINT FACILITY ACQUIRE - BUS ROUTE SIGNING		\$0 \$0	\$100,000	T -	\$U	\$0	\$U	\$100,000 \$20,000
VTA		REHAB/REBUILD - CAPITOL BUS		\$U ¢0	\$20,000 \$100,000	\$U \$0	\$U ¢o	\$U ¢0	\$0 \$0	\$20,000 \$100,000
VTA		BUY REPLACEMENT <30 FT BUS		\$0 \$0	\$1,250,000	\$0 \$0	\$0 \$0	\$0 \$0		\$100,000 \$1,250,000
VIA	111204	DUT REFLAUEINENT SULFT DUD	Subtota		\$1,250,000 \$4,975,000	\$0 \$0		\$0 \$0	50 \$800,000	
	+		Tota			م ون \$4,000,000				
	<u>!</u>		I Ola	φ411,099,743	ψ13,741,221	φ4,000,000	ψ51,254,000	ψ2,704,555	φ00,094,013	ψ <u></u> υυ 4 ,070,207



					STIP: 2021 - 2025 (D)
MassDot Project ID	MassDOT Project Description	GHG Analysis Type	GHG Impact Description	GHG CO2 Impact (kg/yr)	Additional Information
Federal Fiscal	Year 2021				
Berkshire Reg	ion				
606406	HINSDALE- PERU- RECONSTRUCTION OF SKYLINE TRAIL (MIDDLEFIELD ROAD)	Qualitative	Qualitative Decrease in Emissions	0	
607328	ADAMS- PAVEMENT REHABILITATION & RELATED WORK ON ROUTE 8	Qualitative	Qualitative Decrease in Emissions	0	
608485	PITTSFIELD- LANESBOROUGH- RESURFACING AND RELATED WORK ON ROUTE 8 (FROM MM 44.43 TO MM 47.77)	Qualitative	No assumed impact/negligible impact on emissions	0	
608636	LENOX- SUPERSTRUCTURE REPLACEMENT, L-07- 006, ROARING BROOK ROAD OVER ROARING BROOK	Qualitative	No assumed impact/negligible impact on emissions	0	
608642	NEW MARLBOROUGH- SUPERSTRUCURE REPLACEMENT OF N-08-001, NORFOLK ROAD, N-08- 017, LUMBERT ROAD, N-08-018, CANAAN SOUTHFIELD ROAD OVER UMPACHENE BROOK	Qualitative	No assumed impact/negligible impact on emissions	0	
608647	SAVOY- BRIDGE SUPERSTRUCTURE REPLACEMENT, S-06-003, CENTER ROAD OVER CENTER BROOK	Qualitative	No assumed impact/negligible impact on emissions	0	
608854	PITTSFIELD- BRIDGE REPLACEMENT, P-10-034, MILL STREET OVER W. BRANCH OF HOUSATONIC RIVER	Qualitative	No assumed impact/negligible impact on emissions	0	
609105	WINDSOR- PAVEMENT PRESERVATION AND RELATED WORK ON ROUTE 9	Qualitative	Qualitative Decrease in Emissions	0	
609164	NORTH ADAMS- SYSTEMATIC BRIDGE MAINTENANCE, N-14-017, ROUTE 2 OVER HOOSIC RIVER	Qualitative	No assumed impact/negligible impact on emissions	0	
Berkshire Reg	ion		Total GHG Increase (kg/year)	0	
			Total GHG Reduction (kg/year)	0	
			Total GHG Difference (kg/year)	0	
Boston Regior	1				
601607	HULL- RECONSTRUCTION OF ATLANTIC AVENUE AND RELATED WORK FROM NANTASKET AVENUE TO COHASSET TOWN LINE	Quantified	Quantified Decrease in Emissions from Complete Streets Project	-6,586	



STIP: 2021 - 2025 (D)

					STIP: 2021 - 2025 (
MassDot Project ID	MassDOT Project Description	GHG Analysis Type	GHG Impact Description	GHG CO2 Impact (kg/yr)	Additional Information
604173	BOSTON- BRIDGE REPLACEMENT, B-16-016, NORTH WASHINGTON STREET OVER THE BOSTON INNER HARBOR	Qualitative	No assumed impact/negligible impact on emissions	0	
604952	LYNN- SAUGUS- BRIDGE REPLACEMENT, L-18- 016=S-05-008, ROUTE 107 OVER THE SAUGUS RIVER (AKA - BELDEN G. BLY BRIDGE)	Qualitative	No assumed impact/negligible impact on emissions	0	
604996	WOBURN- BRIDGE REPLACEMENT, W-43-017, NEW BOSTON STREET OVER MBTA	Quantified	RTP project included in the statewide model	0	
605287	CHELSEA- ROUTE 1 VIADUCT REHABILITATION (SB/NB) ON C-09-007 & C-09-011	Qualitative	No assumed impact/negligible impact on emissions	0	
606476	BOSTON- ROADWAY, CEILING & WALL RECONSTRUCTION, NEW JET FANS, AND OTHER CONTROL SYSTEMS IN SUMNER TUNNEL	Qualitative	No assumed impact/negligible impact on emissions	0	
606501	HOLBROOK- RECONSTRUCTION OF UNION STREET (ROUTE 139), FROM LINFIELD STREET TO CENTRE STREET/WATER STREET	Quantified	Quantified Decrease in Emissions from Complete Streets Project	-4,097	
606528	SOMERVILLE- BRIDGE REHABILITATION/RECONSTRUCTION, S-17-031, I-93 NB AND SB FROM ROUTE 28 TO TEMPLE STREET	Qualitative	No assumed impact/negligible impact on emissions	0	
607305	READING- INTERSECTION SIGNALIZATION @ ROUTE 28 & HOPKINS STREET	Quantified	Quantified Decrease in Emissions from Traffic Operational Improvement	-7,088	
607477	LYNNFIELD- PEABODY- RESURFACING & RELATED WORK ON ROUTE 1	Qualitative	No assumed impact/negligible impact on emissions	0	
607652	EVERETT- RECONSTRUCTION OF FERRY STREET, SOUTH FERRY STREET AND A PORTION OF ELM STREET	Quantified	Quantified Decrease in Emissions from Complete Streets Project	-435,976	
607761	SWAMPSCOTT- INTERSECTION & SIGNAL IMPROVEMENTS AT SR 1A (PARADISE ROAD) AT SWAMPSCOTT MALL	Qualitative	Qualitative Decrease in Emissions	0	
607888	BOSTON- MULTI-USE PATH CONSTRUCTION ON NEW FENWAY (PHASE I)	Quantified	Quantified Decrease in Emissions from Bicycle and Pedestrian Infrastructure	-57,724	
607901	DEDHAM- PEDESTRIAN IMPROVEMENTS ALONG ELM STREET & RUSTCRAFT ROAD CORRIDORS	Quantified	Quantified Decrease in Emissions from Bicycle and Pedestrian Infrastructure	-14,046	



					STIP: 2021 - 2025 (
MassDot Project ID	MassDOT Project Description	GHG Analysis Type	GHG Impact Description	GHG CO2 Impact (kg/yr)	Additional Information
608079	SHARON- BRIDGE REPLACEMENT, S-09-003 (40N), MASKWONICUT STREET OVER AMTRAK/MBTA	Qualitative	No assumed impact/negligible impact on emissions	0	
608146	MARBLEHEAD- INTERSECTION IMPROVEMENTS AT PLEASANT STREET & VILLAGE, VINE AND CROSS STREETS	Quantified	Quantified Decrease in Emissions from Complete Streets Project	-531	
608228	FRAMINGHAM- RECONSTRUCTION OF UNION AVENUE, FROM PROCTOR STREET TO MAIN STREET	Quantified	Quantified Increase in Emissions	217,978	
608443	LITTLETON- AYER- INTERSECTION IMPROVEMENTS ON ROUTE 2A AT WILLOW ROAD AND BRUCE STREET	Quantified	Quantified Decrease in Emissions from Traffic Operational Improvement	-52,102	
608467	MARLBOROUGH- RESURFACING AND RELATED WORK ON ROUTE 20	Qualitative	No assumed impact/negligible impact on emissions	0	
608482	CAMBRIDGE- SOMERVILLE- RESURFACING AND RELATED WORK ON ROUTE 28	Qualitative	No assumed impact/negligible impact on emissions	0	
608596	ESSEX- SUPERSTRUCTURE REPLACEMENT, E-11- 001 (2TV), ROUTE 133\MAIN STREET OVER ESSEX RIVER	Qualitative	Qualitative Decrease in Emissions	0	
608610	NEWTON- STEEL SUPERSTRUCTURE CLEANING (FULL REMOVAL) AND PAINTING OF N-12-055	Qualitative	No assumed impact/negligible impact on emissions	0	
608637	MAYNARD- BRIDGE REPLACMENT, M-10-006, CARRYING FLORIDA ROAD OVER THE ASSABET RIVER	Qualitative	No assumed impact/negligible impact on emissions	0	
608817	SALEM- LYNN- RESURFACING AND RELATED WORK ON ROUTE 107	Qualitative	No assumed impact/negligible impact on emissions	0	
608911	BELMONT- IMPROVEMENTS AT WELLINGTON ELEMENTARY SCHOOL (SRTS)	Qualitative	Qualitative Decrease in Emissions	0	
609102	GLOUCESTER- ESSEX- MANCHESTER-BY-THE-SEA- WENHAM- PAVEMENT PRESERVATION AND RELATED WORK ON ROUTE 128	Qualitative	No assumed impact/negligible impact on emissions	0	
610724	DISTRICT 4 - INTERSTATE PAVEMENT PRESERVATION	Qualitative	No assumed impact/negligible impact on emissions	0	
S10780	GREEN LINE EXTENSION PROJECT- EXTENSION TO COLLEGE AVENUE WITH THE UNION SQUARE SPUR	Quantified	RTP project included in the statewide model	0	



					STIP: 2021 - 2025 (D)
MassDot Project ID	MassDOT Project Description	GHG Analysis Type	GHG Impact Description	GHG CO2 Impact (kg/yr)	Additional Information
S10784	NEWTON MICROTRANSIT SERVICE	Quantified	Quantified Decrease in Emissions from New/Additional Transit Service	-24,809	
S10785	DAVIS SQUARE SIGNAL IMPROVEMENTS	Quantified	Quantified Decrease in Emissions from Other Improvements	-4,213	
S10786	CONCORD AVENUE TRANSIT SIGNAL PRIORITY	Quantified	Quantified Decrease in Emissions from Other Improvements	-645,620	
S10787	SHARON CARPOOL MARKETING	Qualitative	Qualitative Decrease in Emissions	0	Presumed decrease in SOV trips
S10788	BRUCE FREEMAN RAIL TRAIL BIKE SHELTERS	Quantified	Quantified Decrease in Emissions from Other Improvements	-2,707	
Boston Regior	1		Total GHG Increase (kg/year)	217,978	
			Total GHG Reduction (kg/year)	-1,255,499	
			Total GHG Difference (kg/year)	-1,037,521	
Cape Cod					
607319	MASHPEE- CORRIDOR IMPROVEMENTS & RELATED WORK ON NATHAN ELLIS HIGHWAY (ROUTE 151), FROM MASHPEE ROTARY TO FALMOUTH T.L.	Quantified	Quantified Decrease in Emissions from Bicycle and Pedestrian Infrastructure	-11,670	AC Project programmed for 2021, 2022, 2023
Cape Cod			Total GHG Increase (kg/year)	0	
			Total GHG Reduction (kg/year)	-11,670	
			Total GHG Difference (kg/year)	-11,670	
Central Mass					
606220	HARDWICK- RESURFACING & RELATED WORK ON THE GILBERTVILLE SECTIONS OF ROUTES 32 AND 32A	Quantified	Quantified Decrease in Emissions from Bicycle and Pedestrian Infrastructure	-161	
607434	WESTBOROUGH- SUPERSTRUCTURE REPLACEMENT (PEDESTRIAN BRIDGE), W-24-010, FISHER STREET OVER CSX	Qualitative	Qualitative Decrease in Emissions	0	
607903	GRAFTON- RECLAMATION ON ROUTE 122A (MAIN STREET), FROM PROVIDENCE ROAD TO SUTTON T.L.	Quantified	Quantified Decrease in Emissions from Bicycle and Pedestrian Infrastructure	-2,200	



					STIP: 2021 - 2025 (D)		
MassDot Project ID	MassDOT Project Description	GHG Analysis Type	GHG Impact Description	GHG CO2 Impact (kg/yr)	Additional Information		
S10779	Worcester Regional Transit Authority - Westborough Demand Response Rideshare Service Pilot	Quantified	Quantified Decrease in Emissions from New/Additional Transit Service	-2,666			
Central Mass			Total GHG Increase (kg/year)	0			
			Total GHG Reduction (kg/year)	-5,027			
			Total GHG Difference (kg/year)	-5,027			
Franklin Region	Franklin Region						
606463	BUCKLAND- RECONSTRUCTION & MINOR WIDENING ON CONWAY STREET, SUMMER STREET, SOUTH STREET & CONWAY ROAD	Qualitative	No assumed impact/negligible impact on emissions	0	Construction. Total project cost \$7,868,506. A/C over 2 years. TEC score 9.1.		
607588	NORTHFIELD- BIKE/PED BRIDGE CONSTRUCTION TO REPLACE N-22-002, SCHELL BRIDGE OVER THE CONNECTICUT RIVER	Quantified	Quantified Decrease in Emissions from Bicycle and Pedestrian Infrastructure	-246			
608724	GREENFIELD- RECONSTRUCTION OF WISDOM WAY, FROM 480 FEET EAST OF PETTY PLAIN ROAD TO MILL STREET (0.43 MILES)	Quantified	Quantified Decrease in Emissions from Complete Streets Project	-5,127			
Franklin Region	n		Total GHG Increase (kg/year)	0			
			Total GHG Reduction (kg/year)	-5,373			
			Total GHG Difference (kg/year)	-5,373			
Martha's Viney	ard						
608142	OAK BLUFFS- CONSTRUCTION OF A SHARED USE PATH ALONG BEACH ROAD, FROM THE LAGOON POND BRIDGE NORTHERLY TO THE EASTVILLE AVENUE/COUNTY ROAD INTERSECTION	Qualitative	Qualitative Decrease in Emissions	0	GHG Qualitative Decrease reported in FFY 2022		
Martha's Vineyard			Total GHG Increase (kg/year)	0			
			Total GHG Reduction (kg/year)	0			
			Total GHG Difference (kg/year)	0			
Merrimack Valley							
605306	HAVERHILL- BRIDGE REPLACEMENT, H-12-039, I-495 (NB & SB) OVER MERRIMACK RIVER	Qualitative	No assumed impact/negligible impact on emissions	0			



					STIP: 2021 - 2025 (D)
MassDot Project ID	MassDOT Project Description	GHG Analysis Type	GHG Impact Description	GHG CO2 Impact (kg/yr)	Additional Information
608298	GROVELAND- GROVELAND COMMUNITY TRAIL, FROM MAIN STREET TO KING STREET	Quantified	Quantified Decrease in Emissions from Bicycle and Pedestrian Infrastructure	-2,710	
608761	HAVERHILL- INTERSECTION RECONSTRUCTION ON ROUTE 108 (NEWTON ROAD) AT ROUTE 110 (KENOZA AVENUE AND AMESBURY ROAD)	Quantified	Quantified Decrease in Emissions from Traffic Operational Improvement	-8,307	
609251	LAWRENCE- INTERSECTION IMPROVEMENTS AT SOUTH BROADWAY (ROUTE 28) AND MOUNT VERNON STREET	Quantified	Quantified Decrease in Emissions from Traffic Operational Improvement	-380,222	
610663	NEWBURYPORT- RIVERFRONT CLIPPER CITY RAIL TRAIL CONSTRUCTION	Qualitative	Qualitative Decrease in Emissions	0	CO2 reductions quantified as part of project # 606503 Newburyport Clipper City Rail Trail Phase II which has been completed
S10777	MVRTA FLEX TO FTA TO REPLACE YR 2009 BUSES WITH NEW BUSES DELIVERY 2022 (7 of 9)	Quantified	Quantified Decrease in Emissions from Bus Replacement	-20,049	
Merrimack Valley			Total GHG Increase (kg/year)	0	
			Total GHG Reduction (kg/year)	-411,288	
			Total GHG Difference (kg/year)	-411,288	
Montachusett					
607431	WESTMINSTER- RESURFACING & RELATED WORK ON ROUTE 140, FROM ROUTE 2A TO PATRICIA ROAD	Qualitative	Qualitative Decrease in Emissions	0	
608548	WINCHENDON- IMPROVEMENTS & RELATED WORK ON CENTRAL STREET (ROUTE 202), FROM FRONT STREET TO MAPLE STREET (0.5 MILES)	Qualitative	Qualitative Decrease in Emissions	0	
608561	LEOMINSTER- IMPROVEMENTS AT ROUTE 12 (NORTH MAIN STREET) AT HAMILTON STREET; ROUTE 12 (NORTH MAIN STREET) AT NELSON STREET	Qualitative	Qualitative Decrease in Emissions	0	
608657	LUNENBURG- BRIDGE REHABILITATION, L-17-009, ROUTE 2A OVER PEARL HILL BROOK	Qualitative	No assumed impact/negligible impact on emissions	0	
608888	GARDNER- RECLAMATION AND RELATED WORK ON PEARSON BOULEVARD	Qualitative	Qualitative Decrease in Emissions	0	



					STIP: 2021 - 2025 (D)
MassDot Project ID	MassDOT Project Description	GHG Analysis Type	GHG Impact Description	GHG CO2 Impact (kg/yr)	Additional Information
608891	GARDNER- RESURFACING AND RUMBLE STRIP INSTALLATION ON ROUTE 140	Qualitative	Qualitative Decrease in Emissions	0	
609411	FITCHBURG- LEOMINSTER- TWIN CITIES RAIL TRAIL CONSTRUCTION (PHASE II)	Quantified	Quantified Decrease in Emissions from Bicycle and Pedestrian Infrastructure	-407,831	
Montachusett			Total GHG Increase (kg/year)	0	
			Total GHG Reduction (kg/year)	-407,831	
			Total GHG Difference (kg/year)	-407,831	
Northern Middle	esex				
608297	TEWKSBURY- RESURFACING AND SIDEWALK RECONSTRUCTION ON ROUTE 38 BEGINNING AT COLONIAL DRIVE NORTH TO THE INTERSECTION OF OLD BOSTON ROAD APPROXIMATELY 1.5 MILES.	Qualitative	Qualitative Decrease in Emissions	0	
608603	DUNSTABLE- IMPROVEMENTS ON MAIN STREET (ROUTE 113), FROM PLEASANT STREET TO 750 FT EAST OF WESTFORD STREET	Quantified	Quantified Decrease in Emissions from Bicycle and Pedestrian Infrastructure	-182	Decrease from addition of sidewalk facilities along Route 113
Northern Middle	esex		Total GHG Increase (kg/year)	0	
			Total GHG Reduction (kg/year)	-182	
			Total GHG Difference (kg/year)	-182	
Old Colony					
607217	EASTON- CORRIDOR IMPROVEMENTS ON DEPOT STREET (ROUTE 123), FROM NEWELL CIRCLE TO WASHINGTON STREET (ROUTE 138)	Quantified	Quantified Decrease in Emissions from Traffic Operational Improvement	-132,863	
608086	AVON- INTERSECTION IMPROVEMENTS AT HARRISON BOULEVARD AND POND STREET	Quantified	Quantified Decrease in Emissions from Traffic Operational Improvement	-989,860	
608829	STOUGHTON- IMPROVEMENTS AT WEST ELEMENTARY SCHOOL (SRTS)	Qualitative	Qualitative Decrease in Emissions	0	
Old Colony			Total GHG Increase (kg/year)	0	
			Total GHG Reduction (kg/year)	-1,122,723	
			Total GHG Difference (kg/year)	-1,122,723	



					STIP: 2021 - 2025 (D)
MassDot Project ID	MassDOT Project Description	GHG Analysis Type	GHG Impact Description	GHG CO2 Impact (kg/yr)	Additional Information
Pioneer Valley					
605032	HADLEY- RECONSTRUCTION ON ROUTE 9, FROM MIDDLE STREET TO MAPLE/SOUTH MAPLE STREET	Quantified	Quantified Decrease in Emissions from Complete Streets Project	-354	Construction / (YOE \$25,553,642) Project A/C over 2 years FFY 2021 \$8,793,026, FFY 2022 \$16,760,616 /61 TEC / 75% / STBG
606552	NORTHAMPTON– BRIDGE REPLACEMENT, N-19-059, I-91 OVER US ROUTE 5 AND B&MRR, BRIDGE REPLACEMENT, N-19-060, I-91 OVER HOCKANUM ROAD AND IMPROVEMENTS TO I-91/INTERCHANGE 18	Qualitative	No assumed impact/negligible impact on emissions	0	
607773	WESTFIELD- IMPROVEMENTS & RELATED WORK ON ROUTE 20, COURT STEET & WESTERN AVENUE, LLOYDS HILL ROAD TO HIGH STREET/MILL STREET INTERSECTION (PHASE II)	Quantified	Quantified Decrease in Emissions from Complete Streets Project	-1,290	
608084	AMHERST- IMPROVEMENTS & RELATED WORK ON ROUTES 9 & 116, FROM UNIVERSITY DRIVE TO SOUTH PLEASANT STREET (0.8 MILES)	Quantified	Quantified Decrease in Emissions from Complete Streets Project	-3,109	
608782	SPRINGFIELD- INTERSECTION IMPROVEMENTS AT COTTAGE STREET, INDUSTRY AVENUE AND ROBBINS ROAD	Quantified	Quantified Decrease in Emissions from Traffic Operational Improvement	-41,123	Approved for CMAQ 2020
Pioneer Valley			Total GHG Increase (kg/year)	0	
			Total GHG Reduction (kg/year)	-45,876	
			Total GHG Difference (kg/year)	-45,876	
Southeastern I	Mass				
605888	TAUNTON- INTERCHANGE IMPROVEMENTS AT ROUTES 24 & 140, INCLUDING REPLACING T-01-045 AND T-01-046	Qualitative	Qualitative Decrease in Emissions	0	Anticipating CMAQ Eligibility, Analysis to be performed.
608267	RAYNHAM- RESURFACING AND RELATED WORK ON ROUTE 138	Quantified	Quantified Decrease in Emissions from Complete Streets Project	-2,094	
608481	SEEKONK- RESURFACING AND RELATED WORK ON ROUTE 44	Qualitative	No assumed impact/negligible impact on emissions	0	



					STIP: 2021 - 2025 (D
MassDot Project ID	MassDOT Project Description	GHG Analysis Type	GHG Impact Description	GHG CO2 Impact (kg/yr)	Additional Information
608536	NEW BEDFORD- INTERSECTION IMPROVEMENTS AND RELATED WORK AT ROCKDALE AVENUE AND ALLEN STREET	Quantified	Quantified Decrease in Emissions from Traffic Operational Improvement	-644,032	
608597	ATTLEBORO- STORMWATER IMPROVEMENTS ALONG INTERSTATE 95	Qualitative	No assumed impact/negligible impact on emissions	0	
608618	REHOBOTH- BRIDGE REPLACEMENT, R-04-004, REED STREET OVER PALMER RIVER	Qualitative	No assumed impact/negligible impact on emissions	0	
608619	FALL RIVER- BRIDGE REPLACEMENT, F-02-019, WEAVER STREET OVER MASSACHUSETTS COASTAL RAILROAD	Qualitative	No assumed impact/negligible impact on emissions	0	
Southeastern	Mass		Total GHG Increase (kg/year)	0	
			Total GHG Reduction (kg/year)	-646,126	
			Total GHG Difference (kg/year)	-646,126	
Statewide					
608210	FOXBOROUGH- PLAINVILLE- WRENTHAM- FRANKLIN- INTERSTATE MAINTENANCE & RELATED WORK ON I-495 NORTHBOUND		No assumed impact/negligible impact on emissions	0	
608551	DISTRICT 2- SYSTEMATIC BRIDGE MAINTENANCE AT VARIOUS LOCATIONS (2021)		No assumed impact/negligible impact on emissions	0	
608574	BURLINGTON TO TYNGSBOROUGH- GUIDE AND TRAFFIC SIGN REPLACEMENT ON A SECTION OF US 3		No assumed impact/negligible impact on emissions	0	
608590	DISTRICT 3- CLEAN AND PAINT STRUCTURAL STEEL BRIDGES ON I-190 AND I-290		No assumed impact/negligible impact on emissions	0	
608593	DISTRICT 5- SYSTEMATIC BRIDGE PRESERVATION ALONG THE I-195 CORRIDOR		No assumed impact/negligible impact on emissions	0	
608605	DISTRICT 4- ADA RETROFITS AT VARIOUS LOCATIONS		No assumed impact/negligible impact on emissions	0	
608606	DISTRICT 5- ADA RETROFITS AT VARIOUS LOCATIONS		No assumed impact/negligible impact on emissions	0	
608620	ANDOVER- TEWKSBURY- HIGHWAY LIGHTING SYSTEM REHABILITATION AND REPAIR AT THE INTERCHANGE OF INTERSTATE ROUTES 93 AND 495		No assumed impact/negligible impact on emissions	0	



					STIP: 2021 - 2025
MassDot Project ID	MassDOT Project Description	GHG Analysis Type	GHG Impact Description	GHG CO2 Impact (kg/yr)	Additional Information
609417	DISTRICT 4- DISTRICT 5- DISTRICT 6- INSTALLATION OF HORIZONTAL CURVE WARNING SIGNS, PAVEMENT MARKINGS, DELINEATORS & SURFACE TREATMENTS		No assumed impact/negligible impact on emissions	0	
609418	DISTRICT 1- DISTRICT 2- DISTRICT 3- INSTALLATION OF HORIZONTAL CURVE WARNING SIGNS, PAVEMENT MARKINGS, DELINEATORS & SURFACE TREATMENTS		No assumed impact/negligible impact on emissions	0	
610723	BOLTON- BOXBOROUGH- HARVARD- LITTLETON- PAVEMENT PRESERVATION ON I-495		No assumed impact/negligible impact on emissions	0	
610791	DISTRICT 6- ITS ROADWAY EQUIPMENT FOR HIGHWAY OPERATIONS		No assumed impact/negligible impact on emissions	0	
610792	DISTRICT 3- ITS ROADWAY EQUIPMENT FOR HIGHWAY OPERATIONS		No assumed impact/negligible impact on emissions	0	
S10685	Award Adjustments, change orders, etc. (FFY 2021)		No assumed impact/negligible impact on emissions	0	
S10690	State Planning and Research Work Program I (SPR I), Planning (FFY 2022)		No assumed impact/negligible impact on emissions	0	
S10691	State Planning and Research Work Program II (SPR II), Research (FFY 2022)		No assumed impact/negligible impact on emissions	0	
S10700	Metropolitan Planning (FFY 2022 UPWPs) - PL		No assumed impact/negligible impact on emissions	0	
S10701	Metropolitan Planning (FFY 2022 UPWPs) - SPR		No assumed impact/negligible impact on emissions	0	
S10711	STATEWIDE- COMPUTER HARDWARE AND SOFTWARE TO SUPPORT HIGHWAY OPERATIONS		No assumed impact/negligible impact on emissions	0	
S10724	Flex to Rail & Transit for Freight Plan Implementation (FFY 2021)		No assumed impact/negligible impact on emissions	0	
S10726	Recreational Trails (FFY 2021)		No assumed impact/negligible impact on emissions	0	
S10731	Railroad Grade Crossings (FFY 2021)		No assumed impact/negligible impact on emissions	0	
S10736	SRTS Education (FFY 2021)		No assumed impact/negligible impact on emissions	0	



					STIP: 2021 - 2025 (D)
MassDot Project ID	MassDOT Project Description	GHG Analysis Type	GHG Impact Description	GHG CO2 Impact (kg/yr)	Additional Information
S10741	Transit Grant Program (FFY 2021)		No assumed impact/negligible impact on emissions	0	
S10772	ABP GANS FFY 2021		No assumed impact/negligible impact on emissions	0	
Statewide			Total GHG Increase (kg/year)	0	
			Total GHG Reduction (kg/year)	0	
			Total GHG Difference (kg/year)	0	
	2021		Total GHG Increase (kg/year)	217,978	
			Total GHG Reduction (kg/year)	-3,911,595	
			Total GHG Difference (kg/year)	-3,693,617	



					STIP: 2021 - 2025 (D)
MassDot Project ID	MassDOT Project Description	GHG Analysis Type	GHG Impact Description	GHG CO2 Impact (kg/yr)	Additional Information
Federal Fiscal	Year 2022				
Berkshire Reg	ion				
608767	EGREMONT- RECONSTRUCTION AND RELATED WORK ON ROUTE 23/41, FROM CREAMERY ROAD TO NORTH UNDERMOUNTAIN ROAD	Qualitative	Qualitative Decrease in Emissions	0	
608768	PITTSFIELD- RESURFACING AND RELATED WORK ON MERRILL ROAD, INCLUDING CONSTRUCTION OF SHARED-USE PATH	Qualitative	Qualitative Decrease in Emissions	0	
608813	LANESBOROUGH- RESURFACING AND RELATED WORK ON ROUTE 7	Qualitative	Qualitative Decrease in Emissions	0	
608856	OTIS- BRIDGE REPLACEMENT, O-05-007, TANNERY ROAD OVER W. BRANCH OF FARMINGTON RIVER	Qualitative	No assumed impact/negligible impact on emissions	0	
608860	PITTSFIELD- BRIDGE REPLACEMENT, P-10-055, EAST NEW LENOX ROAD OVER SACKETT BROOK	Qualitative	No assumed impact/negligible impact on emissions	0	
609103	FLORIDA- NORTH ADAMS- RESURFACING AND RELATED WORK ON ROUTE 2	Qualitative	Qualitative Decrease in Emissions	0	
609162	WILLIAMSTOWN- SYSTEMATIC BRIDGE MAINTENANCE, W-37-013, ROUTE 7 (MOODY BRIDGE) OVER HOOSIC RIVER & PAN-AM RR	Qualitative	No assumed impact/negligible impact on emissions	0	
610546	NORTH ADAMS- BRAYTON ELEMENTARY SCHOOL IMPROVEMENTS (SRTS)	Qualitative	Qualitative Decrease in Emissions	0	
Berkshire Reg	ion		Total GHG Increase (kg/year)	0	
			Total GHG Reduction (kg/year)	0	
			Total GHG Difference (kg/year)	0	
Boston Region)				
602077	LYNN- RECONSTRUCTION ON ROUTE 129 (LYNNFIELD STREET), FROM GREAT WOODS ROAD TO WYOMA SQUARE	Quantified	Quantified Decrease in Emissions from Complete Streets Project	-12,761	
604173	BOSTON- BRIDGE REPLACEMENT, B-16-016, NORTH WASHINGTON STREET OVER THE BOSTON INNER HARBOR	Qualitative	No assumed impact/negligible impact on emissions	0	



					STIP: 2021 - 2025
MassDot Project ID	MassDOT Project Description	GHG Analysis Type	GHG Impact Description	GHG CO2 Impact (kg/yr)	Additional Information
604952	LYNN- SAUGUS- BRIDGE REPLACEMENT, L-18- 016=S-05-008, ROUTE 107 OVER THE SAUGUS RIVER (AKA - BELDEN G. BLY BRIDGE)	Qualitative	No assumed impact/negligible impact on emissions	0	
605857	NORWOOD- INTERSECTION IMPROVEMENTS @ ROUTE 1 & UNIVERSITY AVENUE/EVERETT STREET	Quantified	Quantified Decrease in Emissions from Traffic Operational Improvement	-1,092,131	
606130	NORWOOD- INTERSECTION IMPROVEMENTS @ ROUTE 1A & UPLAND ROAD/WASHINGTON STREET & PROSPECT STREET/FULTON STREET	Quantified	Quantified Decrease in Emissions from Traffic Operational Improvement	-72,964	
606226	BOSTON- RECONSTRUCTION OF RUTHERFORD AVENUE, FROM CITY SQUARE TO SULLIVAN SQUARE	Quantified	RTP project included in the statewide model	0	
606476	BOSTON- ROADWAY, CEILING & WALL RECONSTRUCTION, NEW JET FANS, AND OTHER CONTROL SYSTEMS IN SUMNER TUNNEL	Qualitative	No assumed impact/negligible impact on emissions	0	
607327	WILMINGTON- BRIDGE REPLACEMENT, W-38-002, ROUTE 38 (MAIN STREET) OVER THE B&M RAILROAD	Qualitative	No assumed impact/negligible impact on emissions	0	
607342	MILTON- INTERSECTION & SIGNAL IMPROVEMENTS @ ROUTE 28 (RANDOLPH AVENUE) & CHICKATAWBUT ROAD	Qualitative	Qualitative Decrease in Emissions	0	
607652	EVERETT- RECONSTRUCTION OF FERRY STREET, SOUTH FERRY STREET AND A PORTION OF ELM STREET	Quantified	Quantified Decrease in Emissions from Complete Streets Project	-435,976	
607759	BOSTON- INTERSECTION & SIGNAL IMPROVEMENTS AT THE VFW PARKWAY & SPRING STREET	Qualitative	Qualitative Decrease in Emissions	0	
607777	WATERTOWN- REHABILITATION OF MOUNT AUBURN STREET (ROUTE 16)	Quantified	Quantified Decrease in Emissions from Complete Streets Project	-536,769	
607977	HOPKINTON- WESTBOROUGH- RECONSTRUCTION OF I-90/I-495 INTERCHANGE	Quantified	RTP project included in the statewide model	0	
608078	CHELSEA- RECONSTRUCTION ON BROADWAY (ROUTE 107), FROM CITY HALL AVENUE TO THE REVERE C.L.	Quantified	Quantified Decrease in Emissions from Complete Streets Project	-93,278	
608164	SUDBURY- BIKE PATH CONSTRUCTION (BRUCE FREEMAN RAIL TRAIL)	Quantified	Quantified Decrease in Emissions from Bicycle and Pedestrian Infrastructure	-49,903	



					STIP: 2021 - 2025
MassDot Project ID	MassDOT Project Description	GHG Analysis Type	GHG Impact Description	GHG CO2 Impact (kg/yr)	Additional Information
608208	QUINCY- MILTON- BOSTON- INTERSTATE MAINTENANCE & RELATED WORK ON I-93	Qualitative	No assumed impact/negligible impact on emissions	0	
608229	ACTON- INTERSECTION & SIGNAL IMPROVEMENTS AT KELLEY'S CORNER, ROUTE 111 (MASSACHUSETTS AVENUE) AND ROUTE 27 (MAIN STREET)	Quantified	Quantified Decrease in Emissions from Complete Streets Project	-111,958	
608480	FOXBOROUGH- WALPOLE- RESURFACING AND RELATED WORK ON ROUTE 1	Qualitative	No assumed impact/negligible impact on emissions	0	
608495	CONCORD- LEXINGTON- LINCOLN- RESURFACING AND RELATED WORK ON ROUTE 2A	Qualitative	No assumed impact/negligible impact on emissions	0	
608599	CANTON- SHARON- FOXBOROUGH- NORWOOD- WALPOLE- STORMWATER IMPROVEMENTS ALONG ROUTE 1, ROUTE 1A & INTERSTATE 95	Qualitative	No assumed impact/negligible impact on emissions	0	
608818	DANVERS- RESURFACING AND RELATED WORK ON ROUTE 114	Qualitative	No assumed impact/negligible impact on emissions	0	
608865	STONEHAM- WINCHESTER- DECK REPLACEMENT, S-27-008=W-40-030 (2M5), MARBLE STREET OVER I- 93		No assumed impact/negligible impact on emissions	0	
608866	NEWTON- WESTON- STEEL SUPERSTRUCTURE CLEANING (FULL REMOVAL) AND PAINTING OF 3 BRIDGES: N-12-051, W-29-011 & W-29-028	Qualitative	No assumed impact/negligible impact on emissions	0	
608887	BELLINGHAM- REHABILITATION AND RELATED WORK ON ROUTE 126, FROM DOUGLAS DRIVE TO ROUTE 140	Quantified	Quantified Decrease in Emissions from Complete Streets Project	-24,363	
608929	WILMINGTON- BRIDGE REPLACEMENT, W-38-003, BUTTERS ROW OVER MBTA	Qualitative	No assumed impact/negligible impact on emissions	0	
608943	BOSTON- NEPONSET RIVER GREENWAY (PHASE 3)	Quantified	Quantified Decrease in Emissions from Bicycle and Pedestrian Infrastructure	-239,055	
609060	LYNNFIELD- PEABODY- DANVERS- GUIDE AND TRAFFIC SIGN REPLACEMENT ON I-95/128 (TASK 'A' INTERCHANGE)	Qualitative	No assumed impact/negligible impact on emissions	0	



STIP: 2021 - 2025 (D)

					STIP: 2021 - 2025 (D)
MassDot Project ID	MassDOT Project Description	GHG Analysis Type	GHG Impact Description	GHG CO2 Impact (kg/yr)	Additional Information
609066	NEWTON- WESTON- MULTI-USE TRAIL CONNECTION, FROM RECREATION ROAD TO UPPER CHARLES RIVER GREENWAY INCLUDING RECONSTRUCTION OF PED BRIDGE N-12-078=W-29- 062	Quantified	Quantified Decrease in Emissions from Bicycle and Pedestrian Infrastructure	-378	
609090	BOSTON- MILTON- QUINCY- HIGHWAY LIGHTING SYSTEM REPLACEMENT ON I-93, FROM NEPONSET AVENUE TO THE BRAINTREE SPLIT	Qualitative	No assumed impact/negligible impact on emissions	0	
S10782	COMMUNITY CONNECTIONS PROGRAM	Qualitative	No assumed impact/negligible impact on emissions	0	Not applicable; see individual projects
Boston Region			Total GHG Increase (kg/year)	0	
			Total GHG Reduction (kg/year)	-2,669,536	
			Total GHG Difference (kg/year)	-2,669,536	
Cape Cod					
607319	MASHPEE- CORRIDOR IMPROVEMENTS & RELATED WORK ON NATHAN ELLIS HIGHWAY (ROUTE 151), FROM MASHPEE ROTARY TO FALMOUTH T.L.	Quantified	Quantified Decrease in Emissions from Bicycle and Pedestrian Infrastructure	-11,670	AC Project programmed for 2021, 2022, 2023
608422	SANDWICH- CONSTRUCTION OF SHARED USE PATH ALONG SERVICE ROAD FROM ROUTE 130 TO CHASE ROAD	Quantified	Quantified Decrease in Emissions from Bicycle and Pedestrian Infrastructure	-45,215	
608568	YARMOUTH- IMPROVEMENTS AT MAIN STREET (ROUTE 28) AT NORTH MAIN STREET AT OLD MAIN STREET	Qualitative	Qualitative Decrease in Emissions	0	Assumed Nominal Decrease in Emissions from Sidewalk and Bicycle Infrastructure
608617	HARWICH- BRIDGE REPLACEMENT, H-10-019, AZALEA DRIVE OVER HERRING RIVER	Qualitative	No assumed impact/negligible impact on emissions	0	
608666	ORLEANS- INTERSECTION IMPROVEMENTS AT ROUTE 28 (SOUTH ORLEANS ROAD), ROUTE 39 (HARWICH ROAD) AND QUANSET ROAD	Quantified	Quantified Decrease in Emissions from Traffic Operational Improvement	-9,640	
609067	BARNSTABLE- CONSTRUCTION OF A SHARED USE PATH ALONG BEARSES WAY, FROM ROUTE 28 TO PITCHERS WAY	Quantified	Quantified Decrease in Emissions from Bicycle and Pedestrian Infrastructure	-1,518	
Cape Cod			Total GHG Increase (kg/year)	0	
			Total GHG Reduction (kg/year)	-68,043	



					STIP: 2021 - 2025 (D)
MassDot Project ID	MassDOT Project Description	GHG Analysis Type	GHG Impact Description	GHG CO2 Impact (kg/yr)	Additional Information
			Total GHG Difference (kg/year)	-68,043	
Central Mass					
602659	CHARLTON- OXFORD- RECONSTRUCTION ON ROUTE 20, FROM RICHARDSON'S CORNER EASTERLY TO ROUTE 12, INCLUDES REHAB OF C-06 -023 & REPLACEMENT OF O-06-002	Quantified	Quantified Decrease in Emissions from Traffic Operational Improvement	-677,729	Project is AC'd between 2022 and 2024.
605377	MILLBURY- RECONSTRUCTION ON MCCRACKEN ROAD & GREENWOOD STREET, INCLUDES REHAB OF M-22-058, MCCRACKEN ROAD OVER ACCESS ROAD	Quantified	Quantified Decrease in Emissions from Traffic Operational Improvement	-6,925	
608432	RUTLAND- RECONSTRUCTION OF ROUTE 56 (POMMOGUSSETT ROAD)	Quantified	Quantified Decrease in Emissions from Bicycle and Pedestrian Infrastructure	-118	
608491	MENDON- RESURFACING AND RELATED WORK ON ROUTE 16	Qualitative	Qualitative Decrease in Emissions	0	
608815	HOLDEN- RESURFACING AND RELATED WORK ON ROUTE 122A	Qualitative	Qualitative Decrease in Emissions	0	
608907	UXBRIDGE- SUPERSTRUCTURE REPLACEMENT, U- 02-052, ROUTE 146 RAMP OVER EMVERSON BROOK	Qualitative	No assumed impact/negligible impact on emissions	0	
Central Mass			Total GHG Increase (kg/year)	0	
			Total GHG Reduction (kg/year)	-684,772	
			Total GHG Difference (kg/year)	-684,772	
Franklin Regior	ı				
606463	BUCKLAND- RECONSTRUCTION & MINOR WIDENING ON CONWAY STREET, SUMMER STREET, SOUTH STREET & CONWAY ROAD	Qualitative	No assumed impact/negligible impact on emissions	0	Construction. Total project cost \$7,868,506. A/C over 2 years. TEC score 9.1.
608858	CHARLEMONT- BRIDGE REPLACEMENT, C-05-042, EAST OXBOW ROAD OVER OXBOW BROOK	Qualitative	No assumed impact/negligible impact on emissions	0	
Franklin Regior	۱		Total GHG Increase (kg/year)	0	
			Total GHG Reduction (kg/year)	0	
			Total GHG Difference (kg/year)	0	



					STIP: 2021 - 2025 (D)
MassDot Project ID	MassDOT Project Description	GHG Analysis Type	GHG Impact Description	GHG CO2 Impact (kg/yr)	Additional Information
Martha's Viney	vard				
608142	OAK BLUFFS- CONSTRUCTION OF A SHARED USE PATH ALONG BEACH ROAD, FROM THE LAGOON POND BRIDGE NORTHERLY TO THE EASTVILLE AVENUE/COUNTY ROAD INTERSECTION	Qualitative	Qualitative Decrease in Emissions	0	GHG Qualitative Decrease reported in FFY 2022
Martha's Viney	/ard		Total GHG Increase (kg/year)	0	
			Total GHG Reduction (kg/year)	0	
			Total GHG Difference (kg/year)	0	
Merrimack Val	ley				
605306	HAVERHILL- BRIDGE REPLACEMENT, H-12-039, I-495 (NB & SB) OVER MERRIMACK RIVER	Qualitative	No assumed impact/negligible impact on emissions	0	
607541	GEORGETOWN- BOXFORD- BORDER TO BOSTON TRAIL, FROM GEORGETOWN ROAD TO WEST MAIN STREET (ROUTE 97)	Quantified	Quantified Decrease in Emissions from Bicycle and Pedestrian Infrastructure	-2,667	
608494	NEWBURY- NEWBURYPORT- SALISBURY- RESURFACING AND RELATED WORK ON ROUTE 1	Qualitative	Qualitative Decrease in Emissions	0	
609509	LAWRENCE- INTERSECTION IMPROVEMENTS AT MERRIMACK STREET AND SOUTH BROADWAY (ROUTE 28)	Quantified	Quantified Decrease in Emissions from Traffic Operational Improvement	-52,372	
610658	METHUEN- INTERSECTION IMPROVEMENTS AT RIVERSIDE DRIVE AND BURNHAM ROAD	Quantified	Quantified Decrease in Emissions from Traffic Operational Improvement	-333,725	
Merrimack Val	ley		Total GHG Increase (kg/year)	0	
			Total GHG Reduction (kg/year)	-388,764	
			Total GHG Difference (kg/year)	-388,764	
Montachusett					
605296	FITCHBURG- BRIDGE PRESERVATION, F-04-011, CIRCLE STREET OVER NORTH NASHUA RIVER	Qualitative	No assumed impact/negligible impact on emissions	0	
608779	LANCASTER- INTERSECTION IMPROVEMENTS ON ROUTE 117/ROUTE 70 AT LUNENBURG ROAD AND ROUTE 117/ROUTE 70 AT MAIN STREET	Quantified	Quantified Decrease in Emissions from Traffic Operational Improvement	-658,914	



					STIP: 2021 - 2025 (D)
MassDot Project ID	MassDOT Project Description	GHG Analysis Type	GHG Impact Description	GHG CO2 Impact (kg/yr)	Additional Information
608793	HUBBARDSTON- HIGHWAY RECONSTRUCTION OF ROUTE 68 (MAIN STREET), FROM 1,000 FT NORTH OF WILLIAMSVILLE ROAD TO ELM STREET	Qualitative	Qualitative Decrease in Emissions	0	
608850	PETERSHAM- BRIDGE REPLACEMENT, P-08-002, GLEN VALLEY ROAD OVER EAST BRANCH OF SWIFT RIVER	Qualitative	No assumed impact/negligible impact on emissions	0	
609314	ASHBY- INTERSECTION IMPROVEMENTS AT GREENVILLE ROAD (ROUTE 31) AND TURNPIKE ROAD	Qualitative	Qualitative Decrease in Emissions	0	
609529	LEOMINSTER- VISCOLOID AVENUE IMPROVEMENTS (SRTS)	Qualitative	Qualitative Decrease in Emissions	0	
610672	GARDNER- ELM STREET RESURFACING AND SIDEWALK IMPROVEMENTS - SRTS	Qualitative	Qualitative Decrease in Emissions	0	
Montachusett			Total GHG Increase (kg/year)	0	
			Total GHG Reduction (kg/year)	-658,914	
			Total GHG Difference (kg/year)	-658,914	
Northern Middl	esex				
605178	BILLERICA- REHABILITATION ON BOSTON ROAD (ROUTE 3A) FROM BILLERICA TOWN CENTER TO FLOYD STREET		Quantified Decrease in Emissions from Bicycle and Pedestrian Infrastructure	-2,870	Eligible activities are from construction of sidewalk and off road multi purpose path.
607885	LOWELL- PEDESTRIAN WALKWAY & BICYCLE CONNECTION AT PAWTUCKET FALLS OVERLOOK, FROM VANDENBERG ESPLANADE TO SCHOOL STREET	Quantified	Quantified Decrease in Emissions from Bicycle and Pedestrian Infrastructure	-4,669	Decrease from Installation of multi use path
608350	DRACUT- IMPROVEMENTS ON NASHUA ROAD	Qualitative	Qualitative Decrease in Emissions	0	
608830	WESTFORD- BRIDGE REHABILITATION BEAVER BROOK ROAD OVER BEAVER BROOK (W-26-014)	Qualitative	No assumed impact/negligible impact on emissions	0	
608861	WESTFORD- BRIDGE REPLACEMENT, W-26-002, STONY BROOK ROAD OVER THE STONY BROOK	Qualitative	No assumed impact/negligible impact on emissions	0	
Northern Middl	esex		Total GHG Increase (kg/year)	0	
			Total GHG Reduction (kg/year)	-7,539	
			Total GHG Difference (kg/year)	-7,539	



					STIP: 2021 - 2025 (D)
MassDot Project ID	MassDOT Project Description	GHG Analysis Type	GHG Impact Description	GHG CO2 Impact (kg/yr)	Additional Information
Old Colony					
600380	PEMBROKE- REHABILITATION OF ROUTE 36 (CENTER STREET) FROM ROUTE 27 TO ROUTE 14	Quantified	Quantified Decrease in Emissions from Complete Streets Project	-155,420	
608496	AVON- STOUGHTON- RESURFACING AND RELATED WORK ON ROUTE 24	Qualitative	Qualitative Decrease in Emissions	0	
609410	BROCKTON- INTERSECTION IMPROVEMENTS AND RELATED WORK AT CENTRE STREET (ROUTE 123), CARY STREET AND LYMAN STREET	Quantified	Quantified Decrease in Emissions from Traffic Operational Improvement	-220,765	
Old Colony			Total GHG Increase (kg/year)	0	
			Total GHG Reduction (kg/year)	-376,185	
			Total GHG Difference (kg/year)	-376,185	
Pioneer Valley	/				
605032	HADLEY- RECONSTRUCTION ON ROUTE 9, FROM MIDDLE STREET TO MAPLE/SOUTH MAPLE STREET	Quantified	Quantified Decrease in Emissions from Complete Streets Project	-354	Construction / (YOE \$25,553,642) Project A/C over 2 years FFY 2021 \$8,793,026, FFY 2022 \$16,760,616 /61 TEC / 75% / STBG
606450	HOLYOKE- TRAFFIC SIGNAL UPGRADES AT 15 INTERSECTIONS ALONG HIGH & MAPLE STREETS	Quantified	Quantified Decrease in Emissions from Complete Streets Project	-12,567	
606552	NORTHAMPTON– BRIDGE REPLACEMENT, N-19-059, I-91 OVER US ROUTE 5 AND B&MRR, BRIDGE REPLACEMENT, N-19-060, I-91 OVER HOCKANUM ROAD AND IMPROVEMENTS TO I-91/INTERCHANGE 18	Qualitative	No assumed impact/negligible impact on emissions	0	
608157	SPRINGFIELD- MCKNIGHT COMMUNITY TRAIL CONSTRUCTION, FROM ARMORY STREET TO HAYDEN AVENUE (1.5 MILES)	Quantified	Quantified Decrease in Emissions from Bicycle and Pedestrian Infrastructure	-45,830	
608374	WEST SPRINGFIELD- RECONSTRUCTION OF MEMORIAL AVENUE (ROUTE 147), FROM COLONY ROAD TO THE MEMORIAL AVENUE ROTARY (1.4 MILES)	Quantified	Quantified Decrease in Emissions from Complete Streets Project	-8,434	Construction / (YOE \$24,924,840) 3 years of AC funding FFY 2022 \$1,751,036 FFY2023 \$19,500,238 FFY2024 \$3,673,566 / 70 TEC / 25% / STBG 75% due May



					STIP: 2021 - 2025
MassDot Project ID	MassDOT Project Description	GHG Analysis Type	GHG Impact Description	GHG CO2 Impact (kg/yr)	Additional Information
608466	GRANBY- RESURFACING AND RELATED WORK ON ROUTE 202 FROM KENDALL STREET TO SCHOOL STREET	Qualitative	Qualitative Decrease in Emissions	0	
08473	SOUTH HADLEY- RESURFACING AND RELATED WORK ON ROUTE 116	Qualitative	Qualitative Decrease in Emissions	0	
08487	WESTFIELD- RESURFACING AND RELATED WORK ON ROUTE 10 AND 202	Qualitative	Qualitative Decrease in Emissions	0	
08577	EASTHAMPTON- IMPROVEMENTS AND RELATED WORK ON UNION STREET (ROUTE 141) FROM PAYSON AVENUE TO HIGH STREET (0.36 MILES)	Quantified	Quantified Decrease in Emissions from Complete Streets Project	-3,170	
08719	AMHERST- BELCHERTOWN- NORWOTTUCK RAIL TRAIL RESURFACING, FROM STATION ROAD IN AMHERST TO WARREN WRIGHT ROAD IN BELCHERTOWN (1.5 MILES)	Qualitative	Qualitative Decrease in Emissions	0	To be Quantified in future TIP
09515	NORTHAMPTON- BRIDGE STREET ELEMENTARY SCHOOL IMPROVEMENTS (SRTS)	Qualitative	Qualitative Decrease in Emissions	0	
10652	AGAWAM- ROBINSON PARK ELEMENTARY SCHOOL IMPROVEMENTS (SRTS)	Qualitative	Qualitative Decrease in Emissions	0	
ioneer Valley			Total GHG Increase (kg/year)	0	
			Total GHG Reduction (kg/year)	-70,355	
			Total GHG Difference (kg/year)	-70,355	
Southeastern I	Mass				
605888	TAUNTON- INTERCHANGE IMPROVEMENTS AT ROUTES 24 & 140, INCLUDING REPLACING T-01-045 AND T-01-046	Qualitative	Qualitative Decrease in Emissions	0	Anticipating CMAQ Eligibility, Analysis to be performed.
06024	TAUNTON- RECONSTRUCTION OF ROUTE 44 (DEAN STREET), FROM ARLINGTON STREET TO ROUTE 104 (SOUTH MAIN STREET)	Quantified	Quantified Decrease in Emissions from Traffic Operational Improvement	-1,198,152	
07339	ATTLEBORO– INTERSECTION IMPROVEMENTS AT ROUTE 1 (WASHINGTON STREET)/ROUTE 1A (NEWPORT AVENUE) AND ROUTE 123 (HIGHLAND AVENUE)	Quantified	Quantified Decrease in Emissions from Traffic Operational Improvement	-21,350	



					STIP: 2021 - 2025 (I
MassDot Project ID	MassDOT Project Description	GHG Analysis Type	GHG Impact Description	GHG CO2 Impact (kg/yr)	Additional Information
607822	NORTON- MANSFIELD- RAIL TRAIL EXTENSION (WORLD WAR II VETERANS TRAIL)	Quantified	Quantified Decrease in Emissions from Bicycle and Pedestrian Infrastructure	-174,827	
608049	FALL RIVER- CORRIDOR IMPROVEMENTS ON ROUTE 79/DAVOL STREET	Qualitative	Qualitative Increase in Emissions	0	Analysis to be performed.
608230	REHOBOTH- INTERSECTION IMPROVEMENTS & RELATED WORK AT WINTHROP STREET (ROUTE 44) AND ANAWAN STREET (ROUTE 118)	Quantified	Quantified Decrease in Emissions from Traffic Operational Improvement	-25,402	
608563	SWANSEA- IMPROVEMENTS ON ROUTE 6 (GRAND ARMY OF THE REPUBLIC HIGHWAY) AT GARDNERS NECK ROAD	Qualitative	Qualitative Decrease in Emissions	0	Anticipating CMAQ Eligibility, Analysis to be performed.
608740	WESTPORT- GUARDRAIL INSTALLATION ON I-195	Qualitative	No assumed impact/negligible impact on emissions	0	
609201	NEW BEDFORD- INTERSECTION IMPROVEMENTS ON ACUSHNET AVENUE AT PECKHAM ROAD/SASSAQUIN AVENUE	Qualitative	Qualitative Decrease in Emissions	0	Anticipating CMAQ Eligibility, Analysis to be performed.
Southeastern	Mass		Total GHG Increase (kg/year)	0	
			Total GHG Reduction (kg/year)	-1,419,731	
			Total GHG Difference (kg/year)	-1,419,731	
Statewide					
608837	DISTRICT 2- SYSTEMATIC BRIDGE MAINTENANCE AT VARIOUS LOCATIONS (2022)		No assumed impact/negligible impact on emissions	0	
608839	STATEWIDE- INTELLIGENT TRANSPORTATION SYSTEMS (2022)		No assumed impact/negligible impact on emissions	0	
608863	DISTRICT 5- SYSTEMATIC BRIDGE PRESERVATION ALONG THE ROUTE 24 CORRIDOR		No assumed impact/negligible impact on emissions	0	
609056	HOLLAND TO STURBRIDGE- GUIDE AND TRAFFIC SIGN REPLACEMENT ON INTERSTATE 84		No assumed impact/negligible impact on emissions	0	
610793	STATEWIDE- SYSTEMIC COUNTERMEASURES FOR SHSP IMPLEMENTATION (INTERSECTION IMPROVEMENTS)		No assumed impact/negligible impact on emissions	0	
S10686	Award Adjustments, change orders, etc. (FFY 2022)		No assumed impact/negligible impact on emissions	0	



STIP: 2021 - 2025 (D)

					STIP: 2021 - 2025 (D)
MassDot Project ID	MassDOT Project Description	GHG Analysis Type	GHG Impact Description	GHG CO2 Impact (kg/yr)	Additional Information
S10692	State Planning and Research Work Program I (SPR I), Planning (FFY 2023)		No assumed impact/negligible impact on emissions	0	
S10693	State Planning and Research Work Program II (SPR II), Research (FFY 2023)		No assumed impact/negligible impact on emissions	0	
S10702	Metropolitan Planning (FFY 2023 UPWPs) - PL		No assumed impact/negligible impact on emissions	0	
S10703	Metropolitan Planning (FFY 2023 UPWPs) - SPR		No assumed impact/negligible impact on emissions	0	
S10725	Flex to Rail & Transit for Freight Plan Implementation (FFY 2022)		No assumed impact/negligible impact on emissions	0	
S10727	Recreational Trails (FFY 2022)		No assumed impact/negligible impact on emissions	0	
S10732	Railroad Grade Crossings (FFY 2022)		No assumed impact/negligible impact on emissions	0	
S10737	SRTS Education (FFY 2022)		No assumed impact/negligible impact on emissions	0	
S10742	Transit Grant Program (FFY 2022)		No assumed impact/negligible impact on emissions	0	
S10761	Bridge Inspection 2022		No assumed impact/negligible impact on emissions	0	
S10763	Tunnel Inspection 2022		No assumed impact/negligible impact on emissions	0	
S10773	ABP GANS FFY 2022		No assumed impact/negligible impact on emissions	0	
Statewide			Total GHG Increase (kg/year)	0	
			Total GHG Reduction (kg/year)	0	
			Total GHG Difference (kg/year)	0	
	2022	2	Total GHG Increase (kg/year)	0	
			Total GHG Reduction (kg/year)	-6,343,839	
			Total GHG Difference (kg/year)	-6,343,839	



					STIP: 2021 - 2025 (D)
MassDot Project ID	MassDOT Project Description	GHG Analysis Type	GHG Impact Description	GHG CO2 Impact (kg/yr)	Additional Information
Federal Fiscal	Year 2023				
Berkshire Reg	jion				
605843	NORTH ADAMS- BRIDGE REPLACEMENT, N-14-016, ROUTE 2 OVER THE HOOSIC RIVER	Qualitative	No assumed impact/negligible impact on emissions	0	
606233	PITTSFIELD- INTERSECTION & SIGNAL IMPROVEMENTS AT FIRST STREET & NORTH STREET (NEAR BERKSHIRE MEDICAL CENTER)	Qualitative	Qualitative Decrease in Emissions	0	
608857	CHESHIRE- BRIDGE REPLACEMENT, C-10-002, SAND MILL ROAD OVER DRY BROOK	Qualitative	No assumed impact/negligible impact on emissions	0	
609072	WILLIAMSTOWN- BRIDGE REPLACEMENT, W-37-010, MAIN STREET OVER HEMLOCK BROOK	Qualitative	No assumed impact/negligible impact on emissions	0	
609074	MONTEREY- BRIDGE REPLACEMENT, M-29-001, CURTIS ROAD OVER KONKAPOT RIVER	Qualitative	No assumed impact/negligible impact on emissions	0	
609078	NEW MARLBOROUGH- BRIDGE REPLACEMENT, N-08 -020, KEYES HILL ROAD OVER UMPACHENE RIVER	Qualitative	No assumed impact/negligible impact on emissions	0	
Berkshire Reg	jion		Total GHG Increase (kg/year)	0	
			Total GHG Reduction (kg/year)	0	
			Total GHG Difference (kg/year)	0	
Boston Region	n				
604952	LYNN- SAUGUS- BRIDGE REPLACEMENT, L-18- 016=S-05-008, ROUTE 107 OVER THE SAUGUS RIVER (AKA - BELDEN G. BLY BRIDGE)	Qualitative	No assumed impact/negligible impact on emissions	0	
606226	BOSTON- RECONSTRUCTION OF RUTHERFORD AVENUE, FROM CITY SQUARE TO SULLIVAN SQUARE	Quantified	RTP project included in the statewide model	0	
606453	BOSTON- IMPROVEMENTS ON BOYLSTON STREET, FROM INTERSECTION OF BROOKLINE AVENUE & PARK DRIVE TO IPSWICH STREET	Quantified	Quantified Decrease in Emissions from Complete Streets Project	-1,920,790	
606476	BOSTON- ROADWAY, CEILING & WALL RECONSTRUCTION, NEW JET FANS, AND OTHER CONTROL SYSTEMS IN SUMNER TUNNEL	Qualitative	No assumed impact/negligible impact on emissions	0	
606902	BOSTON- BRIDGE RECONSTRUCTION/REHAB, B-16- 181, WEST ROXBURY PARKWAY OVER MBTA	Qualitative	No assumed impact/negligible impact on emissions	0	



					STIP: 2021 - 2025
607244	WINTHROP- RECONSTRUCTION & RELATED WORK ALONG WINTHROP STREET & REVERE STREET CORRIDOR	Quantified	Quantified Decrease in Emissions from Complete Streets Project	-252,816	
607738	BEDFORD- MINUTEMAN BIKEWAY EXTENSION, FROM LOOMIS STREET TO THE CONCORD T.L.	Quantified	Quantified Decrease in Emissions from Bicycle and Pedestrian Infrastructure	-21,098	
607777	WATERTOWN- REHABILITATION OF MOUNT AUBURN STREET (ROUTE 16)	Quantified	Quantified Decrease in Emissions from Complete Streets Project	-536,769	
607899	DEDHAM- PEDESTRIAN IMPROVEMENTS ALONG BUSSEY STREET, INCLUDING SUPERSTRUCTURE REPLACEMENT, D-05-010, BUSSEY STREET OVER MOTHER BROOK	Quantified	Quantified Decrease in Emissions from Bicycle and Pedestrian Infrastructure	-3,331	
607977	HOPKINTON- WESTBOROUGH- RECONSTRUCTION OF I-90/I-495 INTERCHANGE	Quantified	RTP project included in the statewide model	0	
608197	BOSTON- BRIDGE REHABILITATION, B-16-107, CANTERBURY STREET OVER AMTRAK RAILROAD	Qualitative	No assumed impact/negligible impact on emissions	0	
608348	BEVERLY- RECONSTRUCTION OF BRIDGE STREET	Quantified	Quantified Decrease in Emissions from Complete Streets Project	-387,153	
608498	HINGHAM- WEYMOUTH- BRAINTREE- RESURFACING AND RELATED WORK ON ROUTE 53	Qualitative	No assumed impact/negligible impact on emissions	0	
608562	SOMERVILLE- SIGNAL AND INTERSECTION IMPROVEMENT ON I-93 AT MYSTIC AVENUE AND MCGRATH HIGHWAY (TOP 200 CRASH LOCATION)	Qualitative	No assumed impact/negligible impact on emissions	0	Awaiting additional information from project proponent.
608609	NEWTON- WESTWOOD- STEEL SUPERSTRUCTURE CLEANING (FULL REMOVAL) AND PAINTING OF 2 BRIDGES: N-12-056 & W-31-006	Qualitative	No assumed impact/negligible impact on emissions	0	
608707	QUINCY- RECONSTRUCTION OF SEA STREET	Quantified	Quantified Increase in Emissions	30,437	
608889	FRAMINGHAM- TRAFFIC SIGNAL INSTALLATION AT EDGELL ROAD AT CENTRAL STREET	Quantified	Quantified Decrease in Emissions from Complete Streets Project	-233,257	
608933	PEABODY- REHABILITATION OF CENTRAL STREET	Quantified	Quantified Decrease in Emissions from Complete Streets Project	-150,913	
609053	CANTON- DEDHAM- NORWOOD- HIGHWAY LIGHTING IMPROVEMENTS AT I-93 & I-95/128	Qualitative	No assumed impact/negligible impact on emissions	0	
609530	MEDWAY- HOLLISTON STREET AND CASSIDY LANE IMPROVEMENTS (SRTS)	Qualitative	Qualitative Decrease in Emissions	0	
S10782	COMMUNITY CONNECTIONS PROGRAM	Qualitative	No assumed impact/negligible impact on emissions	0	Not applicable; see individual projects



					STIP: 2021 - 2025 (D)
MassDot Project ID	MassDOT Project Description	GHG Analysis Type	GHG Impact Description	GHG CO2 Impact (kg/yr)	Additional Information
Boston Region			Total GHG Increase (kg/year)	30,437	
			Total GHG Reduction (kg/year)	-3,506,127	
			Total GHG Difference (kg/year)	-3,475,690	
Cape Cod					
607319	MASHPEE- CORRIDOR IMPROVEMENTS & RELATED WORK ON NATHAN ELLIS HIGHWAY (ROUTE 151), FROM MASHPEE ROTARY TO FALMOUTH T.L.	Quantified	Quantified Decrease in Emissions from Bicycle and Pedestrian Infrastructure	-11,670	AC Project programmed for 2021, 2022, 2023
607397	WELLFLEET- INTERSECTION IMPROVEMENTS & RELATED WORK AT ROUTE 6 & MAIN STREET	Qualitative	Qualitative Decrease in Emissions	0	Assumed Nominal Decrease in Emissions from Sidewalk and Bicycle Infrastructure
607398	YARMOUTH- BARNSTABLE- CAPE COD RAIL TRAIL EXTENSION, INCLUDES NEW BRIDGE OVER WILLOW STREET & RAILROAD (PHASE III)	Quantified	Quantified Decrease in Emissions from Bicycle and Pedestrian Infrastructure	-48,220	
608264	YARMOUTH- RESURFACING AND RELATED WORK ON ROUTE 28	Qualitative	Qualitative Decrease in Emissions	0	Assumed Nominal Decrease in Emissions from Sidewalk and Bicycle Infrastructure
609098	WELLFLEET- PAVEMENT PRESERVATION AND RELATED WORK ON ROUTE 6	Qualitative	Qualitative Decrease in Emissions	0	Assumed Nominal Decrease in Emissions from Sidewalk and Bicycle Infrastructure
Cape Cod			Total GHG Increase (kg/year)	0	
			Total GHG Reduction (kg/year)	-59,890	
			Total GHG Difference (kg/year)	-59,890	
Central Mass					
602659	CHARLTON- OXFORD- RECONSTRUCTION ON ROUTE 20, FROM RICHARDSON'S CORNER EASTERLY TO ROUTE 12, INCLUDES REHAB OF C-06 -023 & REPLACEMENT OF O-06-002	Quantified	Quantified Decrease in Emissions from Traffic Operational Improvement	-677,729	Project is AC'd between 2022 and 2024.
605035	NEW BRAINTREE- RECONSTRUCTION & IMPROVEMENTS ON RAVINE ROAD AND HARDWICK ROAD FROM HARDWICK T.L. TO ROUTE 67 (BARRE RD) (2.6 MILES)	Qualitative	No assumed impact/negligible impact on emissions	0	



					STIP: 2021 - 2025 (D)
MassDot Project ID	MassDOT Project Description	GHG Analysis Type	GHG Impact Description	GHG CO2 Impact (kg/yr)	Additional Information
608171	UXBRIDGE- RECONSTRUCTION OF ROUTE 122 (SOUTH MAIN STREET), FROM SUSAN PARKWAY TO ROUTE 16	Quantified	Quantified Decrease in Emissions from Bicycle and Pedestrian Infrastructure	-489	
608490	UPTON- RESURFACING AND RELATED WORK ON ROUTE 140	Qualitative	Qualitative Decrease in Emissions	0	
608814	SPENCER- EAST BROOKFIELD- RESURFACING AND RELATED WORK ON ROUTE 9	Qualitative	Qualitative Decrease in Emissions	0	
608873	SPENCER- ROADWAY REHABILITATION OF MEADOW ROAD	Quantified	Quantified Decrease in Emissions from Bicycle and Pedestrian Infrastructure	-2,312	
609179	SPENCER- BRIDGE REPLACEMENT, S-23-012, NORTH SPENCER ROAD (ROUTE 31) OVER THE SEVEN MILE RIVER	Qualitative	No assumed impact/negligible impact on emissions	0	
609185	WORCESTER- BRIDGE RECONSTRUCTION OF W-44- 083, HARRISION STREET OVER I-290 & W-44-093, LAUREL STREET OVER I-290	Qualitative	No assumed impact/negligible impact on emissions	0	
Central Mass			Total GHG Increase (kg/year)	0	
			Total GHG Reduction (kg/year)	-680,530	
			Total GHG Difference (kg/year)	-680,530	
Franklin Regio	n				
608414	GREENFIELD- INTERSECTION IMPROVEMENTS AT TWO LOCATIONS, ROUTE 2 AND COLRAIN ROAD & ROUTE 2 AND BIG Y ENTRANCE	Qualitative	Qualitative Decrease in Emissions	0	Assumed decrease in emissions due to traffic signal improvements Will be quantified when more information is made available
608634	DEERFIELD- BRIDGE PRESERVATION D-06-001, UPPER ROAD OVER DEERFIELD RIVER	Qualitative	No assumed impact/negligible impact on emissions	0	
608649	COLRAIN- BRIDGE DECK PRESERVATION, C-18-010 & C-18-012, ROUTE 112 OVER THE NORTH RIVER	Qualitative	No assumed impact/negligible impact on emissions	0	
609082	CONWAY- BRIDGE REPLACEMENT, C-20-004, NORTH POLAND ROAD OVER POLAND BROOK	Qualitative	No assumed impact/negligible impact on emissions	0	
Franklin Regio	n		Total GHG Increase (kg/year)	0	
			Total GHG Reduction (kg/year)	0	



					STIP: 2021 - 2025 (D
MassDot Project ID	MassDOT Project Description	GHG Analysis Type	GHG Impact Description	GHG CO2 Impact (kg/yr)	Additional Information
			Total GHG Difference (kg/year)	0	
Merrimack Va	lley				
602202	SALISBURY- RECONSTRUCTION OF ROUTE 1 (LAFAYETTE ROAD)	Qualitative	Qualitative Decrease in Emissions	0	
605306	HAVERHILL- BRIDGE REPLACEMENT, H-12-039, I-495 (NB & SB) OVER MERRIMACK RIVER	Qualitative	No assumed impact/negligible impact on emissions	0	
608095	NORTH ANDOVER- CORRIDOR IMPROVEMENTS ON ROUTE 114, BETWEEN ROUTE 125 (ANDOVER STREET) & STOP & SHOP DRIVEWAY	Qualitative	RTP project included in the statewide model	0	
608930	LAWRENCE- LAWRENCE MANCHESTER RAIL CORRIDOR (LMRC) RAIL TRAIL	Quantified	Quantified Decrease in Emissions from Bicycle and Pedestrian Infrastructure	-175,927	
609466	HAVERHILL- BRIDGE REPLACEMENT, H-12-040, I-495 (NB & SB) OVER MERRIMACK RIVER	Qualitative	No assumed impact/negligible impact on emissions	0	
Merrimack Va	lley		Total GHG Increase (kg/year)	0	
			Total GHG Reduction (kg/year)	-175,927	
			Total GHG Difference (kg/year)	-175,927	
Montachusett					
604499	LEOMINSTER- RECONSTRUCTION/ REHABILITATION ON ROUTE 12 (CENTRAL STREET), INCLUDING REHABILITATION OF L-08-022	Quantified	Quantified Decrease in Emissions from Bicycle and Pedestrian Infrastructure	-41,989	
607432	WESTMINSTER- REHABILITATION & BOX WIDENING ON ROUTE 140, FROM PATRICIA ROAD TO THE PRINCETON T.L.	Qualitative	Qualitative Decrease in Emissions	0	
608189	FITCHBURG- BRIDGE REPLACEMENT AND RELATED WORK, F-04-017, WATER STREET (STATE 2A) OVER BOULDER DRIVE AND PANAM RAILROAD & F-04-018, WATER STREET (ROUTE 12) OVER NORTH NASHUA RIVER	Qualitative	No assumed impact/negligible impact on emissions	0	
608784	TEMPLETON- ROUNDABOUT CONSTRUCTION AT THE INTERSECTION OF PATRIOTS ROAD, SOUTH MAIN STREET, NORTH MAIN STREET AND GARDNER ROAD	Qualitative	Qualitative Decrease in Emissions	0	



					STIP: 2021 - 2025 (D)
MassDot Project ID	MassDOT Project Description	GHG Analysis Type	GHG Impact Description	GHG CO2 Impact (kg/yr)	Additional Information
609108	GARDNER- BIKE PATH BRIDGE CONSTRUCTION, NORTH CENTRAL PATHWAY OVER ROUTE 140	Qualitative	Qualitative Decrease in Emissions	0	
609187	HUBBARDSTON- BRIDGE REPLACEMENT, H-24-003, WILLIAMSVILLE ROAD OVER THE BURNSHIRT BROOK	Qualitative	No assumed impact/negligible impact on emissions	0	
Montachusett			Total GHG Increase (kg/year)	0	
			Total GHG Reduction (kg/year)	-41,989	
			Total GHG Difference (kg/year)	-41,989	
Nantucket					
610533	NANTUCKET- NANTUCKET MIDDLE SCHOOL/HIGH SCHOOL COMPLEX IMPROVEMENTS (SRTS)		No assumed impact/negligible impact on emissions	0	
Nantucket			Total GHG Increase (kg/year)	0	
			Total GHG Reduction (kg/year)	0	
			Total GHG Difference (kg/year)	0	
Northern Middl	esex				
605178	BILLERICA- REHABILITATION ON BOSTON ROAD (ROUTE 3A) FROM BILLERICA TOWN CENTER TO FLOYD STREET		Quantified Decrease in Emissions from Bicycle and Pedestrian Infrastructure	-2,870	Eligible activities are from construction of sidewalk and off road multi purpose path.
608774	LOWELL-TEWKSBURY- ROUTE 38 INTERSECTION IMPROVEMENTS	Qualitative	Qualitative Decrease in Emissions	0	
609510	DRACUT- IMPROVEMENTS AT GEORGE ENGLESBY ELEMENTARY SCHOOL (SRTS)	Qualitative	Qualitative Decrease in Emissions	0	
Northern Midd	esex		Total GHG Increase (kg/year)	0	
			Total GHG Reduction (kg/year)	-2,870	
			Total GHG Difference (kg/year)	-2,870	
Old Colony					
607403	STOUGHTON- CORRIDOR IMPROVEMENTS ON ROUTE 138	Quantified	Quantified Decrease in Emissions from Traffic Operational Improvement	-11,779	



					STIP: 2021 - 2025 (D)
MassDot Project ID	MassDOT Project Description	GHG Analysis Type	GHG Impact Description	GHG CO2 Impact (kg/yr)	Additional Information
608279	STOUGHTON- INTERSECTION IMPROVEMENTS AND RELATED WORK AT CENTRAL STREET, CANTON STREET AND TOSCA DRIVE	Quantified	Quantified Decrease in Emissions from Traffic Operational Improvement	-83,068	
609052	BROCKTON- INTERSECTION IMPROVEMENTS AT CENTRE STREET (ROUTE 123) AND PLYMOUTH STREET	Quantified	Quantified Decrease in Emissions from Traffic Operational Improvement	-79,683	
Old Colony			Total GHG Increase (kg/year)	0	
			Total GHG Reduction (kg/year)	-174,530	
			Total GHG Difference (kg/year)	-174,530	
Pioneer Valley					
604209	HOLYOKE- WEST SPRINGFIELD- REHABILITATION OF ROUTE 5 (RIVERDALE ROAD), FROM I-91 (INTERCHANGE 13) TO MAIN STREET IN HOLYOKE & FROM ELM STREET TO NORTH ELM STREET IN WEST SPRINGFIELD (3.2 MILES)	Qualitative	Qualitative Decrease in Emissions	0	
606552	NORTHAMPTON- BRIDGE REPLACEMENT, N-19-059, I-91 OVER US ROUTE 5 AND B&MRR, BRIDGE REPLACEMENT, N-19-060, I-91 OVER HOCKANUM ROAD AND IMPROVEMENTS TO I-91/INTERCHANGE 18	Qualitative	No assumed impact/negligible impact on emissions	0	
606895	GRANBY- IMPROVEMENTS @ 2 LOCATIONS ON ROUTE 202: SCHOOL STREET & FIVE CORNERS	Quantified	Quantified Decrease in Emissions from Complete Streets Project	-273	
608163	WALES- RECONSTRUCTION & IMPROVEMENTS ON MONSON ROAD, FROM THE MONSON T.L. TO REED HILL ROAD (1.5 MILES)	Qualitative	Qualitative Decrease in Emissions	0	
608374	WEST SPRINGFIELD- RECONSTRUCTION OF MEMORIAL AVENUE (ROUTE 147), FROM COLONY ROAD TO THE MEMORIAL AVENUE ROTARY (1.4 MILES)	Quantified	Quantified Decrease in Emissions from Complete Streets Project	-8,434	Construction / (YOE \$24,924,840) 3 years of AC funding FFY 2022 \$1,751,036 FFY2023 \$19,500,238 FFY2024 \$3,673,566 / 70 TEC / 25% / STBG 75% due May
608489	WILBRAHAM- RESURFACING AND RELATED WORK ON ROUTE 20	Qualitative	Qualitative Decrease in Emissions	0	
608560	SPRINGFIELD- IMPROVEMENTS ON ST. JAMES AVENUE AT TAPLEY STREET	Qualitative	Qualitative Decrease in Emissions	0	



					STIP: 2021 - 2025 (E
MassDot Project ID	MassDOT Project Description	GHG Analysis Type	GHG Impact Description	GHG CO2 Impact (kg/yr)	Additional Information
608565	SPRINGFIELD- IMPROVEMENTS ON ST. JAMES AVENUE AT ST. JAMES BOULEVARD AND CAREW STREET	Qualitative	Qualitative Decrease in Emissions	0	
608847	WALES- BRIDGE REPLACEMENT, W-02-002, HOLLAND ROAD OVER WALES BROOK	Qualitative	No assumed impact/negligible impact on emissions	0	
609120	LUDLOW- BRIDGE REPLACEMENT, L-16-026, PINEY LANE OVER BROAD BROOK	Qualitative	No assumed impact/negligible impact on emissions	0	
609409	SPRINGFIELD- BRIDGE REPLACEMENT, S-24-016, ARMORY STREET OVER CSX MAINLINE & S-24-026, ARMORY STREET OVER ABANDONED CSX	Qualitative	No assumed impact/negligible impact on emissions	0	
609517	LONGMEADOW- BLUEBERRY HILL ELEMENTARY SCHOOL IMPROVEMENTS (SRTS)	Qualitative	Qualitative Decrease in Emissions	0	
Pioneer Valley			Total GHG Increase (kg/year)	0	
			Total GHG Reduction (kg/year)	-8,707	
			Total GHG Difference (kg/year)	-8,707	
Southeastern I	Mass				
603796	MANSFIELD- BRIDGE REPLACEMENT, M-03-003 & M- 03-045, BALCOM STREET OVER THE WADING RIVER	Qualitative	No assumed impact/negligible impact on emissions	0	
606527	NEW BEDFORD- SUPERSTRUCTURE REPLACEMENT, N-06-020, I-195 (EB & WB) RAMP C & F OVER ST 18, COUNTY STREET, STATE STREET, MASS COASTAL RAILROAD, PURCHASE STREET, WELD STREET, INCLUDES REPLACING N-06-046, I- 195 (EB) RAMP F OVER WELD STREET	Qualitative	No assumed impact/negligible impact on emissions	0	
607871	DARTMOUTH- REALIGNMENT OF TUCKER ROAD TO ROUTE 6 AND HATHAWAY ROAD, INCLUDING INTERSECTION SIGNALIZATION	Quantified	Quantified Decrease in Emissions from Traffic Operational Improvement	-605,236	
608049	FALL RIVER- CORRIDOR IMPROVEMENTS ON ROUTE 79/DAVOL STREET	Qualitative	Qualitative Increase in Emissions	0	Analysis to be performed.
608535	NEW BEDFORD- CORRIDOR IMPROVEMENTS AND RELATED WORK ON COUNTY STREET FROM NELSON STREET TO UNION STREET	Qualitative	Qualitative Decrease in Emissions	0	Insufficient Information to complete analysis at this time
608586	DARTMOUTH- CORRIDOR IMPROVEMENTS ON DARTMOUTH STREET AND PROSPECT STREET	Quantified	Quantified Decrease in Emissions from Complete Streets Project	-4,940	



					STIP: 2021 - 2025 (
MassDot Project ID	MassDOT Project Description	GHG Analysis Type	GHG Impact Description	GHG CO2 Impact (kg/yr)	Additional Information
608827	NORTH ATTLEBOROUGH- ATTLEBORO- INTERSTATE MAINTENANCE AND RELATED WORK ON I-295	Qualitative	No assumed impact/negligible impact on emissions	0	
608934	PLAINVILLE- INTERSECTION IMPROVEMENTS AT WASHINGTON STREET (ROUTE 1) AND GEORGE STREET	Qualitative	Qualitative Decrease in Emissions	0	Anticipating CMAQ Eligibility, Analysis to be performed.
609063	ATTLEBORO- NORTH ATTLEBORUGH- GUIDE AND TRAFFIC SIGN REPLACEMENT ON INTERSTATE 295	Qualitative	No assumed impact/negligible impact on emissions	0	
609165	ATTLEBORO- BRIDGE REPLACEMENT, A-16-062 (3UL), INTERSTATE 295 RAMP OVER TEN MILE RIVER	Qualitative	No assumed impact/negligible impact on emissions	0	
609518	FAIRHAVEN- LEROY WOOD ELEMENTARY SCHOOL IMPROVEMENTS (SRTS)	Qualitative	Qualitative Decrease in Emissions	0	Anticipating CMAQ Eligibility, Analysis to be performed.
610801	SOMERSET- STORMWATER IMPROVEMENTS ALONG ROUTE I-195 FOR MOUNT HOPE BAY	Qualitative	No assumed impact/negligible impact on emissions	0	
Southeastern	Mass		Total GHG Increase (kg/year)	0	
			Total GHG Reduction (kg/year)	-610,176	
			Total GHG Difference (kg/year)	-610,176	
Statewide					
608564	WATERTOWN- INTERSECTION IMPROVEMENTS AT ROUTE 16 AND GALEN STREET		No assumed impact/negligible impact on emissions	0	
608566	MARLBOROUGH- IMPROVEMENTS AT ROUTE 20 (EAST MAIN STREET) AT CURTIS AVENUE		No assumed impact/negligible impact on emissions	0	
609023	DISTRICT 2- SYSTEMATIC BRIDGE MAINTENANCE AT VARIOUS LOCATIONS (2023)		No assumed impact/negligible impact on emissions	0	
609037	DISTRICT 5- SYSTEMATIC BRIDGE PRESERVATION ALONG THE I-195 CORRIDOR		No assumed impact/negligible impact on emissions	0	
609040	DISTRICT 3- SYSTEMATIC BRIDGE MAINTENANCE AT VARIOUS LOCATIONS		No assumed impact/negligible impact on emissions	0	
609062	WORCESTER- LEOMINSTER- GUIDE AND TRAFFIC SIGN REPLACEMENT ON INTERSTATE 190		No assumed impact/negligible impact on emissions	0	
609064	WAREHAM TO BOURNE- GUIDE AND TRAFFIC SIGN REPLACEMENT ON ROUTE 25		No assumed impact/negligible impact on emissions	0	



					STIP: 2021 - 2025 (D)
MassDot Project ID	MassDOT Project Description	GHG Analysis Type	GHG Impact Description	GHG CO2 Impact (kg/yr)	Additional Information
609086	STATEWIDE- INTELLIGENT TRANSPORTATION SYSTEMS (PLACEHOLDER 2023)		No assumed impact/negligible impact on emissions	0	
609099	MILFORD- HOPKINTON- WESTBOROUGH- SOUTHBOROUGH- RESURFACING AND RELATED WORK ON I-495		No assumed impact/negligible impact on emissions	0	
609177	DISTRICT 4- ADA RETROFITS AT VARIOUS LOCATIONS		No assumed impact/negligible impact on emissions	0	
609178	DISTRICT 6- ADA RETROFITS AT VARIOUS LOCATIONS		No assumed impact/negligible impact on emissions	0	
610783	DISTRICT 4- SYSTEMATIC BRIDGE MAINTENANCE AT VARIOUS LOCATIONS		No assumed impact/negligible impact on emissions	0	
610794	STATEWIDE- SYSTEMIC COUNTERMEASURES FOR SHSP IMPLEMENTATION (PEDESTRIAN AND BICYCLE SAFETY)		No assumed impact/negligible impact on emissions	0	
610806	DISTRICT 6- BOSTON INNER HARBOR STORMWATER IMPROVEMENTS	Qualitative	No assumed impact/negligible impact on emissions	0	
S10687	Award Adjustments, change orders, etc. (FFY 2023)		No assumed impact/negligible impact on emissions	0	
S10694	State Planning and Research Work Program I (SPR I), Planning (FFY 2024)		No assumed impact/negligible impact on emissions	0	
S10695	State Planning and Research Work Program II (SPR II), Research (FFY 2024)		No assumed impact/negligible impact on emissions	0	
S10704	Metropolitan Planning (FFY 2024 UPWPs) - PL		No assumed impact/negligible impact on emissions	0	
S10705	Metropolitan Planning (FFY 2024 UPWPs) - SPR		No assumed impact/negligible impact on emissions	0	
S10717	STRATEGIC HIGHWAY SAFETY PLAN UPDATE (FHWA REQUIREMENTS)		No assumed impact/negligible impact on emissions	0	
S10728	Recreational Trails (FFY 2023)		No assumed impact/negligible impact on emissions	0	
S10733	Railroad Grade Crossings (FFY 2023)		No assumed impact/negligible impact on emissions	0	
S10738	SRTS Education (FFY 2023)		No assumed impact/negligible impact on emissions	0	



					STIP: 2021 - 2025 (D)
MassDot Project ID	MassDOT Project Description	GHG Analysis Type	GHG Impact Description	GHG CO2 Impact (kg/yr)	Additional Information
S10743	Transit Grant Program (FFY 2023)		No assumed impact/negligible impact on emissions	0	
S10774	ABP GANS FFY 2023		No assumed impact/negligible impact on emissions	0	
Statewide			Total GHG Increase (kg/year)	0	
			Total GHG Reduction (kg/year)	0	
			Total GHG Difference (kg/year)	0	
	2023		Total GHG Increase (kg/year)	30,437	
			Total GHG Reduction (kg/year)	-5,260,745	
			Total GHG Difference (kg/year)	-5,230,308	



					STIP: 2021 - 2025 (D)
MassDot Project ID	MassDOT Project Description	GHG Analysis Type	GHG Impact Description	GHG CO2 Impact (kg/yr)	Additional Information
Federal Fiscal	Year 2024				
Berkshire Reg	jion				
604003	PITTSFIELD- RECONSTRUCTION OF EAST STREET (ROUTE 9)	Qualitative	Qualitative Decrease in Emissions	0	
608737	DALTON- RECONSTRUCTION OF DALTON DIVISION ROAD	Qualitative	Qualitative Decrease in Emissions	0	
608754	DALTON- INTERSECTION IMPROVEMENTS AT ROUTES 8 & 9 (MAIN ST) AT SOUTH ST & WEST HOUSATONIC ST	Qualitative	Qualitative Decrease in Emissions	0	
609070	ALFORD- BRIDGE REPLACEMENT, A-06-004, WEST ROAD OVER SCRIBNER BROOK	Qualitative	No assumed impact/negligible impact on emissions	0	
609394	CHESHIRE- ADAMS- PAVEMENT PRESERVATION AND RELATED WORK ON ROUTE 8	Qualitative	Qualitative Decrease in Emissions	0	
Berkshire Reg	ion	·	Total GHG Increase (kg/year)	0	
			Total GHG Reduction (kg/year)	0	
			Total GHG Difference (kg/year)	0	
Boston Regior	n				
603739	WRENTHAM- CONSTRUCTION OF ROUTE I- 495/ROUTE 1A RAMPS	Quantified	Quantified Decrease in Emissions from Traffic Operational Improvement	-1,233,486	
605743	IPSWICH- RESURFACING & RELATED WORK ON CENTRAL & SOUTH MAIN STREETS	Quantified	Quantified Decrease in Emissions from Complete Streets Project	-4,356	
606226	BOSTON- RECONSTRUCTION OF RUTHERFORD AVENUE, FROM CITY SQUARE TO SULLIVAN SQUARE	Quantified	RTP project included in the statewide model	0	
607329	WAKEFIELD- LYNNFIELD- RAIL TRAIL EXTENSION, FROM THE GALVIN MIDDLE SCHOOL TO LYNNFIELD/PEABODY T.L.	Quantified	Quantified Decrease in Emissions from Bicycle and Pedestrian Infrastructure	-158,032	
607977	HOPKINTON- WESTBOROUGH- RECONSTRUCTION OF I-90/I-495 INTERCHANGE	Quantified	RTP project included in the statewide model	0	



					STIP: 2021 - 2025 (I
MassDot Project ID	MassDOT Project Description	GHG Analysis Type	GHG Impact Description	GHG CO2 Impact (kg/yr)	Additional Information
608007	COHASSET- SCITUATE- CORRIDOR IMPROVEMENTS AND RELATED WORK ON JUSTICE CUSHING HIGHWAY (ROUTE 3A), FROM BEECHWOOD STREET TO HENRY TURNER BAILEY ROAD	Quantified	Quantified Decrease in Emissions from Complete Streets Project	-5,849	
608051	WILMINGTON- RECONSTRUCTION ON ROUTE 38 (MAIN STREET), FROM ROUTE 62 TO THE WOBURN C.L.	Quantified	Quantified Decrease in Emissions from Complete Streets Project	-492,160	
608255	STOW- BRIDGE REPLACEMENT, S-29-011, BOX MILL ROAD OVER ELIZABETH BROOK	Qualitative	No assumed impact/negligible impact on emissions	0	
608436	ASHLAND- REHABILITATION AND RAIL CROSSING IMPROVEMENTS ON CHERRY STREET	Qualitative	No assumed impact/negligible impact on emissions	0	
608522	MIDDLETON- BRIDGE REPLACEMENT, M-20-003, ROUTE 62 (MAPLE STREET) OVER IPSWICH RIVER	Qualitative	No assumed impact/negligible impact on emissions	0	
609054	LITTLETON- RECONSTRUCTION OF FOSTER STREET	Quantified	Quantified Decrease in Emissions from Complete Streets Project	-1,140	
609211	PEABODY- INDEPENDENCE GREENWAY EXTENSION	Quantified	Quantified Decrease in Emissions from Bicycle and Pedestrian Infrastructure	-36,651	
609252	LYNN- REHABILITATION OF ESSEX STREET	Quantified	Quantified Decrease in Emissions from Complete Streets Project	-411,394	
609253	WILMINGTON- INTERSECTION IMPROVEMENTS AT LOWELL STREET (ROUTE 129) AND WOBURN STREET	Quantified	Quantified Decrease in Emissions from Complete Streets Project	-494,197	
609254	LYNN- INTERSECTION IMPROVEMENTS AT TWO INTERSECTIONS ON BROADWAY	Quantified	Quantified Decrease in Emissions from Traffic Operational Improvement	-73,291	
609396	RANDOLPH- MILTON- RESURFACING AND RELATED WORK ON ROUTE 28	Qualitative	No assumed impact/negligible impact on emissions	0	
609399	RANDOLPH- RESURFACING AND RELATED WORK ON ROUTE 28	Qualitative	No assumed impact/negligible impact on emissions	0	
609438	CANTON- BRIDGE REPLACEMENT, C-02-042, REVERE COURT OVER WEST BRANCH OF THE NEPONSET RIVER	Qualitative	No assumed impact/negligible impact on emissions	0	
609467	HAMILTON- BRIDGE REPLACEMENT, H-03-002, WINTHROP STREET OVER IPSWICH RIVER	Qualitative	No assumed impact/negligible impact on emissions	0	



					STIP: 2021 - 2025 (D
MassDot Project ID	MassDOT Project Description	GHG Analysis Type	GHG Impact Description	GHG CO2 Impact (kg/yr)	Additional Information
609531	ARLINGTON- STRATTON SCHOOL IMPROVEMENTS (SRTS)	Qualitative	Qualitative Decrease in Emissions	0	
610537	BOSTON- ELLIS ELEMENTARY TRAFFIC CALMING (SRTS)	Qualitative	Qualitative Decrease in Emissions	0	
610782	DANVERS- BRIDGE MAINTENANCE, D-03-009, ANDOVER STREET OVER IPSWICH RIVER	Qualitative	No assumed impact/negligible impact on emissions	0	
S10782	COMMUNITY CONNECTIONS PROGRAM	Qualitative	No assumed impact/negligible impact on emissions	0	Not applicable; see individual projects
Boston Region			Total GHG Increase (kg/year)	0	
			Total GHG Reduction (kg/year)	-2,910,556	
			Total GHG Difference (kg/year)	-2,910,556	
Cape Cod					
606082	BOURNE- MEDIAN INSTALLATION ON ROUTE 6 (SCENIC HIGHWAY)	Qualitative	No assumed impact/negligible impact on emissions	0	
607405	CHATHAM- INTERSECTION IMPROVEMENTS & RELATED WORK AT MAIN STREET (ROUTE 28), DEPOT ROAD, QUEEN ANNE ROAD AND CROWELL ROAD	Qualitative	Qualitative Decrease in Emissions	0	Assumed Nominal Decrease in Emissions from Sidewalk and Bicycle Infrastructure
608742	DENNIS- HARWICH- RECONSTRUCTION & RELATED WORK ON MAIN STREET (ROUTE 28), FROM UPPER COUNTY ROAD TO THE HERRING RIVER BRIDGE	Qualitative	Qualitative Decrease in Emissions	0	Assumed Nominal Decrease in Emissions from Sidewalk and Bicycle Infrastructure
609262	BOURNE- RAIL TRAIL CONSTRUCTION (PHASE 1)	Quantified	Quantified Decrease in Emissions from Bicycle and Pedestrian Infrastructure	-652	
610670	HARWICH- HARWICH ELEMENTARY SCHOOL (SRTS)	Qualitative	Qualitative Decrease in Emissions	0	Assumed Nominal Decrease in Emissions from Sidewalk and Bicycle Infrastructure
Cape Cod			Total GHG Increase (kg/year)	0	
			Total GHG Reduction (kg/year)	-652	
			Total GHG Difference (kg/year)	-652	



STIP: 2021 - 2025 (D)

					STIP: 2021 - 2025 (D)
MassDot Project ID	MassDOT Project Description	GHG Analysis Type	GHG Impact Description	GHG CO2 Impact (kg/yr)	Additional Information
602659	CHARLTON- OXFORD- RECONSTRUCTION ON ROUTE 20, FROM RICHARDSON'S CORNER EASTERLY TO ROUTE 12, INCLUDES REHAB OF C-06 -023 & REPLACEMENT OF O-06-002	Quantified	Quantified Decrease in Emissions from Traffic Operational Improvement	-677,729	Project is AC'd between 2022 and 2024.
606517	WEST BROOKFIELD- RESURFACING & RELATED WORK ON ROUTE 9, FROM WARE T.L. TO 850' WEST OF WELCOME ROAD (1.1 MILES - PHASE I)	Quantified	Quantified Decrease in Emissions from Bicycle and Pedestrian Infrastructure	-630	
607764	SHREWSBURY- INTERSECTION & SIGNAL IMPROVEMENT AT US 20 (HARTFORD TURNPIKE) AT GRAFTON STREET	Qualitative	No assumed impact/negligible impact on emissions	0	
608640	SUTTON- BRIDGE RECONSTRUCTION/REHABILITATION, S-33-004, CARRYING DEPOT STREET OVER THE BLACKSTONE RIVER	Qualitative	No assumed impact/negligible impact on emissions	0	
608757	WORCESTER- INTERSECTION IMPROVEMENTS AT WEST MOUNTAIN STREET AT I-190 FRONTAGE ROAD & BROOKS STREET EXTENSION	Qualitative	No assumed impact/negligible impact on emissions	0	
608778	SOUTHBRIDGE- INTERSECTION IMPROVEMENTS AT CENTRAL STREET, FOSTER STREET, HOOK STREET AND HAMILTON STREET	Qualitative	Qualitative Decrease in Emissions	0	
608862	SOUTHBRIDGE- BRIDGE REPLACEMENT, S-21-009, MILL STREET OVER THE MCKINSTRY BROOK	Qualitative	No assumed impact/negligible impact on emissions	0	
609186	DUDLEY- BRIDGE RECONSTRUCTION, D-12-026, STATE ROUTE 131 OVER THE QUINEBAUG RIVER	Qualitative	No assumed impact/negligible impact on emissions	0	
609219	HOLDEN- PAVEMENT REHABILITATION ON MAIN STREET, SHREWSBURY STREET AND DOYLE ROAD, FROM STATE POLICE BARRACKS TO BRATTLE STREET	Qualitative	Qualitative Decrease in Emissions	0	
609528	GRAFTON- MILLBURY STREET IMPROVEMENTS (SRTS)	Qualitative	No assumed impact/negligible impact on emissions	0	
Central Mass			Total GHG Increase (kg/year)	0	
			Total GHG Reduction (kg/year)	-678,359	
			Total GHG Difference (kg/year)	-678,359	
Franklin Regior	n				



					STIP: 2021 - 2025 (D)
MassDot Project ID	MassDOT Project Description	GHG Analysis Type	GHG Impact Description	GHG CO2 Impact (kg/yr)	Additional Information
602319	NORTHFIELD- BRIDGE REPLACEMENT, N-22-010, BIRNAM ROAD OVER MILL BROOK	Qualitative	No assumed impact/negligible impact on emissions	0	
603371	ORANGE- RECONSTRUCTION OF NORTH MAIN STREET, FROM SCHOOL STREET TO LINCOLN AVENUE (0.4 MILES) INCL RELOCATION OF FALL HILL BROOK CULVERT	Quantified	Quantified Decrease in Emissions from Complete Streets Project	-295	
608849	LEVERETT- BRIDGE REPLACEMENT, L-09-003, MILLERS ROAD OVER ROARING BROOK	Qualitative	No assumed impact/negligible impact on emissions	0	
608855	ROWE- BRIDGE REPLACEMENT, R-10-008, CYRUS STAGE ROAD OVER POTTER BROOK	Qualitative	No assumed impact/negligible impact on emissions	0	
609398	ERVING- RESURFACING AND RELATED WORK ON ROUTE 2	Qualitative	No assumed impact/negligible impact on emissions	0	Project impact may be quantified when more information is made available
609427	MONTAGUE- BRIDGE REPLACEMENT, M-28-026, SOUTH STREET OVER SAWMILL RIVER		No assumed impact/negligible impact on emissions	0	
Franklin Regio	n		Total GHG Increase (kg/year)	0	
			Total GHG Reduction (kg/year)	-295	
			Total GHG Difference (kg/year)	-295	
Martha's Viney	ard				
609459	TISBURY- DRAINAGE IMPROVEMENTS ON STATE HIGHWAY	Qualitative	Qualitative Decrease in Emissions	0	No assumed impact/negligible impact on emissions
Martha's Viney	ard		Total GHG Increase (kg/year)	0	
			Total GHG Reduction (kg/year)	0	
			Total GHG Difference (kg/year)	0	
Merrimack Val	ley				
605304	HAVERHILL- BRIDGE REPLACEMENT, H-12-007 & H- 12-025, BRIDGE STREET (SR 125) OVER THE MERRIMACK RIVER AND THE ABANDONED B&M RR (PROPOSED BIKEWAY)		No assumed impact/negligible impact on emissions	0	



					STIP: 2021 - 2025 (D)
MassDot Project ID	MassDOT Project Description	GHG Analysis Type	GHG Impact Description	GHG CO2 Impact (kg/yr)	Additional Information
606522	ANDOVER- BRIDGE REHABILITATION, A-09-036, I-495 OVER ST 28 (SB), A-09-037, I-495 OVER B&M AND MBTA, A-09-041, I-495 OVER ST 28 (NB)	Qualitative	No assumed impact/negligible impact on emissions	0	
607542	GEORGETOWN- NEWBURY- BORDER TO BOSTON TRAIL (NORTHERN GEORGETOWN TO BYFIELD SECTION)	Quantified	Quantified Decrease in Emissions from Bicycle and Pedestrian Infrastructure	-15,682	
608095	NORTH ANDOVER- CORRIDOR IMPROVEMENTS ON ROUTE 114, BETWEEN ROUTE 125 (ANDOVER STREET) & STOP & SHOP DRIVEWAY	Qualitative	RTP project included in the statewide model	0	
609466	HAVERHILL- BRIDGE REPLACEMENT, H-12-040, I-495 (NB & SB) OVER MERRIMACK RIVER	Qualitative	No assumed impact/negligible impact on emissions	0	
Merrimack Val	еу		Total GHG Increase (kg/year)	0	
			Total GHG Reduction (kg/year)	-15,682	
			Total GHG Difference (kg/year)	-15,682	
Montachusett					
604499	LEOMINSTER- RECONSTRUCTION/ REHABILITATION ON ROUTE 12 (CENTRAL STREET), INCLUDING REHABILITATION OF L-08-022	Quantified	Quantified Decrease in Emissions from Bicycle and Pedestrian Infrastructure	-41,989	
609107	PHILLIPSTON- TEMPLETON- PAVEMENT PRESERVATION AND RELATED WORK ON ROUTE 2	Qualitative	Qualitative Decrease in Emissions	0	
610729	GARDNER- WESTMINSTER- PAVEMENT PRESERVATION AND RELATED WORK ON ROUTE 2	Qualitative	Qualitative Decrease in Emissions	0	
610730	WESTMINSTER- FITCHBURG- PAVEMENT PRESERVATION AND RELATED WORK ON ROUTE 2	Qualitative	Qualitative Decrease in Emissions	0	
Montachusett			Total GHG Increase (kg/year)	0	
			Total GHG Reduction (kg/year)	-41,989	
			Total GHG Difference (kg/year)	-41,989	
Northern Midd	esex				
608227	BILLERICA- YANKEE DOODLE BIKE PATH CONSTRUCTION (PHASE I)	Quantified	Quantified Decrease in Emissions from Bicycle and Pedestrian Infrastructure	-147,642	Decrease due to construction of new bike path.
20					



					STIP: 2021 - 2025 (D)
MassDot Project ID	MassDOT Project Description	GHG Analysis Type	GHG Impact Description	GHG CO2 Impact (kg/yr)	Additional Information
609035	WESTFORD- REHABILITATION OF BOSTON ROAD	Quantified	Quantified Decrease in Emissions from Bicycle and Pedestrian Infrastructure	-3,447	Decrease from 5,200 feet of bike lanes and 6,000 feet of sidewalk.
Northern Midd	lesex		Total GHG Increase (kg/year)	0	
			Total GHG Reduction (kg/year)	-151,089	
			Total GHG Difference (kg/year)	-151,089	
Old Colony					
607403	STOUGHTON- CORRIDOR IMPROVEMENTS ON ROUTE 138	Quantified	Quantified Decrease in Emissions from Traffic Operational Improvement	-11,779	
609435	PLYMPTON- BRIDGE REPLACEMENT, P-14-001 (445), WINNETUXET ROAD OVER WINNETUXET RIVER	Qualitative	Qualitative Decrease in Emissions	0	
Old Colony			Total GHG Increase (kg/year)	0	
			Total GHG Reduction (kg/year)	-11,779	
			Total GHG Difference (kg/year)	-11,779	
Pioneer Valley					
606552	NORTHAMPTON- BRIDGE REPLACEMENT, N-19-059, I-91 OVER US ROUTE 5 AND B&MRR, BRIDGE REPLACEMENT, N-19-060, I-91 OVER HOCKANUM ROAD AND IMPROVEMENTS TO I-91/INTERCHANGE 18	Qualitative	No assumed impact/negligible impact on emissions	0	
608374	WEST SPRINGFIELD- RECONSTRUCTION OF MEMORIAL AVENUE (ROUTE 147), FROM COLONY ROAD TO THE MEMORIAL AVENUE ROTARY (1.4 MILES)	Quantified	Quantified Decrease in Emissions from Complete Streets Project		Construction / (YOE \$24,924,840) 3 years of AC funding FFY 2022 \$1,751,036 FFY2023 \$19,500,238 FFY2024 \$3,673,566 / 70 TEC / 25% / STBG 75% due May
608413	NORTHAMPTON- ROCKY HILL GREENWAY MULTI- USE TRAIL, FROM THE MANHAN RAIL TRAIL TO ROCKY HILL ROAD (0.4 MILES)	Quantified	Quantified Decrease in Emissions from Bicycle and Pedestrian Infrastructure	-3,665	
608460	HADLEY- BRIDGE REPLACEMENT, H-01-005, BAY ROAD (ROUTE 47) OVER THE FORT RIVER	Qualitative	No assumed impact/negligible impact on emissions	0	



					STIP: 2021 - 2025 (D)
MassDot Project ID	MassDOT Project Description	GHG Analysis Type	GHG Impact Description	GHG CO2 Impact (kg/yr)	Additional Information
608717	SPRINGFIELD- RECONSTRUCTION OF SUMNER AVENUE AT DICKINSON STREET AND BELMONT AVENUE (THE "X")	Quantified	Quantified Decrease in Emissions from Complete Streets Project	-39,183	
608846	MONSON- BRIDGE REPLACEMENT, M-27-015, OLD WALES ROAD OVER CONANT BROOK	Qualitative	No assumed impact/negligible impact on emissions	0	
609287	WORTHINGTON- RECONSTRUCTION & RELATED WORK ON ROUTE 143 (PHASE II), FROM PERU T.L. TO COLD STREET	Quantified	Quantified Decrease in Emissions from Complete Streets Project	-220	Construction / (YOE \$11,625,635) / 41 TEC / 75% Project Phase I funded in FFY 2019 Total project cost was \$16,300,000 / STBG
610779	HAMPDEN- BRIDGE MAINTENANCE, H-04-004, ROCKADUNDEE BRIDGE OVER SCANTIC RIVER	Qualitative	No assumed impact/negligible impact on emissions	0	
Pioneer Valley			Total GHG Increase (kg/year)	0	
			Total GHG Reduction (kg/year)	-51,502	
			Total GHG Difference (kg/year)	-51,502	
Southeastern I	Mass				
606527	NEW BEDFORD- SUPERSTRUCTURE REPLACEMENT, N-06-020, I-195 (EB & WB) RAMP C & F OVER ST 18, COUNTY STREET, STATE STREET, MASS COASTAL RAILROAD, PURCHASE STREET, WELD STREET, INCLUDES REPLACING N-06-046, I- 195 (EB) RAMP F OVER WELD STREET	Qualitative	No assumed impact/negligible impact on emissions	0	
607825	WAREHAM- CONSTRUCTION OF BIKE LANES ALONG NARROWS ROAD AND A SHARED USE PATH ADJACENT TO MINOT AVENUE INCLUDING RELATED WORK	Qualitative	Qualitative Decrease in Emissions	0	Anticipating CMAQ Eligibility, Analysis to be performed.
607979	MARION- SHARED USE PATH CONSTRUCTION (PHASE 1), FROM THE MARION-MATTAPOISETT T.L. TO POINT ROAD	Quantified	Quantified Decrease in Emissions from Bicycle and Pedestrian Infrastructure	-20,145	
608049	FALL RIVER- CORRIDOR IMPROVEMENTS ON ROUTE 79/DAVOL STREET	Qualitative	Qualitative Increase in Emissions	0	Analysis to be performed.
608053	MANSFIELD- INTERSECTION & SIGNAL IMPROVEMENTS AT SR 140 (COMMERCIAL STREET) & SR 106 (CHAUNCEY STREET)	Qualitative	Qualitative Decrease in Emissions	0	Anticipating CMAQ Eligibility, Analysis to be performed.



					STIP: 2021 - 2025 (D
MassDot Project ID	MassDOT Project Description	GHG Analysis Type	GHG Impact Description	GHG CO2 Impact (kg/yr)	Additional Information
608572	DARTMOUTH TO RAYNHAM- GUIDE AND TRAFFIC SIGN REPLACEMENT ON SECTIONS OF I-195 AND I- 495	Qualitative	No assumed impact/negligible impact on emissions	0	
608753	TAUNTON- CORRIDOR IMPROVEMENTS AND RELATED WORK ON BROADWAY (ROUTE 138), FROM PURCHASE STREET TO JACKSON STREET (PHASE 2)	Qualitative	Qualitative Decrease in Emissions	0	Anticipating CMAQ Eligibility, Analysis to be performed.
608759	SWANSEA- TRAFFIC SIGNAL AND SAFETY IMPROVEMENTS AT THREE INTERSECTIONS ON ROUTE 6	Qualitative	Qualitative Decrease in Emissions	0	Anticipating CMAQ Eligibility, Analysis to be performed.
608944	MANSFIELD- RECONSTRUCTION ON CHAUNCY STREET (ROUTE 106)	Qualitative	Qualitative Decrease in Emissions	0	Anticipating CMAQ Eligibility, Analysis to be performed.
610647	WAREHAM- CORRIDOR IMPROVEMENTS ON ROUTE 6 AT SWIFTS BEACH ROAD	Qualitative	Qualitative Decrease in Emissions	0	Anticipating CMAQ Eligibility, Analysis to be performed.
610802	SOMERSET- STORMWATER IMPROVEMENTS ALONG ROUTE 6, ROUTE 138, AND ROUTE 103 FOR TAUNTON RIVER	Qualitative	No assumed impact/negligible impact on emissions	0	
Southeastern	Mass		Total GHG Increase (kg/year)	0	
			Total GHG Reduction (kg/year)	-20,145	
			Total GHG Difference (kg/year)	-20,145	
Statewide					
608203	MARLBORO- HUDSON- BERLIN- INTERSTATE MAINTENANCE & RELATED WORK ON I-495		No assumed impact/negligible impact on emissions	0	
608816	LOWELL-DRACUT- METHUEN- RESURFACING AND RELATED WORK ON ROUTE 110		No assumed impact/negligible impact on emissions	0	
608826	TEWKSBURY- ANDOVER- INTERSTATE RESURFACING AND RELATED WORK ON I-93		No assumed impact/negligible impact on emissions	0	
609058	PEABODY TO GLOUCESTER- GUIDE AND TRAFFIC SIGN REPLACEMENT ON ROUTE 128		No assumed impact/negligible impact on emissions	0	
609380	STATEWIDE- INTELLIGENT TRANSPORTATION SYSTEMS (PLACEHOLDER 2024)		No assumed impact/negligible impact on emissions	0	
609423	DISTRICT 2- SYSTEMATIC BRIDGE MAINTENANCE AT VARIOUS LOCATIONS (2024)		No assumed impact/negligible impact on emissions	0	



STIP: 2021 - 2025 (D)

					STIP: 2021 - 2025 (D)
MassDot Project ID	MassDOT Project Description	GHG Analysis Type	GHG Impact Description	GHG CO2 Impact (kg/yr)	Additional Information
609432	DISTRICT 1- SYSTEMATIC BRIDGE PRESERVATION		No assumed impact/negligible impact on emissions	0	
609436	DISTRICT 5- SYSTEMATIC BRIDGE PRESERVATION ALONG THE ROUTE 6 CORRIDOR		No assumed impact/negligible impact on emissions	0	
609439	DISTRICT 6- SYSTEMATIC BRIDGE MAINTENANCE AT VARIOUS LOCATIONS		No assumed impact/negligible impact on emissions	0	
610780	DISTRICT 4- SYSTEMATIC BRIDGE PRESERVATION		No assumed impact/negligible impact on emissions	0	
610781	DISTRICT 3- SYSTEMATIC BRIDGE MAINTENANCE AT VARIOUS LOCATIONS		No assumed impact/negligible impact on emissions	0	
S10688	Award Adjustments, change orders, etc. (FFY 2024)		No assumed impact/negligible impact on emissions	0	
S10696	State Planning and Research Work Program I (SPR I), Planning (FFY 2025)		No assumed impact/negligible impact on emissions	0	
S10697	State Planning and Research Work Program II (SPR II), Research (FFY 2025)		No assumed impact/negligible impact on emissions	0	
S10706	Metropolitan Planning (FFY 2025 UPWPs) - PL		No assumed impact/negligible impact on emissions	0	
S10707	Metropolitan Planning (FFY 2025 UPWPs) - SPR		No assumed impact/negligible impact on emissions	0	
S10729	Recreational Trails (FFY 2024)		No assumed impact/negligible impact on emissions	0	
S10734	Railroad Grade Crossings (FFY 2024)		No assumed impact/negligible impact on emissions	0	
S10739	SRTS Education (FFY 2024)		No assumed impact/negligible impact on emissions	0	
S10744	Transit Grant Program (FFY 2024)		No assumed impact/negligible impact on emissions	0	
S10764	Bridge inspection 2024		No assumed impact/negligible impact on emissions	0	
S10765	Tunnel Inspection 2024		No assumed impact/negligible impact on emissions	0	
S10775	ABP GANS FFY 2024		No assumed impact/negligible impact on emissions	0	



					STIP: 2021 - 2025 (D)
MassDot Project ID	MassDOT Project Description	GHG Analysis Type	GHG Impact Description	GHG CO2 Impact (kg/yr)	Additional Information
Statewide			Total GHG Increase (kg/year)	0	
			Total GHG Reduction (kg/year)	0	
			Total GHG Difference (kg/year)	0	
		2024	Total GHG Increase (kg/year)	0	
			Total GHG Reduction (kg/year)	-3,882,048	
			Total GHG Difference (kg/year)	-3,882,048	



					STIP: 2021 - 2025 (D)
MassDot Project ID	MassDOT Project Description	GHG Analysis Type	GHG Impact Description	GHG CO2 Impact (kg/yr)	Additional Information
Federal Fiscal	l Year 2025				
Berkshire Reg	jion				
606890	ADAMS- NORTH ADAMS- ASHUWILLTICOOK RAIL TRAIL EXTENSION TO ROUTE 8A (HODGES CROSS ROAD)	Quantified	Quantified Decrease in Emissions from Bicycle and Pedestrian Infrastructure	-23,423	
607570	LEE- BIKEWAY CONSTRUCTION, FROM STOCKBRIDGE T.L. TO WEST PARK STREET (PHASE 1)	Quantified	Quantified Decrease in Emissions from Bicycle and Pedestrian Infrastructure	-18,003	
608737	DALTON- RECONSTRUCTION OF DALTON DIVISION ROAD	Qualitative	Qualitative Decrease in Emissions	0	
608859	TYRINGHAM- SUPERSTRUCTURE REPLACEMENT, T- 10-003, JERUSALEM ROAD OVER HOP BROOK	Qualitative	No assumed impact/negligible impact on emissions	0	
609076	GREAT BARRINGTON- BRIDGE REPLACEMENT, G-11 -006, COTTAGE STREET OVER HOUSATONIC RIVER	Qualitative	No assumed impact/negligible impact on emissions	0	
609289	PITTSFIELD- ASHUWILLTICOOK BIKE TRAIL EXTENSION, CRANE AVENUE TO MERRILL ROAD	Qualitative	Qualitative Decrease in Emissions	0	
609428	LANESBOROUGH- BRIDGE REPLACEMENT, L-03-010, BRIDGE STREET OVER TOWN BROOK	Qualitative	No assumed impact/negligible impact on emissions	0	
610777	ADAMS- BRIDGE PRESERVATION, A-04-038, QUALITY STREET OVER HOOSIC RIVER	Qualitative	No assumed impact/negligible impact on emissions	0	
Berkshire Reg	gion		Total GHG Increase (kg/year)	0	
			Total GHG Reduction (kg/year)	-41,426	
			Total GHG Difference (kg/year)	-41,426	
Boston Regior	n				
605168	HINGHAM- IMPROVEMENTS ON ROUTE 3A FROM OTIS STREET/COLE ROAD INCLUDING SUMMER STREET AND ROTARY; ROCKLAND STREET TO GEORGE WASHINGTON BOULEVARD.	Quantified	Quantified Decrease in Emissions from Complete Streets Project	-284,736	
606226	BOSTON- RECONSTRUCTION OF RUTHERFORD AVENUE, FROM CITY SQUARE TO SULLIVAN SQUARE	Quantified	RTP project included in the statewide model	0	



					STIP: 2021 - 2025 (D
MassDot Project ID	MassDOT Project Description	GHG Analysis Type	GHG Impact Description	GHG CO2 Impact (kg/yr)	Additional Information
607748	ACTON- INTERSECTION & SIGNAL IMPROVEMENTS ON SR 2 & SR 111 (MASSACHUSETTS AVENUE) AT PIPER ROAD & TAYLOR ROAD	Qualitative	Qualitative Decrease in Emissions	0	
607977	HOPKINTON- WESTBOROUGH- RECONSTRUCTION OF I-90/I-495 INTERCHANGE	Quantified	RTP project included in the statewide model	0	
608045	MILFORD- REHABILITATION ON ROUTE 16, FROM ROUTE 109 TO BEAVER STREET	Quantified	Quantified Increase in Emissions	38,500	
608067	WOBURN- INTERSECTION RECONSTRUCTION AT ROUTE 3 (CAMBRIDGE ROAD) & BEDFORD ROAD AND SOUTH BEDFORD STREET	Quantified	Quantified Decrease in Emissions from Traffic Operational Improvement	167,123	
608703	WILMINGTON- BRIDGE REPLACEMENT, W-38-029 (2KV), ST 129 LOWELL STREET OVER I 93	Qualitative	No assumed impact/negligible impact on emissions	0	
609257	EVERETT- RECONSTRUCTION OF BEACHAM STREET	Quantified	Quantified Decrease in Emissions from Complete Streets Project	-4,038	
609402	FRAMINGHAM- NATICK- RESURFACING AND RELATED WORK ON ROUTE 9	Qualitative	No assumed impact/negligible impact on emissions	0	
609532	CHELSEA- TARGETED SAFETY IMPROVEMENTS AND RELATED WORK ON BROADWAY, FROM WILLIAMS STREET TO CITY HALL AVENUE	Quantified	Quantified Increase in Emissions	25,503	
610544	PEABODY- MULTI-USE PATH CONSTRUCTION OF INDEPENDENCE GREENWAY AT I-95 AND ROUTE 1	Quantified	Quantified Decrease in Emissions from Bicycle and Pedestrian Infrastructure	-24,423	
610660	SUDBURY- WAYLAND- MASS CENTRAL RAIL TRAIL (MCRT)	Qualitative	Qualitative Decrease in Emissions	0	Additional information required from project proponent.
610662	WOBURN- ROADWAY AND INTERSECTION IMPROVEMENTS AT WOBURN COMMON, ROUTE 38 (MAIN STREET), WINN STREET, PLEASANT STREET AND MONTVALE AVENUE	Quantified	Quantified Decrease in Emissions from Traffic Operational Improvement	-736,275	
610665	STONEHAM- INTERSECTION IMPROVEMENTS AT ROUTE 28 (MAIN STREET), NORTH BORDER ROAD AND POND STREET	Qualitative	Qualitative Decrease in Emissions	0	Additional information need from project proponent.
610674	NEWTON- RECONSTRUCTION OF COMMONWEALTH AVENUE (ROUTE 30), FROM EAST OF AUBURN STREET TO ASH STREET		No assumed impact/negligible impact on emissions	0	



OTID. 2024 2025 (D)

					STIP: 2021 - 2025 (D)
MassDot Project ID	MassDOT Project Description	GHG Analysis Type	GHG Impact Description	GHG CO2 Impact (kg/yr)	Additional Information
610680	NATICK- LAKE COCHITUATE PATH		No assumed impact/negligible impact on emissions	0	
610722	ACTON- BOXBOROUGH- LITTLETON- PAVEMENT PRESERVATION ROUTE 2	Qualitative	No assumed impact/negligible impact on emissions	0	
610726	MEDFORD- WINCHESTER- STONEHAM- INTERSTATE PAVEMENT PRESERVATION ON 193	Qualitative	No assumed impact/negligible impact on emissions	0	
610770	RANDOLPH- STEEL SUPERSTRUCTURE CLEANING (FULL REMOVAL) AND PAINTING OF R-01-004		No assumed impact/negligible impact on emissions	0	
610776	CAMBRIDGE- BRIDGE MAINTENANCE, C-01-031, US ROUTE 3 OVER ROUTE 2 & ROUTE 16 OVER ALEWIFE MBTA STATION	Qualitative	No assumed impact/negligible impact on emissions	0	
S10782	COMMUNITY CONNECTIONS PROGRAM	Qualitative	No assumed impact/negligible impact on emissions	0	Not applicable; see individual projects
S10783	TRANSIT MODERNIZATION PROGRAM	Qualitative	No assumed impact/negligible impact on emissions	0	Will include impacts when specific investments in the program are decided.
Boston Region			Total GHG Increase (kg/year)	231,126	
			Total GHG Reduction (kg/year)	-1,049,472	
			Total GHG Difference (kg/year)	-818,346	
Cape Cod					
608744	PROVINCETOWN- CORRIDOR IMPROVEMENTS AND RELATED WORK ON SHANK PAINTER ROAD, FROM ROUTE 6 TO BRADFORD STREET	Qualitative	Qualitative Decrease in Emissions	0	Assumed Nominal Decrease in Emissions from Sidewalk and Bicycle Infrastructure
608819	BARNSTABLE- RESURFACING AND RELATED WORK ON ROUTE 6	Qualitative	No assumed impact/negligible impact on emissions	0	
Cape Cod			Total GHG Increase (kg/year)	0	
			Total GHG Reduction (kg/year)	0	
			Total GHG Difference (kg/year)	0	
Central Mass					



OTID: 0004 0005 (D)

					STIP: 2021 - 2025 (D)
MassDot Project ID	MassDOT Project Description	GHG Analysis Type	GHG Impact Description	GHG CO2 Impact (kg/yr)	Additional Information
602659	CHARLTON- OXFORD- RECONSTRUCTION ON ROUTE 20, FROM RICHARDSON'S CORNER EASTERLY TO ROUTE 12, INCLUDES REHAB OF C-06 -023 & REPLACEMENT OF O-06-002	Quantified	Quantified Decrease in Emissions from Traffic Operational Improvement	-677,729	Project is AC'd between 2022 and 2024.
608433	WEBSTER- INTERSECTION IMPROVEMENTS AT I-395 RAMPS (EXIT 2) AT ROUTE 16 (EAST MAIN STREET) AND SUTTON ROAD	Qualitative	Qualitative Decrease in Emissions	0	
608851	HARDWICK- NEW BRAINTREE- BRIDGE REPLACEMENT, H-08-003=N-07-002, CREAMERY ROAD OVER WARE RIVER	Qualitative	No assumed impact/negligible impact on emissions	0	
608961	WORCESTER- INTERSECTION IMPROVEMENTS ON CHANDLER STREET AND MAY STREET	Qualitative	Qualitative Decrease in Emissions	0	
609049	WEST BROOKFIELD- RESURFACING & RELATED WORK ON ROUTE 9, FROM 850' WEST OF WELCOME ROAD TO PIERCE ROAD (1 MILE - PHASE II)	Quantified	Quantified Decrease in Emissions from Bicycle and Pedestrian Infrastructure	-85	
610717	UXBRIDGE TO WORCESTER- GUIDE AND TRAFFIC SIGN REPLACEMENT ON A SECTION OF ROUTE 146	Qualitative	No assumed impact/negligible impact on emissions	0	
610769	SUTTON- BRIDGE MAINTENANCE, S-33-002, MANCHAUG ROAD OVER MUMFORD RIVER	Qualitative	No assumed impact/negligible impact on emissions	0	
Central Mass			Total GHG Increase (kg/year)	0	
			Total GHG Reduction (kg/year)	-677,814	
			Total GHG Difference (kg/year)	-677,814	
Franklin Regio	n				
605983	WHATELY- REHABILITATION OF HAYDENVILLE ROAD, FROM CONWAY ROAD TO THE WILLIAMSBURG T.L. (1.7 MILES)	Qualitative	No assumed impact/negligible impact on emissions	0	Construction. Total project cost of \$5,809,535 inflated 4% per year. A/C over 2 years. TEC score 7.3.
Franklin Regio	n		Total GHG Increase (kg/year)	0	
			Total GHG Reduction (kg/year)	0	
			Total GHG Difference (kg/year)	0	
Martha's Viney	ard				
609459	TISBURY- DRAINAGE IMPROVEMENTS ON STATE HIGHWAY	Qualitative	Qualitative Decrease in Emissions	0	No assumed impact/negligible impact on emissions



					STIP: 2021 - 2025 (D)
MassDot Project ID	MassDOT Project Description	GHG Analysis Type	GHG Impact Description	GHG CO2 Impact (kg/yr)	Additional Information
Martha's Viney	vard		Total GHG Increase (kg/year)	0	
			Total GHG Reduction (kg/year)	0	
			Total GHG Difference (kg/year)	0	
Merrimack Val	ley				
605304	HAVERHILL- BRIDGE REPLACEMENT, H-12-007 & H- 12-025, BRIDGE STREET (SR 125) OVER THE MERRIMACK RIVER AND THE ABANDONED B&M RR (PROPOSED BIKEWAY)		No assumed impact/negligible impact on emissions	0	
606522	ANDOVER- BRIDGE REHABILITATION, A-09-036, I-495 OVER ST 28 (SB), A-09-037, I-495 OVER B&M AND MBTA, A-09-041, I-495 OVER ST 28 (NB)	Qualitative	No assumed impact/negligible impact on emissions	0	
608095	NORTH ANDOVER- CORRIDOR IMPROVEMENTS ON ROUTE 114, BETWEEN ROUTE 125 (ANDOVER STREET) & STOP & SHOP DRIVEWAY	Qualitative	RTP project included in the statewide model	0	
609392	ROWLEY- SAFETY IMPROVEMENTS AT ROUTE 1, CENTRAL AND GLEN STREETS	Qualitative	No assumed impact/negligible impact on emissions	0	Not enough information to quantify
609466	HAVERHILL- BRIDGE REPLACEMENT, H-12-040, I-495 (NB & SB) OVER MERRIMACK RIVER	Qualitative	No assumed impact/negligible impact on emissions	0	
Merrimack Val	ley		Total GHG Increase (kg/year)	0	
			Total GHG Reduction (kg/year)	0	
			Total GHG Difference (kg/year)	0	
Montachusett					
604499	LEOMINSTER- RECONSTRUCTION/ REHABILITATION ON ROUTE 12 (CENTRAL STREET), INCLUDING REHABILITATION OF L-08-022	Quantified	Quantified Decrease in Emissions from Bicycle and Pedestrian Infrastructure	-41,989	
609244	ASHBURNHAM- ROADWAY REHABILITATION ON ROUTE 101 SOUTH	Qualitative	Qualitative Decrease in Emissions	0	
609279	GARDNER- ROUNDABOUT CONSTRUCTION AT ELM STREET, PEARL STREET, CENTRAL STREET AND GREEN STREET	Qualitative	Qualitative Decrease in Emissions	0	



					STIP: 2021 - 2025 (D)
MassDot Project ID	MassDOT Project Description	GHG Analysis Type	GHG Impact Description	GHG CO2 Impact (kg/yr)	Additional Information
610731	FITCHBURG- LEOMINSTER- PAVEMENT PRESERVATION AND RELATED WORK ON ROUTE 2	Qualitative	Qualitative Decrease in Emissions	0	
Montachusett			Total GHG Increase (kg/year)	0	
			Total GHG Reduction (kg/year)	-41,989	
			Total GHG Difference (kg/year)	-41,989	
Northern Middle	esex				
605966	LOWELL- RECONSTRUCTION & RELATED WORK ON VFW HIGHWAY	Qualitative	No assumed impact/negligible impact on emissions	0	
610725	CHELMSFORD- INTERSTATE PRESERVATION ON I- 495	Qualitative	No assumed impact/negligible impact on emissions	0	
Northern Middle	esex		Total GHG Increase (kg/year)	0	
			Total GHG Reduction (kg/year)	0	
			Total GHG Difference (kg/year)	0	
Old Colony					
606002	DUXBURY- SIGNAL INSTALLATION @ ROUTE 3 (NB & SB) RAMPS & ROUTE 3A (TREMONT STREET)	Quantified	Quantified Decrease in Emissions from Traffic Operational Improvement	-52,659	
607818	BROCKTON- INTERSECTION IMPROVEMENTS AT LYMAN STREET/GROVE STREET/SUMMER STREET & REPLACEMENT OF GROVE STREET BRIDGE, B-25- 005, OVER SALISBURY PLAIN RIVER	Quantified	Quantified Decrease in Emissions from Traffic Operational Improvement	-1,269,815	
609440	ABINGTON- INTERSECTION IMPROVEMENTS AT HANCOCK STREET AND CHESTNUT STREET	Quantified	Quantified Decrease in Emissions from Traffic Operational Improvement	-692,501	
Old Colony			Total GHG Increase (kg/year)	0	
			Total GHG Reduction (kg/year)	-2,014,974	
			Total GHG Difference (kg/year)	-2,014,974	
Pioneer Valley					



					STIP: 2021 - 2025 (D)
MassDot Project ID	MassDOT Project Description	GHG Analysis Type	GHG Impact Description	GHG CO2 Impact (kg/yr)	Additional Information
604136	MONSON- PALMER- BRIDGE REPLACEMENT, M-27- 007=P-01-007, STATE AVENUE OVER THE QUABOAG RIVER	Qualitative	No assumed impact/negligible impact on emissions	0	
608869	NORTHAMPTON- BRIDGE REPLACEMENT, N-19-068, OLD SPRINGFIELD ROAD OVER THE MILL RIVER	Qualitative	No assumed impact/negligible impact on emissions	0	
608881	LONGMEADOW- SPRINGFIELD- RESURFACING AND INTERSECTION IMPROVEMENTS ON LONGMEADOW STREET (ROUTE 5) AND CONVERSE STREET (0.84 MILES)	Quantified	Quantified Decrease in Emissions from Complete Streets Project	-3,410	Construction (YOE \$6,995,668 / 57.5 TEC / 25% / STBG
609286	NORTHAMPTON- DOWNTOWN COMPLETE STREETS CORRIDOR AND INTERSECTION IMPROVEMENTS ON MAIN STREET (ROUTE 9)	Qualitative	Qualitative Decrease in Emissions	0	To be calculated Construction (YOE \$16,633,075) 80 TEC / Pre 25%
610657	EASTHAMPTON- NORTHAMPTON- INSTALLATION OF A SHARED-USE PATH ALONG MOUNT TOM ROAD FROM THE MANHAN TRAIL TO ATWOOD DRIVE	Qualitative	Qualitative Decrease in Emissions	0	To be Quantified in future TIP
610768	WESTHAMPTON- BRIDGE MAINTENANCE, W-27-028, PERRY HILL ROAD OVER NORTH BROOK OF MANHAN RIVER	Qualitative	No assumed impact/negligible impact on emissions	0	
Pioneer Valley			Total GHG Increase (kg/year)	0	
			Total GHG Reduction (kg/year)	-3,410	
			Total GHG Difference (kg/year)	-3,410	
Southeastern I	Mass				
606527	NEW BEDFORD- SUPERSTRUCTURE REPLACEMENT, N-06-020, I-195 (EB & WB) RAMP C & F OVER ST 18, COUNTY STREET, STATE STREET, MASS COASTAL RAILROAD, PURCHASE STREET, WELD STREET, INCLUDES REPLACING N-06-046, I- 195 (EB) RAMP F OVER WELD STREET	Qualitative	No assumed impact/negligible impact on emissions	0	
607440	MATTAPOISETT- CORRIDOR IMPROVEMENTS AND RELATED WORK ON MAIN STREET, WATER STREET, BEACON STREET AND MARION ROAD.	Qualitative	No assumed impact/negligible impact on emissions	0	
608049	FALL RIVER- CORRIDOR IMPROVEMENTS ON ROUTE 79/DAVOL STREET	Qualitative	Qualitative Increase in Emissions	0	Analysis to be performed.



					STIP: 2021 - 2025 (D)
MassDot Project ID	MassDOT Project Description	GHG Analysis Type	GHG Impact Description	GHG CO2 Impact (kg/yr)	Additional Information
608616	TAUNTON- BRIDGE REPLACEMENT, T-01-024, SCADDING STREET OVER SNAKE RIVER	Qualitative	No assumed impact/negligible impact on emissions	0	
608750	PLAINVILLE- RECONSTRUCTION OF SOUTH STREET (ROUTE 1A), FROM SHARLENE LANE TO EVERETT STREET AND RELATED WORK	Qualitative	Qualitative Decrease in Emissions	0	Anticipating CMAQ Eligibility, Analysis to be performed.
610715	FREETOWN TO TAUNTON- GUIDE AND TRAFFIC SIGN REPLACEMENT ON A SECTION OF ROUTE 140	Qualitative	No assumed impact/negligible impact on emissions	0	
Southeastern	Mass		Total GHG Increase (kg/year)	0	
			Total GHG Reduction (kg/year)	0	
			Total GHG Difference (kg/year)	0	
Statewide					
608567	PEABODY- IMPROVEMENTS AT ROUTE 114 AT SYLVAN STREET, CROSS STREET, NORTHSHORE MALL, LORIS ROAD, ROUTE 128 INTERCHANGE AND ESQUIRE DRIVE		No assumed impact/negligible impact on emissions	0	
609377	DISTRICT 3- STORMWATER IMPROVEMENTS AT VARIOUS LOCATIONS ON THE CHARLES RIVER		No assumed impact/negligible impact on emissions	0	
610714	PLYMOUTH TO BRAINTREE- GUIDE AND TRAFFIC SIGN REPLACEMENT ON A SECTION OF ROUTE 3		No assumed impact/negligible impact on emissions	0	
610719	BURLINGTON TO TYNGSBOROUGH- PAVEMENT PRESERVATION ON ROUTE 3		No assumed impact/negligible impact on emissions	0	
610721	HARDWICK- NEW BRAINTREE- WARE- RESURFACING OF ROUTE 32		No assumed impact/negligible impact on emissions	0	
610771	DISTRICT 5- SYSTEMATIC BRIDGE PRESERVATION ALONG I-95		No assumed impact/negligible impact on emissions	0	
610772	DISTRICT 4- SYSTEMATIC BRIDGE PRESERVATION		No assumed impact/negligible impact on emissions	0	
610773	DISTRICT 3- SYSTEMATIC BRIDGE MAINTENANCE AT VARIOUS LOCATIONS		No assumed impact/negligible impact on emissions	0	
610774	DISTRICT 2- SYSTEMATIC BRIDGE MAINTENANCE AT VARIOUS LOCATIONS		No assumed impact/negligible impact on emissions	0	
610775	DISTRICT 1- SYSTEMATIC BRIDGE MAINTENANCE AT VARIOUS LOCATIONS		No assumed impact/negligible impact on emissions	0	



					STIP: 2021 - 2025 (D)
MassDot Project ID	MassDOT Project Description	GHG Analysis Type	GHG Impact Description	GHG CO2 Impact (kg/yr)	Additional Information
610796	STATEWIDE- INTELLIGENT TRANSPORTATION SYSTEMS (YEAR 2025)		No assumed impact/negligible impact on emissions	0	
610797	DISTRICT 1- ADA RETROFITS AT VARIOUS LOCATIONS (2025)		No assumed impact/negligible impact on emissions	0	
S10689	Award Adjustments, change orders, etc. (FFY 2025)		No assumed impact/negligible impact on emissions	0	
S10698	State Planning and Research Work Program I (SPR I), Planning (FFY 2026)		No assumed impact/negligible impact on emissions	0	
S10699	State Planning and Research Work Program II (SPR II), Research (FFY 2026)		No assumed impact/negligible impact on emissions	0	
S10708	Metropolitan Planning (FFY 2026 UPWPs) - PL		No assumed impact/negligible impact on emissions	0	
S10712	Metropolitan Planning (FFY 2026 UPWPs) - SPR		No assumed impact/negligible impact on emissions	0	
S10730	Recreational Trails (FFY 2025)		No assumed impact/negligible impact on emissions	0	
S10735	Railroad Grade Crossings (FFY 2025)		No assumed impact/negligible impact on emissions	0	
S10740	SRTS Education (FFY 2025)		No assumed impact/negligible impact on emissions	0	
S10745	Transit Grant Program (FFY 2025)		No assumed impact/negligible impact on emissions	0	
S10776	ABP GANS FFY 2025		No assumed impact/negligible impact on emissions	0	
S10789	Safe Routes to School (SRTS) Infrastructure FFY 2025		No assumed impact/negligible impact on emissions	0	
Statewide			Total GHG Increase (kg/year)	0	
			Total GHG Reduction (kg/year)	0	
			Total GHG Difference (kg/year)	0	
	2028	5	Total GHG Increase (kg/year)	231,126	
			Total GHG Reduction (kg/year)	-3,829,085	



					STIP: 2021 - 2025 (D)
MassDot Project ID	MassDOT Project Description	GHG Analysis Type	GHG Impact Description	GHG CO2 Impact (kg/yr)	Additional Information
			Total GHG Difference (kg/year)	-3,597,959	
2021 - 2025			Total GHG Increase (kg/year)	479,541	
			Total GHG Reduction (kg/year)	-23,227,311	
			Total GHG Difference (kg/year)	-22,747,770	

APPENDIX A: Air Quality Conformity Determination

AIR QUALITY CONFORMITY DETERMINATION

Massachusetts Department of Transportation (MassDOT) and the Metropolitan Planning Organizations (MPOs)

This report documents the latest air quality conformity determination for the 1997 ozone National Ambient Air Quality Standards (NAAQS) in the Commonwealth of Massachusetts. It covers the applicable conformity requirements according to the latest regulations, regional designation status, legal considerations, and federal guidance. Further details and background information are provided below:

Introduction

The 1990 Clean Air Act Amendments (CAAA) require metropolitan planning organizations within nonattainment and maintenance areas to perform air quality conformity determinations prior to the approval of Long-Range Transportation Plans (LRTPs) and Transportation Improvement Programs (TIPs), and at such other times as required by regulation. Clean Air Act (CAA) section 176(c) (42 U.S.C. 7506(c)) requires that federally funded or approved highway and transit activities are consistent with ("conform to") the purpose of the State Implementation Plan (SIP). Conformity to the purpose of the SIP means that means Federal Highway Administration (FHWA) and Federal Transit Administration (FTA) funding and approvals are given to highway and transit activities that will not cause or contribute to new air quality violations, worsen existing violations, or delay timely attainment of the relevant NAAQS or any interim milestones (42 U.S.C. 7506(c)(1)). EPA's transportation conformity rules establish the criteria and procedures for determining whether metropolitan transportation plans, transportation improvement programs (TIPs), and federally supported highway and transit projects conform to the SIP (40 CFR Parts 51.390 and 93).

A nonattainment area is one that the U.S. Environmental Protection Agency (EPA) has designated as not meeting certain air quality standards. A maintenance area is a nonattainment area that now meets the standards and has been re-designated as maintaining the standard. A conformity determination is a demonstration that plans, programs, and projects are consistent with the State Implementation Plan (SIP) for attaining the air quality standards. The CAAA requirement to perform a conformity determination ensures that federal approval and funding go to transportation activities that are consistent with air quality goals.

Legislative and Regulatory Background

The entire Commonwealth of Massachusetts was previously classified as nonattainment for ozone, and was divided into two nonattainment areas. The Eastern Massachusetts ozone nonattainment area included Barnstable, Bristol, Dukes, Essex, Middlesex, Nantucket, Norfolk, Plymouth, Suffolk, and Worcester counties. Berkshire, Franklin, Hampden, and Hampshire counties comprised the Western Massachusetts ozone nonattainment area. With these classifications, the 1990 Clean Air Act Amendments (CAAA) required the Commonwealth to reduce its emissions of volatile organic compounds (VOCs) and nitrogen oxides (NOx), the two major precursors to ozone formation to achieve attainment of the ozone standard.

The 1970 Clean Air Act defined a one-hour national ambient air quality standard (NAAQS) for ground-level ozone. The 1990 CAAA further classified degrees of nonattainment of the one-hour standard based on the severity of the monitored levels of the pollutant. The entire commonwealth of Massachusetts was classified as being in serious nonattainment for the one-hour ozone standard, with a required attainment date of 1999. The attainment date was later extended, first to 2003 and a second time to 2007.

In 1997, the EPA proposed a new, eight-hour ozone standard that replaced the one- hour standard, effective June 15, 2005. Scientific information had shown that ozone could affect human health at lower levels, and over longer exposure times than one hour. The new standard was challenged in court, and after a lengthy legal battle, the courts upheld it. It was finalized in June 2004. The eight-hour standard is 0.08 parts per million, averaged over eight hours and not to be exceeded more than once per year. Nonattainment areas were again further classified based on the severity of the eight-hour values. Massachusetts as a whole was classified as being in moderate nonattainment for the eight-hour standard, and was separated into two nonattainment areas—Eastern Massachusetts and Western Massachusetts.

In March 2008, EPA published revisions to the eight-hour ozone NAAQS establishing a level of 0.075 ppm, (March 27, 2008; 73 FR 16483). In 2009, EPA announced it would reconsider this standard because it fell outside of the range recommended by the Clean Air Scientific Advisory Committee. However, EPA did not take final action on the reconsideration so the standard would remain at 0.075 ppm.

After reviewing data from Massachusetts monitoring stations, EPA sent a letter on December 16, 2011 proposing that only Dukes County would be designated as nonattainment for the new proposed 0.075 ozone standard. Massachusetts concurred with these findings.

On May 21, 2012, (77 FR 30088), the final rule was published in the Federal Register, defining the 2008 NAAQS at 0.075

ppm, the standard that was promulgated in March 2008. A second rule published on May 21, 2012 (77 FR 30160), revoked the 1997 ozone NAAQS to occur one year after the July 20, 2012 effective date of the 2008 NAAQS.

Also on May 21, 2012, the air quality designations areas for the 2008 NAAQS were published in the Federal Register. In this Federal Register, the only area in Massachusetts that was designated as nonattainment is Dukes County. All other Massachusetts counties were designated as attainment/unclassified for the 2008 standard. On March 6, 2015, (80 FR 12264, effective April 6, 2015) EPA published the Final Rulemaking, "Implementation of the 2008 National Ambient Air Quality Standards (NAAQS) for Ozone: State Implementation Plan Requirements; Final Rule." This rulemaking confirmed the removal of transportation conformity to the 1997 Ozone NAAQS.

However, on February 16, 2018, the United States Court of Appeals for the District of Columbia Circuit in *South Coast Air Quality Mgmt. District v. EPA* ("*South Coast II*," 882 F.3d 1138) held that transportation conformity determinations must be made in areas that were either nonattainment or maintenance for the 1997 ozone NAAQS and attainment for the 2008 ozone NAAQS when the 1997 ozone NAAQS was revoked. These conformity determinations are required in these areas after February 16, 2019. On November 29, 2018, EPA issued Transportation Conformity Guidance for the South Coast II Court Decision (EPA-420-B-18-050, November 2018) that addresses how transportation conformity determinations can be made in areas. According to the guidance, both Eastern and Western Massachusetts, along with several other areas across the country, are now defined as "orphan nonattainment areas" – areas that were designated as nonattainment for the 1997 ozone NAAQS in EPA's original designations rule for this NAAQS (77 FR 30160, May 21, 2012).

Martha's Vineyard (Dukes County) was the only Massachusetts region which remained an ozone non-attainment area under the 2008 NAAQS, and it is also classified as an "isolated rural area" related to the Standards. As such, for transportation improvement programs composed entirely of exempt projects (40 CFR 93.126), an air quality conformity analysis and determination is also not required.

Martha's Vineyard / Dukes County has historically programmed – and continues to program – in its TIP only "Exempt" transportation projects as defined in 40 CFR 93.126, so both the current FFY 2020-24 Transportation Improvement Program and the 2020- 2040 Regional Transportation Plan do not require an air quality conformity analysis or determination for the 2008 NAAQS.

Current Conformity Determination

After 2/16/19, as a result of the court ruling and the subsequent federal guidance, transportation conformity for the 1997 NAAQS – intended as an "anti-backsliding" measure – now applies to both of Massachusetts' orphan areas. Therefore, a conformity determination was made for the 1997 ozone NAAQS on the 2020-2040 Regional Transportation Plans. This latest conformity determination was finalized in July 2019 following each MPO's previous endorsement of their long range transportation plan, and approved by our FHWA and FTA partners on October 15, 2019.

The transportation conformity regulation at 40 CFR 93.109 sets forth the criteria and procedures for determining conformity. The conformity criteria for TIPs and RTPs include: latest planning assumptions (93.110), latest emissions model (93.111), consultation (93.112), transportation control measures (93.113(b) and (c), and emissions budget and/or interim emissions (93.118 and/or 93.119).

For the 1997 ozone NAAQS areas, transportation conformity for TIPs and RTPs for the 1997 ozone NAAQS can be demonstrated without a regional emissions analysis, per 40 CFR 93.109(c). This provision states that the regional emissions analysis requirement applies one year after the effective date of EPA's nonattainment designation for a NAAQS and until the effective date of revocation of such NAAQS for an area. The 1997 ozone NAAQS revocation was effective on April 6, 2015, and the *South Coast II* court upheld the revocation. As no regional emission analysis is required for this conformity determination, there is no requirement to use the latest emissions model, or budget or interim emissions tests.

Therefore, transportation conformity for the 1997 ozone NAAQS for the FFY 2021-2025 Transportation Improvement Programs and 2020-2040 Regional Transportation Plans can be demonstrated by showing that remaining requirements in Table 1 in 40 CFR 93.109 have been met. These requirements, which are laid out in Section 2.4 of EPA's guidance and addressed below, include:

- Latest planning assumptions (93.110)
- Consultation (93.112)
- Transportation Control Measures (93.113)
- Fiscal Constraint (93.108)

Latest Planning Assumptions:

The use of latest planning assumptions in 40 CFR 93.110 of the conformity rule generally apply to regional emissions

analysis. In the 1997 ozone NAAQS areas, the use of latest planning assumptions requirement applies to assumptions about transportation control measures (TCMs) in an approved SIP (See following section on Timely Implementation of TCMs).

Consultation:

The consultation requirements in 40 CFR 93.112 were addressed both for interagency consultation and public consultation. Interagency consultation was conducted with FHWA, FTA, US EPA Region 1, MassDEP, and the other Massachusetts MPOs, with the most recent conformity consultation meeting held on March 6, 2019 (this most recent meeting focused on understanding the latest conformity-related court rulings and resulting federal guidance). This ongoing consultation is conducted in accordance with the following:

- Massachusetts' Air Pollution Control Regulations 310 CMR 60.03 "Conformity to the State Implementation Plan of Transportation Plans, Programs, and Projects Developed, Funded or Approved Under Title 23 USC or the Federal Transit Act"
- The Commonwealth of Massachusetts Memorandum of Understanding by and between Massachusetts Department of Environmental Protection, Massachusetts Executive Office of Transportation and Construction, Massachusetts Metropolitan Planning Organizations concerning <u>the conduct of transportation-air quality planning in the development</u> <u>and implementation of the state implementation plan</u>" (note: this MOU is currently being updated)

Public consultation was conducted consistent with planning rule requirements in 23 CFR 450 through the Commonwealth's ten Metropolitan Planning Organizations (MPOs) and three Transportation Planning Organizations (TPOs.)

Title 23 CFR Section 450.324 and 310 CMR 60.03(6)(h) requires that the development of the TIP, RTP, and related certification documents provide an adequate opportunity for public review and comment. Section 450.316(b) also establishes the outline for MPO public participation programs. Each MPO's Public Participation Plan was formally adopted by their respective board and ensures that the public will have access to the TIP/RTP and all supporting documentation, provides for public notification of the availability of the TIP/RTP and the public's right to review the document and comment thereon, and provides a 21-day public review and comment period prior to the adoption of the TIP/RTP and related certification documents.

Timely Implementation of Transportation Control Measures:

Transportation Control Measures (TCMs) have been required in the SIP in revisions submitted to EPA in 1979 and 1982. All SIP TCMs have been accomplished through construction or through implementation of ongoing programs. All of the projects have been included in the Region's Transportation Plan (present of past) as recommended projects or projects requiring further study.

DEP submitted to EPA its strategy of programs to show Reasonable Further Progress of a 15% reduction of VOCs in 1996 and the further 9% reduction of NOx toward attainment of the National Ambient Air Quality Standards (NAAQS) for ozone in 1999. Within that strategy there are no specific TCM projects. The strategy does call for traffic flow improvements to reduce congestion and, therefore, improve air quality. Other transportation-related projects that have been included in the SIP control strategy are listed below:

- Enhanced Inspection and Maintenance Program
- California Low Emission Vehicle Program
- Reformulated Gasoline for On- and Off-Road Vehicles
- Stage II Vapor Recovery at Gasoline Refueling Stations
- Tier I Federal Vehicle Standards

Fiscal Constraint:

Transportation conformity requirements in 40 CFR 93.108 state that TIPs and transportation plans and must be fiscally constrained consistent with DOT's metropolitan planning regulations at 23 CFR part 450. The FFY 2021-2025 State Transportation Improvement Program and the 2020-2040 Regional Transportation Plans are fiscally constrained, as demonstrated in this STIP document and each respective MPO's TIPs and RTPs.

As of April 22, 2002, the cities of Worcester, Springfield, and Lowell were re-designated as being in attainment for carbon monoxide (CO) with an EPA-approved limited maintenance plan. In areas with approved limited maintenance plans, federal actions requiring conformity determinations under the transportation conformity rule are considered to satisfy the "budget test" (as budgets are treated as not constraining in these areas for the length of the initial maintenance period). Any future required "project level" conformity determinations for projects located within this community will continue to use a "hot-spot" analysis to assure that any new transportation projects in this CO attainment area do not cause or contribute to carbon monoxide non-

attainment.

In summary and based upon the entire process described above, the Commonwealth prepared a conformity determination for the 1997 Ozone NAAQS in accordance with EPA's and Massachusetts' latest conformity regulations and guidance, and received a conformity determination concurrence letter on October 15, 2019. This conformity determination process demonstrates that the FFY 2021-2025 State Transportation Improvement Program and the 2020-2040 Regional Transportation Plans meet the Clean Air Act and Transportation Conformity Rule requirements for the 1997 Ozone NAAQS, and have been prepared following all the guidelines and requirements of these rules during this time period.

Therefore, the implementation of the Commonwealth's FFY 2021-2025 State Transportation Improvement Program and the 2020-2040 Regional Transportation Plans are consistent with the air quality goals of, and in conformity with, the Massachusetts State Implementation Plan.

APPENDIX B: STIP Amendment/Adjustment Procedures

MassDOT State Transportation Improvement Program (STIP) Project Revision Definitions and Procedures

The STIP is a "living" document and is likely to be modified during the course of the year. The definitions and procedures outlined in this section are followed when project-based revisions to the STIP are necessary.

Definitions of STIP Revision Procedures

Amendment: A revision to the State Transportation Improvement Program (STIP) that requires public review and demonstration of financial constraint. The public process for a STIP amendment requires a publicly advertised 21-day public comment period and for MassDOT to address any public commentary prior to sending to the Federal Highway Administration (FHWA) and Federal Transit Administration (FTA) for review and approval.

Adjustment: A revision to the STIP that does not require a public process, but that is required to be included in a MassDOT STIP action with a demonstration of financial constraint for FHWA/FTA approval.

Administrative Modification: A revision to the STIP that is minor enough in nature to require neither a public process nor FHWA/FTA approval, but that does involve a notification to federal partners.

Type of Revision	Definition	Procedure	Notes
Major Project Cost Change	Increase or decrease of \$500,000 or greater for projects programmed under \$5,000,000 and greater than 10% of the total cost for projects programmed over \$5,000,000.	Amendment	The "increase" or "decrease" in cost is relative to the Total Federal Participating Cost (TFPC) of a project.
Minor Project Cost Change	Increase or decrease of \$499,999 or less for projects programmed under \$5,000,000 and less than 10% of the total cost for projects programmed over \$5,000,000.	Adjustment	See above.
Project Description Change	Change in the description of the project as it is listed in the STIP.	Adjustment or Administrative Modification	Project description changes are treated as administrative modifications or adjustments for minor changes (e.g. spelling errors, more detailed descriptions, adding mile-markers, etc.).
Major Project Scope Change	A revision to the project scope large enough to necessitate an additional review by MassDOT's Project Review Committee (PRC) – typically accompanied by major project cost change.	Amendment	In some cases, a major scope change will require the initiation of a new project through MassDOT's Project Initiation Form (PIF), and review/approval by PRC. This would require deactivation and removal of the currently programmed project.
Minor Project Scope Change	A minor revision to the project scope that does not significantly alter the original PRC-approved scope of work.	Adjustment	In many cases, changes in this category will also include a minor cost change.
Project Addition	The programming of a new project in any federal fiscal year of the active TIP.	Amendment or Adjustment	Project additions are treated as amendments if the project was not part of any previously approved STIP vetted through the public process. Project additions can be treated as adjustments in circumstances in which it has been vetted for the same programming year.

Highway Project STIP Revision Definitions and Procedures

Type of Revision	Definition	Procedure	Notes
Project Removal	The removal of a project in any federal fiscal year of the active TIP.	Amendment	Exception: if a project is removed from an active TIP or the STIP due to it being previously advanced/advertised, or is moved to the statewide list from a regional TIP, the action would be considered an adjustment.
Change in Funding Source	A change in the project's funding source, including federal and non- federal sources which fall within the project cost change revisions listed above.	Adjustment	Changes in funding sources for projects are permissible for advertisement purposes if the FHWA Division Office has been consulted.
Change in Additional Information	A change in any item listed in the "Additional Information" column of the STIP not covered in any other item listed here (e.g. earmark details, project proponent, etc.)	Administrative Modification	N/A
Change in Year of Programming	Moving a currently programmed project earlier or later than an originally programmed year.	Amendment	Changes to a project delivery schedule (advancement or delay) requires an amendment for the change in programmed FFY.

Type of Revision	Definition	Procedure	Notes
Major Project Cost Change	Increase or decrease of \$500,000 or greater for projects under \$5,000,000 and greater than 10% of the total cost for projects exceeding \$5,000,000.	Amendment	The "increase" or "decrease" in cost is relative to the combined federal and non-federal aid participating cost of the project.
Minor Project Cost Change	Increase or decrease of \$499,999 or less for projects under \$5,000,000 and less than 10% of the total cost for projects exceeding \$5,000,000.	Adjustment	See above.
Project Description Change	Change in the description of the project as it is listed in the STIP.	Adjustment or Administrative Modification	Project description changes are treated as administrative modifications or adjustments for minor changes (e.g. spelling errors, more detailed descriptions, etc.).
Major Project Scope Change	A revision to the project scope deemed large enough to require public review and comment (e.g. changing the number of stations)	Amendment	In many cases, changes in this category will also include a major cost change.
Minor Project Scope Change	A minor revision to the project scope that does not significantly alter the original scope of work (e.g. changes to the bus model for vehicle replacement projects).	Adjustment	In many cases, changes in this category will also include a minor cost change.
Project Addition	The programming of a new project in any federal fiscal year of the current TIP.	Amendment or Adjustment	Project additions are treated as amendments if the project was not part of any previously approved STIP that has been vetted through the public process. Can be treated as adjustments in circumstances in which it has been vetted for the same programming year.
Project Removal	The removal of a project in any federal fiscal year of the current TIP.	Amendment	Exception: if a project is removed from a TIP or the STIP due to it being previously advanced/advertised,or is moved to the statewide list from a regional TIP, the action would be considered an adjustment.

Type of Revision	Definition	Procedure	Notes
Change in Funding Source	Change in the funding source, including federal and non-federal sources that fall within project cost change revisions listed in the first two rows.	Adjustment	Changes in funding sources for projects are permissible for obligation purposes with written notice from the FTA Regional Office.
Change in Year of Programming	Moving a currently programmed project earlier or later than the originally programmed year.	Amendment or Adjustment	Note: Federal funds shall be programmed in the federal fiscal year in which the award will occur.
			Changes in year of programming are only treated as adjustments if they involve advancing federal funds to align with the year of the grant award.

Exceptions

Although MassDOT typically holds a 21-day public comment period for amendments, in the event of extenuating circumstances beyond the agency's control, the comment period may be shortened or waived in consultation with FHWA Division Office and/or the FTA Regional Office. Additionally, MassDOT may make exceptions to the procedures outlined above and treat amendments as adjustments and/or adjustments as administrative modifications, but these exceptions will also require coordination with and concurrence by MassDOT's federal partners and the affected MPO.

APPENDIX C: Operations and Maintenance

Note: Regional Transit Authorities (RTAs) and the MassDOT Highway Division Operations and Maintenance projections are preliminary and subject to change pending further analysis on financial impacts from the COVID-19 crisis.

	Statewi					
Program Group/Sub Group		Y 2020 Spending	Est SFY 2021 Spending	Est SFY 2022 Spending	Est SFY 2023 Spending	Est SFY 2024 Spending
Part 1: Non-Federal Aid						
Section I Non Federal Aid Maintenance Projects State Bondfunds						
01 ADA Retrofits		400.000	000.405		407.000	
New Sidewalks and Curbing	\$	420,000 \$	293,185 \$	164,376 \$	107,000 \$	-
Dileases (Dilea Dath Construction	¢	¢			- \$	
Bikeway/Bike Path Construction	\$	- \$	- \$	- \$	- \$	-
Bridge Maintenance	\$	39,324,927 \$	38,959,128 \$	24,125,304 \$	1,410,890 \$	
Bridge Maintenance - Deck Repairs	\$	7,040,079				
Bridge Maintenance - Joints	\$	2,268,109 \$				
Bridge Preservation	\$	2,159,068 \$				
Drawbridge Maintenance	\$	8,518,118 \$				
Painting - Structural	\$	4,528,133 \$			- \$	
Structures Maintenance	\$	9,359,197 \$				-
Hwy Reconstr - Added Capacity	\$	- \$	- \$	- \$	- \$	-
Vertical Construction (Ch 149)	\$	17,926,006 \$	6,450,984 \$	857,849 \$	179,309 \$	18,60
Traffic Signals	\$	2,042,604 \$	2,721,515 \$	2,860,681 \$	172,373 \$	-
Resurfacing Interstate	\$	552,075 \$	515,580 \$	- \$	- \$	-
Intelligent Transportation System	\$	- \$	- \$	- \$	- \$	-
		10.000.101	5 00 1 005	0.010.000	500.040	
Resurfacing	\$	19,962,121 \$				-
Resurfacing DOT Owned Non-Interstate	\$	26,879,378 \$	5,842,104 \$	2,106,256 \$	- \$	-
Catch Basin Cleaning	\$	2,151,262 \$	1,111,300 \$	501,927 \$	110,427 \$	5,30
Contract Highway Maintenance	\$	7,050,084 \$				
Crack Sealing	\$	4,214,790 \$				-
Drainage	\$	6,789,600 \$			786,621 \$	
Guard Rail & Fencing	\$	7,763,673 \$				6,00
Highway Sweeping	\$	1,118,337 \$				-
Landscaping	\$	1,924,872 \$				-
Mowing and Spraying	\$	1,856,821 \$				
Tree Trimming	\$	3,493,698 \$	2,440,704 \$	968,571 \$	- \$	
		I			· · · · · · · · · · · · · · · · · · ·	
Hwy Reconstr - No Added Capacity	\$	260,115 \$	0 \$	- \$	- \$	-
Roadway - Reconstr - Sidwalks and Curbing	\$	800,770 \$	75,350 \$	- \$	- \$	-
	· · · · · · · · · · · · · · · · · · ·	· · · · · · · · · · · · · · · · · · ·				
Electrical	\$	1,930,431 \$				-
Impact Attenuators	\$	1,071,866 \$				-
Lighting	\$	2,584,640 \$				-
Pavement Marking	\$	4,232,865 \$				-
Sign Installation/Upgrading	\$	507,263 \$				3,61
Structural Signing	\$	749,348 \$	582,358 \$	37,152 \$	- \$	-
	\$	70,086,955 \$	95,180,968 \$	95,180,968 \$	95,180,968 \$	95,180,96
		φ		φ	το,	
Nowing, Litter Mgmt, Sight Distance Clearing, Etc.	\$	35,993,727 \$	36,793,778 \$	36,793,778 \$	36,793,778 \$	36,793,77
		· · · · · · · · · · · · · · · · · · ·	· · · ·			

massDOT

			enditures within MPO boundaries			
Program Group/Sub Group	Est SF	Y 2020 Spending Est S	FY 2021 Spending Est SF	Y 2022 Spending Est SF	FY 2023 Spending Est SFY 2	2024 Spending
art 2: Federal Aid						
ection I Federal Aid Maintenance Projects						
1 ADA Retrofits lew Sidewalks and Curbing		440,400	.	¢.		
•	\$	443,406 \$	- \$	- \$	- \$	
2 Bicycles and pedestrians program bikeway/Bike Path Construction	¢	- \$	- \$	- \$	- \$	
	\$	- 5	- ⊅	- \$	- \$	
3 Bridge ridge Maintenance	\$	383,243 \$	1,142,641 \$	4,198,298 \$	1,164,413 \$	
ridge Maintenance - Deck Repairs	\$	- \$	- \$	- \$	- \$	
ridge Maintenance - Joints	\$	- \$	- \$	- \$	- \$	
ridge Preservation	\$	3,023 \$	- \$	- \$	- \$	
rawbridge Maintenance	\$	- \$	- \$	- \$	- \$	
ainting - Structural	\$	1,969,292 \$	1,460,000 \$	3,665,397 \$	552,819 \$	
Structures Maintenance	\$	2,789,240 \$	436,363 \$	- \$	- \$	
14 Capacity		, - +		· · · · · · · · · · · · · · · · · · ·	· ·	
lwy Reconstr - Added Capacity	\$	- \$	- \$	- \$	- \$	
5 Facilities		· · · · · · · · · · · · · · · · · · ·			•	
/ertical Construction (Ch 149)	\$	- \$	- \$	- \$	- \$	
7 Intersection Improvements						
raffic Signals	\$	1,614 \$	- \$	- \$	- \$	
8 Interstate Pavement						
esurfacing Interstate	\$	- \$	- \$	- \$	- \$	
9 Intelligent Transportation Systems Program						
ntelligent Transportation System	\$	- \$	- \$	- \$	- \$	
0 Non interstate DOT Pavement Program						
esurfacing	\$	- \$	- \$	- \$	- \$	
esurfacing DOT Owned Non-Interstate	\$	- \$	- \$	- \$	- \$	
1 Roadway Improvements						
atch Basin Cleaning	\$	- \$	- \$	- \$	- \$	
contract Highway Maintenance	\$	- \$	- \$	- \$	- \$	
crack Sealing	\$	- \$	- \$	- \$	- \$	
Drainage	\$	1,094,755 \$	100,428 \$	- \$	- \$	
Suard Rail & Fencing	\$	4,465 \$	- \$	- \$	- \$	
lighway Sweeping	\$	- \$	- \$	- \$	- \$	
andscaping	\$	- \$	- \$	- \$	- \$	
Nowing and Spraying	\$	- \$	- \$	- \$	- \$	
ree Trimming	\$	- \$	- \$	- \$	- \$	
2 Roadway Reconstruction						
wy Reconstr - No Added Capacity	\$	- \$	- \$	- \$	- \$	
oadway - Reconstr - Sidwalks and Curbing	\$	- \$	- \$	- \$	- \$	
Safety Improvements ectrical	\$	- \$	- \$	- \$	- \$	
npact Attenuators	\$	- \$			· · · · · · · · · · · · · · · · · · ·	
ghting	\$	- \$ 2,901,734 \$	- \$ 8,319,378 \$	- \$ 3,558,534 \$	- \$ 1,463,571 \$	
avement Marking	\$	307,830 \$	5,000 \$			
ign Installation/Upgrading	\$	2,035,208 \$	1,179,771 \$	- \$		
Structural Signing	\$	3,287,370 \$	928,269 \$	- \$		
Section I Total:	\$	15,221,180 \$	928,209 \$ 13,571,850 \$	- Þ 11,422,230 \$	- \$ 3,180,803 \$	

Grand Total Federal Aid:	\$ 15,221,180 \$	13,571,850 \$	11,422,230 \$



3,180,803 \$

			ance Expenditures as of May 2020 Ind District Contracts			
Program Group/Sub Group	Est SF	Y 2020 Spending	Est SFY 2021 Spending	Est SFY 2022 Spending	Est SFY 2023 Spending	Est SFY 2024 Spending
Part 1: Non-Federal Aid					, ,	
Section I Non Federal Aid Maintenance Projects State Bondfunds						
11 ADA Retrofits						
New Sidewalks and Curbing	\$	420,000 \$	S 293,185 \$	5 164,376 \$	107,000 \$	
Bikeway/Bike Path Construction	\$	- \$	5 - 19	5 - \$	- \$	
Bridge Maintenance	\$	37,606,513 \$	32,094,009	6 16,336,728 \$	1,182,867 \$	
ridge Maintenance - Deck Repairs	\$	7,040,079 \$	5 7,977,598 \$	5 7,292,759 \$	1,125,554 \$	
ridge Maintenance - Joints	\$	2,268,109 \$	5 1,683,478 \$	5 1,836,522 \$	- \$	
ridge Preservation	\$	1,008,764 \$	\$ 2,080,000	5 1,010,085 \$	- \$	
rawbridge Maintenance	\$	8,518,118 \$	5 4,641,889 \$	- \$	- \$	
ainting - Structural	\$	4,019,495 \$	6 4,078,695	5 1,265,580 \$	- \$	
tructures Maintenance	\$	7,085,818 \$				
wy Reconstr - Added Capacity	\$	- \$	5 - 1	\$ - \$	- \$	
ertical Construction (Ch 149)	\$	5,778,990 \$	S 2,450,984 \$	857,849 \$	179,309 \$	18,
raffic Signals	\$	2,042,604 \$	5 2,721,515 S	5 2,860,681 \$	172,373 \$	
	V	2,042,004	2,721,010	Σ,000,001 φ	112,010	
esurfacing Interstate	\$	- \$; - s	- \$	- \$	
telligent Transportation System	\$	- \$	5 - 4	5 - \$	- \$	
esurfacing	\$	19,962,121 \$	5,964,095	5 2,210,398 \$	566,316 \$	
esurfacing DOT Owned Non-Interstate	\$	26,129,378 \$				
	Ψ	20,120,010 0	1,000,010	Σ,100,230 Φ	•	
atch Basin Cleaning	\$	2,151,262 \$	5 1,111,300	501,927 \$	110,427 \$	5
ontract Highway Maintenance	\$	7,050,084 \$				
		4,214,790 \$				
rack Sealing	\$					
rainage	\$	6,789,600 \$				
uard Rail & Fencing	\$	7,763,673 \$				
ighway Sweeping	\$	1,118,337 \$				
andscaping	\$	1,924,872 \$				
lowing and Spraying	\$	1,856,821 \$				
ree Trimming	\$	3,493,698 \$	S 2,440,704	968,571 \$	- \$	
wy Reconstr - No Added Capacity	\$	260,115 \$	S 0 \$	- \$	- \$	
oadway - Reconstr - Sidwalks and Curbing	\$	800,770 \$				
					· ·	
ectrical	\$	1,930,431 \$				
npact Attenuators	\$	1,071,866 \$				
ghting	\$	2,584,640 \$				
avement Marking	\$	4,232,865 \$				
ign Installation/Upgrading	\$	507,263 \$				3
ructural Signing	\$	749,348 \$	5 582,358	37,152 \$	- \$	
	\$	70,086,955 \$	95,180,968	5	95,180,968 \$	95,180
Jowing Litter Mamt Sight Distance Clearing Etc.	۲ د	25 000 707		36 703 770 Å	۵ <u>۲</u> ۲۰۵ کر ۱۹	05 30 105 30
lowing, Litter Mgmt, Sight Distance Clearing, Etc.	\$	35,993,727 \$	S 36,793,778	36,793,778 \$	36,793,778 \$	36,793

massDOT

		Operating and Maintenance Exp Statewide and Dist				
Program Group/Sub Group	Est SF		SFY 2021 Spending	Est SFY 2022 Spending	Est SFY 2023 Spending	Est SFY 2024 Spending
art 2: Federal Aid		.				
ection I Federal Aid Maintenance Projects						
ADA Retrofits						
ew Sidewalks and Curbing	\$	443,406 \$	- \$	- \$	- \$	
2 Bicycles and pedestrians program						
ikeway/Bike Path Construction	\$	- \$	- \$	- \$	- \$	
3 Bridge						
ridge Maintenance	\$	- \$	244,314 \$	1,967,231 \$	941,306 \$	
ridge Maintenance - Deck Repairs	\$	- \$	- \$	- \$	- \$	
ridge Maintenance - Joints	\$	- \$	- \$	- \$	- \$	
ridge Preservation	\$	- \$	- \$	- \$	- \$	
rawbridge Maintenance	\$	- \$	- \$	- \$	- \$	
ainting - Structural	\$	150,000 \$	1,460,000 \$	3,665,397 \$	552,819 \$	
tructures Maintenance	\$	966,770 \$	129,306 \$	- \$	- \$	
4 Capacity						
wy Reconstr - Added Capacity	\$	- \$	- \$	- \$	- \$	
5 Facilities						
ertical Construction (Ch 149)	\$	- \$	- \$	- \$	- \$	
7 Intersection Improvements						
raffic Signals	\$	1,614 \$	- \$	- \$	- \$	
Interstate Pavement						
esurfacing Interstate	\$	- \$	- \$	- \$	- \$	
Intelligent Transportation Systems Program						
telligent Transportation System	\$	- \$	- \$	- \$	- \$	
) Non interstate DOT Pavement Program						
esurfacing	\$	- \$	- \$	- \$	- \$	
esurfacing DOT Owned Non-Interstate	\$	- \$	- \$	- \$	- \$	
I Roadway Improvements						
atch Basin Cleaning	\$	- \$	- \$	- \$	- \$	
ontract Highway Maintenance	\$	- \$	- \$	- \$	- \$	
rack Sealing	\$	- \$	- \$	- \$	- \$	
rainage	\$	- \$	- \$	- \$	- \$	
uard Rail & Fencing	\$	- \$	- \$	- \$	- \$	
ighway Sweeping	\$	- \$	- \$	- \$	- \$	
andscaping	\$	- \$	- \$	- \$	- \$	
lowing and Spraying	\$	- \$	- \$	- \$	- \$	
ree Trimming	\$	- \$	- \$	- \$	- \$	
2 Roadway Reconstruction			·			
wy Reconstr - No Added Capacity	\$	- \$	- \$	- \$	- \$	
oadway - Reconstr - Sidwalks and Curbing	\$	- \$	- \$	- \$	- \$	
3 Safety Improvements			•	· · · · · · · · · · · · · · · · · · ·	· · · · · · · · · · · · · · · · · · ·	
ectrical	\$	- \$	- \$	- \$	- \$	
pact Attenuators	\$	- \$	- \$	- \$	- \$	
ghting	\$	- \$	- \$	- \$	- \$	
avement Marking	\$	232,441 \$	- \$	- \$	- \$	
ign Installation/Upgrading	\$	443,974 \$	- \$	- \$	- \$	
tructural Signing	\$	1,413,614 \$	928,269 \$	- \$	- \$	
Section I Total:	\$	3,651,818 \$	2,761,888 \$	5,632,629 \$	1,494,125 \$	

Grand Total Federal Aid: \$ 3,651,818 \$ 2,761,888 \$ 5,632,629 \$				
	Grand Total Federal Aid:	\$ 3,651,818 \$	2,761,888 \$	5,632,629 \$



1,494,125 \$

Old Colony MPO

Operations and Maintenance Summary Table

For the Brockton Area Transit Authority

The numbers below represent actual numbers for the previous year, the current year budget/forecast approved by the RTA Advisory Board, and Projections for the out-years as used in the Program Preview meetings with the State. The figures provided in the below table are estimates and a forecast of projected funds necessary to meet the operating needs of the regional transit authority.

Operating Revenue		Previous		Draft		Year Two		Year Three		Year Four		Year Five	
		2019		2020		2021		2022		2023		2024	
Farebox	\$	2,802,500	\$	2,965,000	\$	3,039,125	\$	3,115,103	\$	3,192,981	\$	3,272,805	
Section 5307	\$	2,085,921	\$	2,068,506	\$	2,120,219	\$	2,173,224	\$	2,227,555	\$	2,283,244	
Section 5311													
CMAQ/TDM													
Fully Funded *	\$	1,136,000	\$	1,122,000	\$	1,150,050	\$	1,178,801	\$	1,208,271	\$	1,238,478	
MassDOT Discretionary Grant	\$	13,000	\$	235,625	\$	-	\$	-	\$	-	\$	-	
Community Transit Grant	\$	80,000	\$	80,000									
Auxiliary Revenue	\$	268,500	\$	220,000	\$	225,500	\$	231,138	\$	236,916	\$	242,839	
Interest Income	\$	60,000	\$	45,000	\$	46,125	\$	47,278	\$	48,460	\$	49,672	
State Contract Assistance **	\$	6,983,107	\$	7,192,500	\$	7,372,313	\$	7,556,620	\$	7,745,536	\$	7,939,174	
Local Assessment	\$	2,998,608	\$	3,123,573	\$	3,201,662	\$	3,281,704	\$	3,363,746	\$	3,447,840	
TOTAL	\$	16,427,636	\$	17,052,204	\$	17,154,993	\$	17,583,868	\$	18,023,465	\$	18,474,052	
Operating Expenses ***		Previous		Draft		Year Two	•	Year Three		Year Four		Year Five	
		2019		2020		2021		2022		2023		2024	
TOTAL (See Description Below)	\$	16,427,636	\$	17,052,204	\$	17,154,993	\$	17,583,868	\$	18,023,465	\$	18,474,052	

Footnotes:

* Fully funded refers to contract work often to Human Service Agencies

** Operating assistance provided by the State

*** Description of Operating Expenses: Salaries and Wages; Fringe Benefits; Legal, Accounting and Professional Services; Promotion/Marketing; Insurance; Equipment Leases and Rentals; Real Property Leases and Rentals; Non-capitalized Maintenance/Repair; Fuel costs; Tire costs; Office Supplies and Equipment; Interest Expense; Utilities; Management Fees; Travel and Training; and Other miscellaneous expense items.

BRTA Financial Capacity Assessment

An assessment of financial capacity has been made of the transit projects programmed for the Berkshire Regional Transit Authority in this TIP. It is determined that the BRTA has the financial capacity to carry out the programmed projects, based upon the following facts and assumptions:

1. BRTA services are supported by revenues from the following sources:

Federa	I -	11.52%
State	-	78.43%
Local	-	5.27%
Fares	-	3.98%
Other	-	0.80%
Total	-	100.00%

BRTA Operations and Maintenance Summary

State Fiscal Year 2020

The numbers below represent actual numbers for the previous year, the current year budget/forecast approved by the BRTA Advisory Board, and Projections for the out-years. These numbers indicate that there are sufficient revenues projected to meet the operating needs of the area transit authority.

Operating Revenue	Previous	Current	Yr. Two	Yr. Three	
	2019	2020	2021	2022	
Farebox	778,931	737,716	774,602	774,602	
Section 5307	1,792,274	1,834,227	1,870,912	1,870,912	
Section 5311	301,336	301,336	301,336	301,336	
CMAQ/TDM	0	0			
Fully Funded *	10,908,298	11,501,286	11,731,311	11,731,311	
Job Access/Reverse Commute	51,150	0	0	0	
New Freedom	0	0	0	0	
Advertising	50,000	35,000	35,000	35,000	
Interest Income	20,546	15,000	10,000	10,000	
Rental Income	56,319	56,319	56,319	56,319	
State Contract Assistance including discretionary grant from MassDOT**	2,554,954	3,033,696	3,033,696	3,033,696	
Local Assessment	950,925	974,699	999,066	1,024,043	
Other: (Define)	73,116	42,386	42,000	42,000	
TOTAL	17,537,849	18,531,665	18,854,242	18,879,219	

BRTA Operations and Maintenance Summary

Operating Expenses ***	Previous	Current	Yr. Two	Yr. Three	
	2019	2020	2021	2022	
TOTAL (See Description Below)	17,537,849	18,531,665	18,854,242	18,879,219	

State Fiscal Year 2020

Footnotes:

* Fully funded refers to contract work often to Human Service

Agencies

** Operating assistance provided by the State

*** Description of Operating Expenses: Salaries and Wages; Fringe Benefits; Legal, Accounting and Professional Services; Promotion/Marketing; Insurance; Equipment Leases and Rentals; Real Property Leases and Rentals; Non-capitalized Maintenance/Repair; Fuel costs; Tire costs; Office Supplies and Equipment; Interest Expense; Utilities; Management Fees; Travel and Training; and Other miscellaneous expense items.

2. While federal, state and local sources of funding are limited, they are presently adequate to support existing levels of service provided by the BRTA through 2020.

3. Current assets offset current liabilities; and cash flow, supported through revenue anticipation notes, is sufficient to provide cash-on-hand and/or receivables are available to fund operations for one year.

SPECIAL EFFORTS FOR THE ELDERLY AND DISABLED

BRTA special efforts to provide transportation services for the elderly and disabled in compliance with Section 504 requirements are described in detail within the document. These special efforts consist of:

- 1. Half fares on all fixed-route buses on weekdays and on Saturdays.
- 2. Kneeling feature on most fixed-route buses.
- 3. Wheelchair lifts or ramps on all fixed-route buses.
- 4. User-side subsidy program for Non-ADA paratransit service is available 7 days per week. (This program began in July 1978. It was modified in November 2006 via a public solicitation for a single provider for both ambulatory and non-ambulatory trips under a multiyear contract. The BRTA acquired a fleet of 15 paratransit vehicles placed into service in February 2012). A new 3-year contract with PMB began on July 1, 2018.

Expenditures for ADA and Non-ADA transportation services (contract plus administrative costs) account for 4.51% of BRTA's budgeted operational expense for FY20 (July 1, 2019 – June 30, 2020).

In 1987, the BRTA Advisory Board established a paratransit subcommittee which worked closely with BRPC and BRTA staff, handicapped advocacy organizations and consumers, and adopted a "handicapped accessibility plan" in compliance with Section 504 regulations. This plan is dated June 19, 1987 and it documents the BRTA services for disabled persons, proposed service modifications to improve accessibility, and the public participation process during the development of the plan. BRTA has implemented the plan.

In January 1992 the BRTA Advisory Board adopted an ADA (Americans with Disabilities Act) Plan for

Boston Region MPO Operations and Maintenance Summary Table For the Cape Ann Transportation Authority

The numbers below represent actual numbers for the previous year, the current year budget/forecast as approved by the RTA Advisory Board and Projections for the out-years. The figures provided in the below table are estimates and a forecast of projected funds necessary to meet the operating needs of the regional transit authority.

Operating Revenue	Previous	Current	Year Two	Year Three	Year Four	Year Five
	2019	2020	2021	2022	2023	2024
Farebox	\$ 188,703	\$ 190,000	\$ 160,000	\$ 190,000	\$ 190,000	\$ 190,000
Section 5307	\$ 186,150	\$ 345,997	\$ 193,718	\$ 220,654	\$ 230,970	\$ 241,544
Section 5311	\$ -	\$ -	\$ -	\$ -	\$ -	\$ -
CMAQ/TDM	\$ -	\$ -	\$ -	\$ -	\$ -	\$ -
Fully Funded	\$ -	\$ -	\$ -	\$ -	\$ -	\$ -
MassDOT Discretionary Grant	\$ -	\$ -	\$ -	\$ -	\$ -	\$ -
Community Transit Grant	\$ -	\$ -	\$ 46,871	\$ -	\$ -	\$ -
Auxiliary Revenues *	\$ 489,797	\$ 488,669	\$ 540,765	\$ 554,284	\$ 568,141	\$ 582,345
Interest Income	\$ 3,322	\$ 2,000	\$ 2,000	\$ 2,000	\$ 2,000	\$ 2,000
State Contract Assistance **	\$ 1,347,622	\$ 1,429,794	\$ 1,506,637	\$ 1,544,303	\$ 1,582,910	\$ 1,622,483
Local Assessment	\$ 576,166	\$ 591,162	\$ 776,078	\$ 795,480	\$ 815,367	\$ 835,751
Total	\$ 2,791,760	\$ 3,047,622	\$ 3,226,069	\$ 3,306,721	\$ 3,389,389	\$ 3,474,123
Operating Expenses ***	Previous	Current	Year Two	Year Three	Year Four	Year Five
	2019	2020	2021	2022	2023	2024
	\$ 2,791,760	\$ 3,047,622	\$ 3,226,069	\$ 3,306,721	\$ 3,389,389	\$ 3,474,123

* Auxiliary Revenues include contract transportation (HST, Beverly Shuttle, adult day care), rental income, advertising

** Operating Assistance provided by the state

*** Description of Operating Expenses: Salaries and wages; fringe benefit; legal, accounting, and professional services; promotional/marketing; insurance; equipment; non-capitalized maintenace/repair; fuel costs; tire costs; office supplies and equipment; interest expense; management fees; travel and training; an dother miscellaneous expense items

Cape Cod MPO

Operations and Maintenance Summary Table for the Cape Cod Regional Transit Authority‡

The numbers below represent actual numbers for the previous year, the current year budget/forecast approved by the CCRTA Advisory Board, and Projections for the out-years as used in the Program Preview meetings with the State. The figures provided in the below table are estimates and a forecast of projected funds necessary to meet the operating needs of the regional transit authority.

Total	\$	33,822,510	\$	34,122,812	\$	35,076,507	\$	35,669,670	\$	36,277,661	\$	36,900,853
State Contract Assistance	\$	5,421,028	\$	5,556,554	\$	5,695,468	\$	5,837,854	\$	5,983,801	\$	6,133,396
Fully Funded (Revenues from HST Operations)	Ş	13,770,065	Ş	13,770,065	Ş	14,114,317	Ş	14,467,175	Ş	14,828,854	Ş	15,199,576
			-		-		-		-		-	
Farebox	\$	1,436,046	\$	1,471,948	\$	1,508,746	\$	1,546,465	\$	1,585,127	\$	1,624,755

Operarting Expenses**	Previous	Year One(Draft)	Year Two	Year Three	Year Four	Year Five
	2020	2021	2022	2023	2024	2025
Total	\$33,822,510	\$34,122,812	\$35,076,507	\$35,669,670	\$36,277,661	\$36,900,853

+ Budget developed prior to the impacts of the COVID-19 pandemic on the nation in general and transit industry in particular. Assumptions made regarding revenues and costs will undoubtedly be significantly altered by CCRTA's response to the pandemic, lost fare revenue, and increased mitigation and control costs. Revenues will also be augmented by passage of the federal CARES Act.

*Represents the capitalized operating componants of FTA §5307 formula funding, including preventive maintenance, ADA operating, mobility management and under 100 bus rule operating assistance

**Operating Expenses include: Salaries and Wages; Fringe Benefits; Legal, Accounting and Professional Services; Promotion/Marketing; Insurance; Equipment Leases and Rentals; Real Property Leases and Rentals; Maintenance/Repair; Fuel costs; Tire costs; Office Supplies and Equipment; Interest Expense; Utilities; Management Fees; Travel and Training; and Other miscellaneous expense items.

FRTA Operating Revenue & Expenses

Source	FY '19 Actual	FY '20 Est. Pre Covid-19	FY '21 Projected	FY '22 projected	FY '23 projected	FY '24 projected	FY '25 projected
Revenue:			-				
Farebox	\$252,966	\$253,375	\$260,976	\$268,806	\$276,870	\$285,176	\$293,731
Section 5309	\$14,342	\$0	\$0	\$0	\$0	\$0	\$0
Section 5311	\$1,141,397	\$1,240,058	\$1,279,682	\$1,320,554	\$1,362,714	\$1,406,204	\$1,451,063
Fully Funded	\$4,546,137	\$5,074,738	\$5,226,980	\$5,383,790	\$5,545,303	\$5,711,662	\$5,883,012
New Freedom	\$24,846	\$7,640	\$7,869	\$8,105	\$8,348	\$8,599	\$8,857
Advertising	\$19,556	\$13,690	\$14,101	\$14,524	\$14,959	\$15,408	\$15,870
Interest Income	\$5,627	\$4,706	\$4,847	\$4,993	\$5,142	\$5,297	\$5,456
Rental Income	\$106,199	\$99,801	\$102,795	\$105,879	\$109,055	\$112,327	\$115,697
State Contract Assistance w/discretionary	\$975,775	\$1,121,136	\$1,154,770	\$1,189,413	\$1,225,096	\$1,261,848	\$1,299,704
RTA Capital (expensed)	\$37,698	\$4,725	\$4,867	\$5,013	\$5,163	\$5,318	\$5,478
Local Assessment	\$474,207	\$484,322	\$496,430	\$508,841	\$521,562	\$534,601	\$547,966
Other (*)	\$6,668	\$6,035	\$6,216	\$6,403	\$6,595	\$6,792	\$6,996
TOTAL Revenue	\$7,605,418	\$8,310,226	\$8,559,533	\$8,816,319	\$9,080,808	\$9,353,233	\$9,633,830
Expenses:							
Administration	\$903,829	\$880,837	\$907,262	\$934,480	\$962,514	\$991,390	\$1,021,131
Demand Response	\$789,543	\$1,052,478	\$1,084,052	\$1,116,574	\$1,150,071	\$1,184,573	\$1,220,110
Fully Funded	\$4,223,803	\$4,753,457	\$4,896,061	\$5,042,943	\$5,194,231	\$5,350,058	\$5,510,559
Fixed Route	\$1,688,243	\$1,623,454	\$1,672,158	\$1,722,322	\$1,773,992	\$1,827,212	\$1,882,028
Total Expenses	\$7,605,418	\$8,310,226	\$8,559,533	\$8,816,319	\$9,080,808	\$9,353,233	\$9,633,830

(*) Other revenue - Commissions (ticket sales) and Docking Fees, Misc. Income

GATRA Federal Transit Financial Plan for FFY2021-2025 TIP

FTA Program	-	ederal Funds rogrammed	tate Funds ogrammed	TDC	ocal Funds ogrammed	Total Funds Programmed
5307	\$	6,746,000	\$ 2,136,500			\$ 8,882,500
5337	\$	1,102,941			\$ 275,735	\$ 1,378,676
5339	\$	800,000			\$ 200,000	\$ 1,000,000
Other Non-Federal					\$ 765,000	\$ 765,000
Totals	\$	8,648,941	\$ 2,136,500	\$ -	\$ 1,240,735	\$ 12,026,176

Federal Fiscal Year 2021

Federal Fiscal Year 2022

FTA Program	Federal Funds Programmed		tate Funds ogrammed	TDC		Local Funds Programmed		Total Funds Programmed	
5307	\$	6,780,000	\$ 2,145,000					\$	8,925,000
5337								\$	-
Other Non-Federal						\$	700,000	\$	700,000
Totals	\$	6,780,000	\$ 2,145,000	\$	-	\$	700,000	\$	9,625,000

Federal Fiscal Year 2023

FTA Program	Federal Funds Programmed		ate Funds ogrammed	TDC		Local Funds Programmed		Total Funds Programmed
5307	\$	6,140,000	\$ 1,985,000				\$	8,125,000
5337	\$	1,013,370	\$ 253,343				\$	1,266,713
Other Non-Federal						\$ 700,000	\$	700,000
Totals	\$	7,153,370	\$ 2,238,343	\$	-	\$ 700,000	\$	10,091,713

Federal Fiscal Year 2024

FTA Program	Federal Funds Programmed		ate Funds ogrammed	TDC	ocal Funds ogrammed	Total Funds Programmed	
5307	\$	6,050,000	\$ 2,000,000			\$	8,050,000
5337	\$	1,030,800			\$ 257,700	\$	1,288,500
Other Non-Federal					\$ 640,000	\$	640,000
Totals	\$	7,080,800	\$ 2,000,000	\$-	\$ 897,700	\$	9,978,500

Federal Fiscal Year 2025

FTA Program	Federal Funds		St	tate Funds	TDC	L	ocal Funds	Total Funds	
	Programmed		Programmed			Pr	ogrammed	Programmed	
5307	\$	6,670,000	\$	2,155,000				\$	8,825,000
5337	\$	1,048,530				\$	262,133	\$	1,310,663
5339	\$	1,040,000	\$	260,000					
Other Non-Federal						\$	800,000	\$	800,000
Totals	\$	8,758,530	\$	2,415,000	\$-	\$	1,062,133	\$	12,235,663

SRTA Federal Transit Financial Plan for FFY2021-2025 TIP

FTA Program	Federal Funds Programmed		tate Funds ogrammed	TDC		ocal Funds ogrammed	Total Funds Programmed		
5307	\$	7,611,432	\$ 6,598,932			\$ 18,000	\$	14,228,364	
5339	\$	291,109	\$ 536,000				\$	827,109	
Other Non-Federal	\$	1,050,000	\$ 825,000				\$	1,875,000	
Totals	\$	8,952,541	\$ 7,959,932	\$	-	\$ 18,000	\$	16,930,473	

Federal Fiscal Year 2021

Federal Fiscal Year 2022

FTA Program	ederal Funds rogrammed	State Funds Programmed		TDC	Local Funds Programmed	Total Funds Programmed
5307	\$ 8,869,432	\$	7,418,932			\$ 16,288,364
5339	\$ 144,000	\$	36,000			\$ 180,000
Other Non-Federal	\$ 339,566	\$	84,892			\$ 424,458
Totals	\$ 9,352,998	\$	7,539,824	\$-	\$-	\$ 16,892,822

Federal Fiscal Year 2023

FTA Program	Federal Funds Programmed		-	tate Funds rogrammed	TDC	Local Funds Programmed	Total Funds Programmed	
5307	\$	8,111,432	\$	7,098,932		\$ 18,000	\$	15,228,364
5339	\$	144,000	\$	36,000			\$	180,000
Other Non-Federal	\$	750,000	\$	750,000			\$	1,500,000
Totals	\$	9,005,432	\$	7,884,932	\$-	\$ 18,000	\$	16,908,364

Federal Fiscal Year 2024

FTA Program	Federal Funds Programmed		tate Funds ogrammed	TDC	ocal Funds ogrammed	Total Funds Programmed	
5307	\$	8,111,432	\$ 7,098,932		\$ 18,000	\$	15,228,364
5339	\$	144,000	\$ 36,000			\$	180,000
Other Non-Federal	\$	750,000	\$ 750,000			\$	1,500,000
Totals	\$	9,005,432	\$ 7,884,932	\$-	\$ 18,000	\$	16,908,364

Federal Fiscal Year 2025

FTA Program	Federal Funds Programmed		itate Funds rogrammed	TDC	ocal Funds rogrammed	Total Funds Programmed		
5307	\$	8,255,432	\$ 7,134,932		\$ 18,000	\$	15,408,364	
5339						\$	-	
Other Non-Federal	\$	750,000	\$ 750,000			\$	1,500,000	
Totals	\$	9,005,432	\$ 7,884,932	\$-	\$ 18,000	\$	16,908,364	

APPENDIX F: SYSTEM PRESERVATION, OPERATIONS AND MAINTENANCE

The numbers in the table below represent the operations and management budget approved by the LRTA Advisory Board, and projections for the out-years as used in the Program Preview meetings with the State. This data projects that revenues will meet the operating needs of the LRTA.

Operating Revenue	SFY 2021	SFY 2022	SFY 2023	SFY 2024	SFY 2025
Farebox	\$1,485,994	\$1,508,284	\$1,530,908	\$1,553,872	\$1,577,180
Section 5307	\$3,106,379	\$3,199,570	\$3,295,557	\$3,394,424	\$3,496,257
Section 5311	\$0	\$0	\$0	\$0	\$0
CMAQ/TDM	\$0	\$0	\$0	\$0	\$0
Federally Funded Contract Work*	\$0	\$0	\$0	\$0	\$0
Jobs Access/ Reverse Commute	\$0	\$0	\$0	\$0	\$0
Advertising	\$75,000	\$75,000	\$80,000	\$80,000	\$80,000
Interest Income	\$40,000	\$40,000	\$40,000	\$40,000	\$40,000
Rental Income	\$1,400,000	\$1,442,000	\$1,485,260	\$1,529,818	\$1,552,765
State Contract Assistance**	\$4,039,188	\$4,140,168	\$4,243,672	\$4,349,764	\$4,458,508
Local Assessment	\$3,080,375	\$3,157,384	\$3,236,319	\$3,317,227	\$3,400,158
Other: operation and maintenance of No. Billerica station and other miscellaneous revenues	\$137,368	\$140,802	\$144,322	\$147,930	\$151,629
TOTAL	\$13,364,304	\$13,703,209	\$14,056,039	\$14,413,035	\$14,756,496
Operating Expenses***	SFY 2021	SFY 2022	SFY 2023	SFY 2024	SFY 2025
TOTAL (see description below)	\$13,364,304	\$13,703,209	\$14,056,039	\$14,413,035	\$14,756,496

TABLE 18: LRTA OPERATING REVENUE AND EXPENSES SUMMARY

Source: LRTA

* Federally funded refers to contract work, often to Human Service Agencies

** Operating assistance provided by the State

*** Description of Operating Expenses: Salaries and wages; fringe benefits; legal, accounting and professional services; promotion/marketing; insurance; equipment leases and rentals; real property leases and rentals; non-capitalized maintenance/repair; fuel costs; tire costs; office supplies and equipment; interest expense; utilities; management fees; travel and training; and other miscellaneous expense items.

Montachusett Regional Transit Authority (MART)

Operating Revenue	Fiscal Year 2021	Fiscal Year 2022	Fiscal Year 2023	Fiscal Year 2024	Fiscal Year 2025
Operating Revenue	2021	2022	2025	2024	2025
Farebox	2,760,261	3,211,462	4,012,895	4,014,327	4,220,794
Section 5307 - Cares Act	4,742,830	3,619,855	2,700,000	2,864,846	2,886,396
Advertising & Interest Income	56,799	80,020	90,023	100,025	100,525
State Contract Assistance	5,908,181	6,222,764	6,347,219	6,474,164	6,603,647
Local Assessment	2,596,670	2,661,587	2,728,126	2,796,330	2,866,238
Other	685,092	917,891	968,885	1,019,879	1,024,978
Total Operating Reveue	16,749,833	16,713,578	16,847,148	17,269,570	17,702,578
Total Operating Expenses	16,749,833	16,713,578	16,847,148	17,269,570	17,702,578

Transit Operations and Maintenance Financing

MBTA

- - •



²⁰ Massachusetts Legislature. Chapter 359 of the Acts of 2014, amending Chapter 10, Section 35T. Accessed July 2, 2019 at <u>https://malegislature.gov/Laws/SessionLaws/Acts/2014/Chapter359</u>.

.



- • • • • • • • • • • • • • • • • • • •
- • • • • • • •
- •

Projected MBTA Operations and Maintenance Revenues and Expenses									
Category	SFYs 2020–24	SFYs 2025–29	SFYs 2030–34	SFYs 2035-40					
Operations and Maintenance Revenues									
Fare Revenue	\$2,914.04	\$3,272.21	\$3,700.18	\$4,166.94					
Non-Fare Revenue	\$549.43	\$606.89	\$685.24	\$798.25					
Sales Tax and Local Assessments	\$5,276.45	\$5,931.93	\$6,697.62	\$7,571.06					
Total Revenues	\$8,739.92	\$9,811.03	\$11,083.03	\$12,536.25					
Operations and Maintenance Costs									
Wages, Materials, and Services and Contracts	\$6,912.28	\$7,732.76	\$8,807.12	\$10,090.41					
Debt Service	\$1,997.20	\$2,124.03	\$2,221.38	\$2,346.99					
Total Costs	\$8,909.48	\$9,856.79	\$11,028.49	\$12,437.40					
Difference Between Revenues and Costs	\$-169.56	\$-45.76	\$54.54	\$98.85					
Additional State Assistance	\$508.00	\$508.00	\$508.00	\$508.00					
Balance (to MBTA Capital Maintenance Fund Lock Box) ^a	\$338.44	\$462.24	\$562.54	\$606.85					

Table 3-13 Projected MBTA Operations and Maintenance Revenues and Expenses

Note: Funding amounts are shown in millions. Totals may not sum due to rounding. These estimates reflect baseline service as accounted for in the MBTA's SFY 2020 budget. The MBTA is actively evaluating the life-cycle costs associated with maintaining a state of good repair and the revenue impacts of major capital investments.

^a Additional State Assistance that is not used to address operating deficits is directed to the MBTA Capital Maintenance Fund Lock Box. The Lock Box, established in 2016, is funded mostly from savings in the operating budget. Money from this fund is available immediately to fund projects not included in the five-year Capital Investment Plan. Selected projects are meant to be near-term and have a direct customer benefit.

MBTA = Massachusetts Bay Transportation Authority. SFY = State Fiscal Year. Source: MBTA.

C 0 C 0



MVRTA Transit Operations and Maintenance Summary Table

State Fiscal Year 2019 (Actual), 2020 (Adopted Budget), and 2021 to 2025 (Projected)

The numbers below represent actual numbers for the previous year, the current year budget/forecast approved by the MVRTA Advisory Board, and Projections for the out-years. These numbers indicate that there are sufficient revenues projected to meet the operating needs of the MVRTA.

	Audit	Adopted Budget	DRAFT Budget	Projected	Projected	Projected	Projected
Operating Revenue	Actual	Current	Yr One	Yr Two	Yr Three	Yr Four	Yr Five
	2019	2020	2021	2022	2023	2024	2025
Farebox	\$1,907,935	\$1,851,640	\$1,957,500	\$1,888,855	\$1,907,735	\$1,926,185	\$1,944,815
Section 5307	\$4,195,800	\$4,313,850	\$4,637,100	\$4,749,280	\$4,657,960	\$4,887,350	\$5,128,040
Section 5311							
CMAQ/TDM							
Fully Funded*							
Job Access/ Reverse Commute							
New Freedom							

MVRTA Transit Operations and Maintenance Summary Table State Fiscal Year 2019 (Actual), 2020 (Adopted Budget), and 2021 to 2025 (Projected) (Continued)

	Audit	Adopted Budget	Draft Budget	Projected	Projected	Projected	Projected
Operating Revenue	Actual	Current	Yr One	Yr Two	Yr Three	Yr Four	Yr Five
	2019	2020	2021	2022	2023	2024	2025
Advertising	\$25,000	\$25,000	\$30,000	\$25,000	\$25,000	\$25,000	\$25,000
Interest Income	\$2,000	\$10,000	\$12,000	\$10,000	\$10,000	\$10,000	\$10,000
Rental Income							
State Contract Assistance**	\$6,836,165	\$7,253,005	\$7,509,670	\$7,694,700	\$7,887,070	\$8,084,245	\$8,286,350
Local Assessment	\$3,725,510	\$3,810,715	\$4,607,705	\$4,007,285	\$4,109,345	\$4,214,010	\$4,321,340
Other: (Define)	\$962,855	\$1,041,510	\$1,109,365	\$1,083,585	\$1,105,260	\$1,127,360	\$1,149,900
Total Revenue	\$17,646,465	\$18,305,720	\$19,863,340	\$19,458,705	\$19,702,370	\$20,274,150	\$20,865,445

MVRTA Transit Operations and Maintenance Summary

Operating	Actual	Current	Yr One	Yr Two	Yr Three	Yr Four	Yr Five
Expenses ***	2019	2020	2021	2022	2023	2024	2025
Total (See Below)	\$17,646,465	\$18,305,720	\$19,863,340	\$19,458,705	\$19,702,370	\$20,274,150	\$20,865,445

State Fiscal Year 2019 (Actual), 2020 (Adopted Budget), and 2021 to 2025 (Projected) (Continued)

Footnotes:

- * Fully funded refers to contract work often to Human Service Agencies
- ** Operating assistance provided by the State

*** Description of Operating Expenses: Salaries and Wages; Fringe Benefits: Legal, Accounting and Professional Services; Promotion/Marketing; Insurance; Equipment Leases and Rentals; Real Property Leases and Rentals; Non-capitalized Maintenance/Repair; Fuel costs; Tire costs; Office Supplies and Equipment; Interest expense; Utilities; Management Fees; Travel and Training; and Other miscellaneous expense items.

Boston Region MPO Operations and Maintenance Summary Table For the MetroWest Regional Transit Authority

Operating Revenue	Acti	uals		Appro	oved Budget		Four Year Ou	ıtloo	k	
	FY18		FY19		FY20	FY21	FY22		FY23	FY24
Farebox	\$ 583,915	\$	607,985	\$	625,610	\$ 644,378	\$ 663,710	\$	680,303	\$ 697,310
Section 5339										
Section 5307	\$ 2,190,895	\$	1,534,066	\$	1,836,012	\$ 1,930,148	\$ 2,028,089	\$	2,078,791	\$ 2,130,761
Section 5311										
CMAQ/TDM										
Fully Funded Brokerage										
Job Access/Reverse Commute										
New Freedom	\$ 91,000	\$								
Advertising	\$ 68,705	\$	87,950	\$	86,469	\$ 89,063	\$ 91,735	\$	94,028	\$ 96,379
Interest Income	\$ 4,419	\$	7,168	\$	8,072	\$ 8,314	\$ 8,564	\$	8,778	\$ 8,998
Rental Income	\$ 87,500	\$	123,844	\$	117,500	\$ 121,025	\$ 124,656	\$	127,772	\$ 130,967
Parking Revenue	\$ 298,054	\$	274,999	\$	292,305	\$ 301,074	\$ 310,106	\$	317,859	\$ 325,805
State Operating Assistance	\$ 2,662,611	\$	3,542,451	\$	3,630,555	\$ 3,721,319	\$ 3,814,352	\$	3,909,711	\$ 4,007,454
Local Assessment	\$ 3,979,120	\$	4,078,598	\$	4,180,563	\$ 4,285,077	\$ 4,392,204	\$	4,502,009	\$ 4,614,559
Other: (Define)	\$ 736,128	\$	688,727	\$	644,625	\$ 663,964	\$ 683,883	\$	700,980	\$ 718,505
TOTAL - Operating Revenue	\$ 10,702,347	\$	10,945,787	\$	11,421,71 1	\$ 11,764,362	\$ 12,117,29	\$	12,420,231	\$ 12,730,737
Other - Operating (examples)										
Ins. Recoveries, misc.	\$ 1,140	\$	25,904	\$	15,526	\$ 15,992	\$ 16,472	\$	16,884	\$ 17,306
Gain on Sale of Fixed Assets										
ID Income										
Miscellaneous	\$ 4,234	\$	13,142							
Vending	\$ 6,544	\$	5,254	\$	5,564	\$ 5,731	\$ 5,903	\$	6,051	\$ 6,202
Fuel Tax Rebate	\$ 129,953	\$	53,733	\$	55,345	\$ 57,005	\$ 58,716	\$	60,184	\$ 61,688
Vehicle Repair Reimbursement	\$ 64,783	\$	68,892		70,778	\$ 72,902	\$ 75,088	\$	76,965	78,889
MAPC Reimbursement	\$ 22,342	\$								
HST Revenue	\$ 59,120	\$	1,251							
CDL Workforce Development	\$ 50,000	\$	17,500							
Hudson Shuttle	\$ 125,000	\$								
Mass Bay Community College Shuttle	\$ 170,727	\$	212,789	\$	197,412	\$ 203,334	\$ 209,434	\$	214,670	\$ 220,037
Travel Training Initiative	\$ 24,324	\$	84,262	\$	100,000	\$ 103,000	\$ 106,090	\$	108,742	\$ 111,461
5310 ADA Above and Beyond	\$ 77,961	\$	172,038	\$	200,000	\$ 206,000	\$ 212,180	\$	217,485	\$ 222,922
Solar Renew Energy Credit Rev		\$	260							
First Mile Last Mile Operating Grant		\$	11,653							
Rte 20 Operating Grant	-	\$	3,603							
Mass Dot Shuttle Reimbursement		\$	6,200							
COA Training Revenue		\$	7,377							
Rebate Income	-	\$	4,869							
TOTAL - Other Operating Revenue	\$ 736,128	\$	688,727	\$	644,625	\$ 663,964	\$ 683,883	\$	700,980	\$ 718,505

Nantucket RTA	Fiscal Year					
Operating Revenue	2021	2022	2023	2024	2025	
Farebox	\$925,903	\$949,050	\$972,776	\$997,095	\$1,022,022	
Section 5311	\$629,837	\$644,837	\$659,837	\$674,837	\$742,321	
Advertising & Interest Income	\$18,000	\$18,450	\$18,920	\$19,393	\$19,878	
State Contract Assistance	\$646,322	\$665,711	\$685,682	\$706,252	\$727,440	
Local Assessment	\$1,119,263	\$1,147,245	\$1,175,926	\$1,205,324	\$1,235,457	
Other	\$100,000	\$100,000	\$100,000	\$100,000	\$100,000	
Total Operating Revenue	\$3,439,325	\$3,525,293	\$3,613,141	\$3,704,925	\$3,849,143	
Total Operating Expenses	\$3,439,325	\$3,525,293	\$3,613,141	\$3,704,925	\$3,849,143	

These numbers below represent draft budget number for 2021 and projections for the out-years.

The figures provided below are estimates and a forecast of projected funds necessary to meet the operating needs of the NRTA.

PVTA These are draft budget numbers for FY21 and projections for the following years.

Operating Revenue	Fiscal Year 2021	Fiscal Year 2022	Fiscal Year 2023	Fiscal Year 2024	Fiscal Year 2025
Farebox	\$7,033,916	\$7,174,594	\$7,318,086	\$7,464,448	\$7,613,737
Section 5307	\$7,121,866	\$7,264,303	\$7,445,910	\$7,594,828	\$7,746,725
Advertisin Interest Income	\$522,700	\$527,927	\$533,206	\$538,538	\$543,924
State Contract Assistance	\$25,340,000	\$26,100,200	\$26,883,206	\$27,689,702	\$28,520,393
Local Assessment Other	\$9,400,873	\$9,635,895	\$9,876,792	\$10,123,712	\$10,376,805
Total Operating Expenses	\$49,419,355	\$50,702,919	\$52,057,200	\$53,411,228	\$54,801,584

VTA FFY 2021-2025 Expenditure Estimates

	Approved FY 21 Budget	Projected FY 22	Projected FY 23	Projected FY 24	Projected FY 25
Revenues					
Passenger Fares	\$1,900,000	\$1,400,000	\$1,600,000	\$1,800,000	\$1,900,000
Contract Revenue	\$210,000	\$210,000	\$210,000	\$210,000	\$210,000
Interest Income-Admin	\$5,000	\$5,000	\$5,000	\$5,000	\$5,000
Rent Income-Admin	\$80,000	\$80,000	\$80,000	\$80,000	\$80,000
Other Income	\$130,000	\$130,000	\$130,000	\$130,000	\$130,000
Total Revenues	\$2,325,000	\$1,825,000	\$2,025,000	\$2,225,000	\$2,325,000
Federal 5311	\$980,000	\$1,400,000	\$1,200,000	\$1,050,000	\$1,150,000
State Contract Assistance	\$1,785,692	\$1,785,692	\$1,825,000	\$1,855,000	\$1,900,000
Local Assessments	\$1,287,524	\$1,319,712	\$1,352,705	\$1,386,523	\$1,421,186
VTA Generated Funds	\$2,325,000	\$1,825,000	\$2,025,000	\$2,225,000	\$2,325,000
	\$6,378,216	\$6,330,404	\$6,402,705	\$6,516,523	\$6,796,186

Central Massachusetts Metropolitan Planning Organization Operations & Maintenance Summary Table Worcester Regional Transit Authority

The numbers below represent draft budget numbers for 2021 and projections for the out-years. The figures provided are estimates and a forecast of projected funds necessary to meet the operating needs of the WRTA.

Operating Revenue	Fiscal Year 2021	Fiscal Year 2022	Fiscal Year 2023	Fiscal Year 2024	Fiscal Year 2025
Farebox	3,220,803	3,312,436	3,328,998	3,495,448	3,670,220
Section 5307	5,994,625	6,174,464	6,359,698	6,550,489	6,747,003
Advertising & Interest Income	268,295	156,091	157,652	159,228	160,820
State Contract Assistance	12,582,011	12,959,471	13,348,255	13,748,703	14,161,164
Local Assessment	5,235,737	5,366,630	5,500,796	5,638,316	5,779,274
Other	945,412	124,224	126,088	127,979	129,899
Total Operating Revenue	\$ 28,246,883	\$ 28,093,316	\$ 28,821,487	\$ 29,720,163	\$ 30,648,381
Total Operating Expenses	\$ 28,246,883	\$ 28,093,316	\$ 28,821,487	\$ 29,720,163	\$ 30,648,381