

# Massachusetts Department of Environmental Protection Source Water Assessment and Protection (SWAP) Report for

# **Grafton Water District**

#### What is SWAP?

The Source Water Assessment Protection (SWAP) program, established under the federal Safe Drinking Water Act, requires every state to:

- inventory land uses within the recharge areas of all public water supply sources;
- assess the susceptibility of drinking water sources to contamination from these land uses; and
- publicize the results to provide support for improved protection.

## Susceptibility and Water Quality

Susceptibility is a measure of a water supply's potential to become contaminated due to land uses and activities within its recharge area.

A source's susceptibility to contamination does *not* imply poor water quality.

Water suppliers protect drinking water by monitoring for more than 100 chemicals, disinfecting, filtering, or treating water supplies, and using source protection measures to ensure that safe water is delivered to the tap.

Actual water quality is best reflected by the results of regular water tests. To learn more about your water quality, refer to your water supplier's annual Consumer Confidence Reports.

### **Table 1: Public Water System Information**

PWS Name	Grafton Water District		
PWS Address	44 Millbury Street		
City/Town	Grafton, Massachusetts		
PWS ID Number	2110000		
Local Contact	Matthew Pearson		
Phone Number	(508) 839-2302		

#### Introduction

We are all concerned about the quality of the water we drink. Drinking water wells may be threatened by many potential contaminant sources, including storm runoff, road salting, and improper disposal of hazardous materials. Citizens and local officials can work together to better protect these drinking water sources.

#### **Purpose of this report:**

This report is a planning tool to support local and state efforts to improve water supply protection. By identifying land uses within water supply protection areas that may be potential sources of contamination, the assessment helps focus protection efforts on appropriate best management practices (BMPs) and drinking water source protection measures.

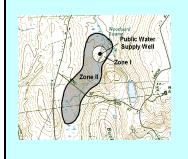
Refer to Table 3 for Recommendations to address potential sources of contamination. Department of Environmental Protection (DEP) staff are available to provide information about funding and other resources that may be available to your community.

#### This report includes the following sections:

- 1. Description of the Water System
- 2. Land Uses within Protection Areas
- 3. Source Water Protection Conclusions and Recommendations
- 4. Appendices

# What is a Protection Area?

A well's water supply protection area is the land around the well where protection activities should be focused. Each well has a Zone I protective radius and a Zone II protection area.



#### Glossary

**Aquifer:** An underground waterbearing layer of permeable material that will yield water in a usable quantity to a well.

**Hydrogeologic Barrier:** An underground layer of impermeable material (i.e. clay) that resists penetration by water.

**Recharge Area:** The surface area that contributes water to a well.

**Zone I:** The area closest to a well; a 100 to 400 foot radius proporti onal to the well's pumping rate. This area should be owned or controlled by the water supplier and limited to water supply activities.

Zone II: The primary recharge area for the aquifer. This area is defined by hydrogeologic studies that must be approved by DEP. Refer to the attached map to determine the land within your Zone II.

#### **Section 1: Description of the Water System**

Zone II #: 251 Susceptibility: High

Well Names	Source IDs
Well #1 Worcester Street	2110000-02G

Zone II #: 332 Susceptibility: High

Well Names	Source IDs	
Well #2 East Street	2110000-03G	
Well #3 East Street	2110000-04G	

**Zone II** #: 104 Susceptibility: Moderate

Well Names	Source IDs	
Well #4 Follette	2110000-05G	

Grafton Water District get its water supply from four wells (Well #2, #3, #1 and #5). Wells #2 and #3 (East Street wells) are located in North Grafton, off of East Street near the confluence of Bummet Brook and the Quinsigamond River. Well #2 is a 30-foot deep, 24-inch diameter well, which was installed in 1945, and well #3 is a 48-inch by 24 inch, 51.5 foot deep gravel packed well which was installed in 1954. The Town of Grafton is located in an area of Massachusetts which is characterized by till-mantled bedrock hills and ridges separated by outwash and alluvium filled valleys. The predominant bedrock types of the region are schist, gneiss and quartzite. Well logs for the wells indicate the geology of the site consists of gray sand, gravel and clay. Each well has a Zone I of 400 feet. The wells are located in an aquifer with a high vulnerability to contamination due to the absence of hydrogeologic barriers (i.e. clay) that can prevent contaminant migration. Please refer to the attached map to view the boundaries of the Zone II.

The District currently treats the wells with potassium hydroxide to adjust the pH for corrosion control; and sodium hypochlorite for disinfection. For current information on monitoring results and treatment and a copy of the most recent Consumer Confidence Report, please contact the Public Water System contact person listed above in Table 1. Drinking water monitoring reporting data are also available on the web at http://www.epa.gov/safewater/ccr1.html.

#### Section 2: Land Uses in the Protection Areas

The Zone II for Grafton Water District is a mixture of residential, commercial, and light industrial land uses (refer to attached map for details). Land uses and activities that are potential sources of contamination are listed in Table 2, with further detail provided in the Table of Regulated Facilities and Table of Underground Storage Tanks in Appendix B.

#### **Key Land Uses and Protection Issues include:**

- 1. Inappropriate activities in Zone I
- 2. Residential land uses
- 3. Transportation corridors
- 4. Hazardous materials storage and use
- 5. Oil or hazardous material contamination sites
- 6. Comprehensive wellhead protection planning

The overall ranking of susceptibility to contamination for the system is high, based on the presence of at least one high threat land use within the water supply protection areas, as seen in Table 2.

1. Inappropriate Activities in Zone Is – The Zone I for each of the wells is a 400 foot radius around the wellhead. Massachusetts drinking water regulations (310 CMR 22.00 Drinking Water) requires public water suppliers to own the Zone I, or control the Zone I through a conservation restriction. The four (4) Zone Is for the wells are owned and controlled by the public water system. Only water supply activities are allowed in the Zone I. However, many public water supplies were developed prior to the Department's regulations and contain non water supply activities such as homes and public roads. The following non water supply activities occur in the Zone Is of the system wells:

Zone I: Well #2 and #3 – Railroad tracks cross the Zone I of well #2, and Parking spaces for Stop and Shop are located within the Zone I for Well #1.

#### **Zone I Recommendations:**

- To the extent possible, remove all non water supply activities from the Zone Is to comply with DEP's Zone I requirements.
- ✓ Do not use road salt within the Zone I.
- ✓ Keep any new non water supply activities out of the Zone I.
- 2. Residential Land Uses Approximately 20% of the Zone II consists of residential areas. Some or mostNone of the areas have public sewers, so they all use septic systems. If managed improperly, activities associated with

## **Benefits** of Source Protection

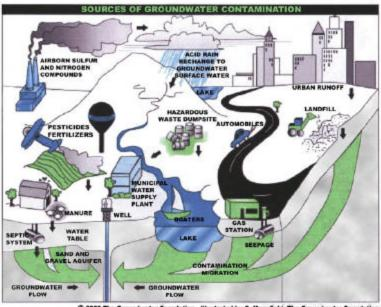
Source Protection helps protect public health and is also good for fiscal fitness:

- Protects drinking water quality at the source
- Reduces monitoring costs through the DEP Waiver Program
- Treatment can be reduced or avoided entirely, saving treatment
- Prevents costly contamination clean-up
- Preventing contamination saves costs on water purchases, and expensive new source development

Contact your regional DEP office for more information on Source Protection and the Waiver Program.

residential areas can contribute to drinking water contamination. Common potential sources of contamination include:

- **Septic Systems** Improper disposal of household hazardous chemicals to septic systems is a potential source of contamination to the groundwater because septic systems lead to the ground. If septic systems fail or are not properly maintained they can be a potential source of microbial contamination.
- Household Hazardous Materials -Hazardous materials may include automotive wastes, paints, solvents, pesticides, fertilizers, and other substances. Improper use, storage, and disposal of chemical products used in homes are potential sources of contamination.



- Heating Oil Storage The houses within the Zone II have Aboveground storage tanks with heating fuel in their basements. If managed improperly, Underground and Aboveground Storage Tanks (UST and AST) can be potential sources of contamination due to leaks or spills of the fuel oil they store.
- **Stormwater** Catch basins transport stormwater from roadways and adjacent properties to the ground. As flowing stormwater travels, it picks up debris and contaminants from streets and lawns. Common potential contaminants include lawn chemicals, pet waste, and contaminants from automotive leaks, maintenance, washing, or accidents.

#### **Residential Land Use Recommendations:**

- ✓ Educate residents on best management practices (BMPs) for protecting water supplies. Distribute the fact sheet "Residents Protect Drinking Water" available in Appendix A and on www.mass.gov/dep/brp/dws/protect.htm, which provides BMPs for common residential issues.
- ✓ Work with planners to control new residential developments in the water supply protection areas.
- ✓ Promote BMPs for stormwater management and pollution controls.
- 3. Transportation Corridors Interstate I-90 (Massachusetts Turnpike) runs through the Zone II of wells #2, #3, and #1. Local roads are common throughout the Zone IIs of all the wells, including well #4. Roadway construction, maintenance, and typical highway use can all be potential sources of contamination. Accidents can lead to spills of gasoline and other potentially dangerous transported chemicals. Roadways are frequent sites for illegal dumping of hazardous or other potentially harmful wastes. De-icing salt, automotive chemicals and other debris on roads are picked up by stormwater and wash in to catchbasins.

Railroad tracks run directly through the Zone II of well #1,#2, #3 and #4. In fact, the railroad track runs trough the Zone I of well #2. Rail corridors serving

passenger or freight trains are potential sources of contamination due to chemicals released during normal use, track maintenance, and accidents. Accidents can release spills of train engine fluids and commercially transported chemicals.

#### **Transportation Corridor Recommendations:**

- ✓ Identify stormwater drains and the drainage system along transportation corridors. Work to better manage stormwater by pre-treating contaminated stormwater and/or redirecting stormwater outside of the Zone II.
- ✓ Work with the Town and State to have catch basins inspected, maintained, and cleaned on a regular schedule. Street sweeping reduces the amount of potential contaminants in runoff.
- ✓ If storm drainage maps are available, review the maps with emergency response teams. If maps aren't yet available, work with town officials to investigate mapping options such as the upcoming Phase II Stormwater Rule requiring some communities to complete stormwater mapping.

(Continued on page 6)

#### What are "BMPs?"

Best Management Practices (BMPs) are measures that are used to protect and improve surface water and groundwater quality. BMPs can be <u>structural</u>, such as oil & grease trap catch basins, <u>nonstructural</u>, such as hazardous waste collection days or <u>managerial</u>, such as employee training on proper disposal procedures.

#### For More Information

Contact Josephine Yemoh-Ndi in DEP's Worcester Office at (508) 849-4030 for more information and assistance on improving current protection measures.

Copies of this report have been provided to the public water supplier, board of health, and the town.

### Source Protection Decreases Risk

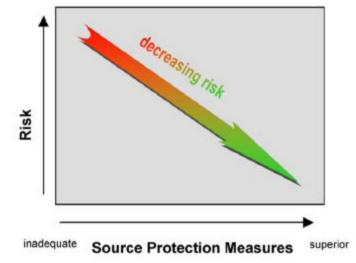


Figure 2: Risk of contamination decreases as source protection increases. This is true for public water systems of any susceptibility ranking, whether High, Moderate, or Low.

#### Potential Source of Contamination vs. Actual Contamination

The activities listed in Table 2 are those that typically use, produce, or store contaminants of concern, which, <u>if managed improperly</u>, are potential sources of contamination (PSC).

It is important to understand that a release may never occur from the potential source of contamination provided facilities are using best management practices (BMPs). If BMPs are in place, the actual risk may be lower than the threat ranking identified in Table 2. Many potential sources of contamination are regulated at the federal, state and/or local levels, to further reduce the risk.

## Table 2: Land Use in the Protection Areas (Zones I and II)

For more information, refer to Appendix B: Regulated Facilities within the Water Supply Protection Area

Activities	Quantity	Zone II #	Threat*	Potential Source of Contamination	
Commercial					
Car/Truck/Bus Washes	One	251 & 332	L	Vehicle wash water, soaps, oils, greases, metals, and salts: improper management	
Cemeteries	One	251 & 332	М	Over-application of pesticides: leaks, spills, improper handling; historic embalming fluids	
Repair Shops (Engine, Appliances, Etc.)	One	251 & 332	Н	Engine fluids, lubricants, and solvents: spills, leaks, or improper handling or storage	
Industrial					
Asphalt, Coal Tar, And Concrete Plants	Two	251 & 332	М	Hazardous chemicals and wastes: spills, leaks, or improper handling or storage	
Residential					
Fuel Oil Storage (at residences)	Several	251, 332 & 104	М	Fuel oil: spills, leaks, or improper handling	
Lawn Care / Gardening	Several	251, 332 & 104	M	Pesticides: over-application or improper storage and disposal	
Septic Systems / Cesspools	Several	251, 332 & 104	M	Hazardous chemicals: microbial contaminants, and improper disposal	
Miscellaneous					
Aquatic Wildlife	One	251, 332 & 104	L	Microbial contaminants	
Stormwater Drains/ Retention Basin	Few	251, 332 & 104	L	Debris, pet waste, and chemicals in stormwater from roads, parking lots, and lawns	
Transportation Corridors	Four	251, 332 & 104	М	Fuels and other hazardous materials: accidental leaks or spills; pesticides: over-application or improper handling	
Oil or Hazardous Material Sites	Three	251, 332 & 104		Tier Classified Oil or Hazardous Materials Sites are not ranked due to their site-specific character. Individual sites are identified in Appendix	
Transmission Line Rights-of-Way	One	104	L	Corridor maintenance pesticides: over-application or improper handling; construction	

See Table Notes on Page 6

#### Notes:

- 1. When specific potential contaminants are not known, typical potential contaminants or activities for that type of land use are listed. Facilities within the watershed may not contain all of these potential contaminant sources, may contain other potential contaminant sources, or may use Best Management Practices to prevent contaminants from reaching drinking water supplies.
- 2. For more information on regulated facilities, refer to Appendix B: Regulated Facilities within the Water Supply Protection Area information about these potential sources of contamination.
- 3. For information about Oil or Hazardous Materials Sites in your protection areas, refer to Appendix C: Tier Classified Oil and/or Hazardous Material Sites.
- \* THREAT RANKING The rankings (high, moderate or low) represent the relative threat of each land use compared to other PSCs. The ranking of a particular PSC is based on a number of factors, including: the type and quantity of chemicals typically used or generated by the PSC; the characteristics of the contaminants (such as toxicity, environmental fate and transport); and the behavior and mobility of the pollutants in soils and groundwater.
- ✓ Work with local emergency response teams to ensure that any spills within the Zone II can be effectively contained.
- ✓ Work with local officials during their review of the railroad right of way Yearly Operating Plans to ensure that water supplies are protected during vegetation control.
- **4. Hazardous Materials Storage and Use** Only three (3) percent of the land area within the Zone II is commercial and industrial land uses. Many small businesses and industries use hazardous materials, produce hazardous waste products, and/or store large quantities of hazardous materials in UST/AST. If hazardous materials are improperly stored, used, or disposed, they become potential sources of contamination. Hazardous materials should <u>never</u> be disposed of to a septic system or floor drain leading directly to the ground.

#### **Hazardous Materials Storage and Use Recommendations:**

- ✓ Educate local businesses on best management practices for protecting water supplies. Distribute the fact sheet "Businesses Protect Drinking Water" available in Appendix A and on www.mass.gov/dep/brp/dws/protect.htm, which provides BMP's for common business issues.
- ✓ Work with local businesses to register those facilities that are unregistered generators of hazardous waste or waste oil. Partnerships between businesses, water suppliers, and communities enhance successful public drinking water protection practices.
- ✓ Educate local businesses on Massachusetts floordrain requirements. See brochure "Industrial Floor Drains" for more information.
- **5. Presence of Oil or Hazardous Material Contamination Sites** The Zone II contains DEP Tier Classified Oil and/or Hazardous Material Release Sites indicated on the map as Release Tracking Numbers 2-11249, 2-0884 and 2-12838. Refer to the attached map and Appendix 3 for more information.

#### Oil or Hazardous Material Contamination Sites Recommendation:

- ✓ Monitor progress on any ongoing remedial action conducted for the known oil or contamination sites.
- **6. Protection Planning** Currently, the Town does not have water supply protection controls that meet DEP's Wellhead Protection regulations 310 CMR 22.21(2). Protection planning protects drinking water by managing the land area that supplies water to a well. A Wellhead Protection Plan coordinates community efforts, identifies protection strategies, establishes a timeframe for implementation, and provides a forum for public participation. There are resources available to help communities develop a plan for protecting drinking water supply wells.

#### **Protection Planning Recommendations:**

- ✓ Develop a Wellhead Protection Plan. Establish a protection team, and refer them to http://mass.gov/dep/brp/dws/protect.htm for a copy of DEP's guidance, "Developing a Local Wellhead Protection Plan".
- ✓ Coordinate efforts with local officials to compare local wellhead protection controls with current MA Wellhead Protection Regulations 310 CMR 22.21(2). If there are no local controls or they do not meet the current regulations, adopt controls that meet 310 CMR 22.21(2). For more information on DEP land use controls see

- http://mass.gov/dep/brp/dws/protect.htm.
- ✓ If local controls do not regulate floordrains, be sure to include floordrain controls that meet 310 CMR 22.21(2).

Other land uses and activities within the Zone II that are potential sources of contamination are included in Table 2. Refer to Appendix B for more information about these land uses. Identifying potential sources of contamination is an important initial step in protecting your drinking water sources. Further local investigation will provide more in-depth information and may identify new land uses and activities that are potential sources of contamination. Once potential sources of contamination are identified, specific recommendations like those below should be used to better protect your water supply.

# Section 3: Source Water Protection Conclusions and Recommendations

#### **Current Land Uses and Source Protection:**

As with many water supply protection areas, the system Zone IIs contain potential sources of contamination. However, source protection measures reduce the risk of actual contamination, as illustrated in Figure 2. The water supplier is commended for taking an active role in promoting source protection measures in the Water Supply Protection Areas through:

- The funding of Open Space acquisition to protect Zone IIs.
- Taking an active role in educating consumers by sending out news letters twice a year on "How to Protect Your Water Supply".

#### **Source Protection Recommendations:**

To better protect the sources for the future:

- ✓ Continue to inspect the Zone I regularly, and when feasible, remove any non-water supply activities.
- ✓ Educate businesses and continue to educate residents on ways they can help you to protect drinking water sources.
- ✓ Work with emergency response teams to ensure that they are aware of the

# Top 5 Reasons to Develop a Local Wellhead Protection Plan

- Reduces Risk to Human Health
- Cost Effective! Reduces or Eliminates Costs Associated With:
- Increased groundwater monitoring and treatment
- Water supply clean up and remediation
- Replacing a water supply
- Purchasing water
- Supports municipal bylaws, making them less likely to be challenged
- Ensures clean drinking water supplies for future generations
- **9** Enhances real estate values clean drinking water is a local amenity. A community known for its great drinking water in a place people want to live and businesses want to locate.



- stormwater drainage in your Zone II and to cooperate on responding to spills or accidents.
- Partner with local businesses to ensure the proper storage, handling, and disposal of hazardous materials.
- ✓ Monitor progress on any ongoing remedial action conducted for the known oil or contamination sites.
- ✓ Work with farmers in your protection areas to make them aware of your water supply and to encourage the use of a NRCS farm plan to protect water supplies.
- ✓ Develop and implement a Wellhead Protection Plan.

#### **Conclusions:**

These recommendations are only part of your ongoing local drinking water source protection. Additional source protection recommendations are listed in Table 3, the Key Issues above and Appendix A.

DEP staff, informational documents, and resources are available to help you build on this SWAP report as you continue to improve drinking water protection in your community. The Department's Wellhead Protection Grant Program and Source Protection Grant Program provide funds to assist public water suppliers in

**Table 3: Current Protection and Recommendations** 

<b>Protection Measures</b>	Status	Recommendations	
Zone I			
Does the Public Water Supplier (PWS) own or control the entire Zone I?	YES	Follow Best Management Practices (BMP's) that focus on good housekeeping, spill prevention, and operational practices to reduce the use and release of hazardous materials.	
Is the Zone I posted with "Public Drinking Water Supply" Signs?	YES	Additional economical signs are available from the Northeast Rural Water Association (802) 660-4988.	
Is Zone I regularly inspected?	YES	Continue daily inspections of drinking water protection areas.	
Are water supply-related activities the only activities within the Zone I?	NO	Continue monitoring non-water supply activities in Zone Is.	
Municipal Controls (Zoning Bylaws, He	alth Regulat	ions, and General Bylaws)	
Does the municipality have Wellhead Protection Controls that meet 310 CMR 22.21(2)?		The Town does not have an "Aquifer Protection District" bylaw that meets DEP's requirements for wellhead protection. Refer to www.state.ma.us/dep/brp/dws/ for model bylaws and health regulations, and current regulations.	
Do neighboring communities protect the Zone II areas extending into their communities?	n/a		
Planning			
Does the PWS have a Wellhead Protection Plan?	NO	Develop a wellhead protection plan. Follow "Developing a Local Wellhead Protection Plan" available at: www.state. ma.us/dep/brp/dws/.	
Does the PWS have a formal "Emergency Response Plan" to deal with spills or other emergencies?  YES		Augment plan by developing a joint emergency response plan with fire department, Board of Health, DPW, and local and state emergency officials. Coordinate emergen response drills with local teams.	
Does the municipality have a wellhead protection committee?	NO	Establish committee; include representatives from citizens' groups, neighboring communities, and the business community.	
Does the Board of Health conduct inspections of commercial and industrial activities?	YES	For more guidance see "Hazardous Materials Management: A Community's Guide" at www.state.ma.us/dep/brp/dws/files/hazmat.doc	
Does the PWS provide wellhead protection education?	YES	Aim additional efforts at commercial, industrial and municipal uses within the Zone II.	

addressing water supply source protection through local projects. Protection recommendations discussed in this document may be eligible for funding under the Grant Program. Please note: each spring DEP posts a new Request for Response for the grant program (RFR).

Other grants and loans are available through the Drinking Water State Revolving Loan Fund, the Clean Water State Revolving Fund, and other sources. For more information on grants and loans, visit the Bureau of Resource Protection's Municipal Services web site at: http://mass.gov/dep/brp/mf/mfpubs.htm.

The assessment and protection recommendations in this SWAP report are provided as a tool to encourage community discussion, support ongoing source protection efforts, and help set local drinking water protection priorities. Citizens and community officials should use this SWAP report to spur discussion of local drinking water protection measures. The water supplier should supplement this SWAP report with local information on potential sources of contamination and land uses. Local information should be maintained and updated periodically to reflect land use changes in the Zone II. Use this information to set priorities, target inspections, focus education efforts, and to develop a long-term drinking water source protection plan.

### **Section 4: Appendices**

- A. Protection Recommendations
- B. Regulated Facilities within the Water Supply Protection Area
- C. Table of Tier Classified Oil and/or Hazardous Material Sites within the Water Supply Protection Areas
- D. Additional Documents on Source Protection

#### What is a Zone III?

A Zone III (the secondary recharge area) is the land beyond the Zone II from which surface and ground water drain to the Zone II and is often coincident with a watershed boundary.

The Zone III is defined as a secondary recharge area for one or both of the following reasons:

- The low permeability of underground water bearing materials in this area significantly reduces the rate of groundwater and potential contaminant flow into the Zone II.
- 2. The groundwater in this area discharges to a surface water feature such as a river, rather than discharging directly into the aquifer.

The land uses within the Zone III are assessed only for sources that are shown to be groundwater under the direct influence of surface water.

#### **Additional Documents:**

To help with source protection efforts, more information is available by request or online at mass.gov/dep/brp/dws including:

- 1. Water Supply Protection Guidance Materials such as model regulations, Best Management Practice information, and general water supply protection information.
- 2. MA DEP SWAP Strategy
- 3. Land Use Pollution Potential Matrix
- 4. Draft Land/Associated Contaminants Matrix

# APPENDIX B: REGULATED FACILITIES WITHIN THE WATER SUPPLY PROTECTION AREA

# **DEP Permitted Facilities**

DEP Facility Number	Facility Name	Street Address	Town	Permitted Activity	Activity Class
158476	CONCRETE SERVICE INC	116 WORCESTER RD	N. GRAFTON	Generator of Hazardous Waste	Very Small Quantity Generator of Hazardous Waste
158476	CONCRETE SERVICE INC	116 WORCESTER RD	N. GRAFTON	Generator of Hazardous Waste	Large Quantity Generator of Hazardous Waste
315271	CONCRETE SERVICE INC	116 WORCESTER RD	N. GRAFTON	Industrial Wastewater Holding Tank Approval	Industrial Waste Water Holding Tank
194039	CONCRETE SERVICES	116 WORCESTER RD	WORCESTER	Plant	Air Quality Permit
177222	CUMBERLAND FARMS #2015	16 UPTON ST	GRAFTON	Fuel Dispenser	Fuel Dispenser
264422	CUMBERLAND FARMS #2062	2 MAIN ST	GRAFTON	Fuel Dispenser	Fuel Dispenser
261337	GIBBS OIL 1704	94 WORCESTER ST	GRAFTON	Fuel Dispenser	Fuel Dispenser
230591	GIBBS OIL CO LTD PARTNERS	94 WORCESTER ST	GRAFTON	Generator of Hazardous Waste	Very Small Quantity Generator of Waste Oil or PCBs
328867	STOP & SHOP	WORCESTER ST	GRAFTON	Generator of Hazardous Waste	Very Small Quantity Generator of Waste Oil or PCBs
51162	WASHINGTON MILLS	20 NO.MAIN ST	GRAFTON	Plant	Air Quality Permit
328308	WASHINGTON MILLS	20 NORTH MAIN ST	GRAFTON	Toxics Use Reduction Filer	Large Quantity Toxics User

DEP Facility Number	Facility Name	Street Address	Town	Permitted Activity	Activity Class
328311	WASHINGTON MILLS	20 NORTH MAIN ST	GRAFTON	Generator of Hazardous Waste	Very Small Quantity Generator of Hazardous Waste
328311	WASHINGTON MILLS	20 NORTH MAIN ST	GRAFTON	Generator of Hazardous Waste	Very Small Quantity Generator of Waste Oil or PCBs

Note: This appendix includes only those facilities within the water supply protection area(s) that meet state reporting requirements and report to the appropriate agencies. Additional facilities may be located within the water supply protection area(s) that should be considered in local drinking water source protection planning.

# APPENDIX C – Table of Tier Classified Oil and/or Hazardous Material Sites within the Water Supply Protection Areas for South Grafton Water District

DEP's datalayer depicting oil and/or hazardous material (OHM) sites is a statewide point data set that contains the approximate location of known sources of contamination that have been both reported and classified under Chapter 21E of the Massachusetts General Laws. Location types presented in the layer include the approximate center of the site, the center of the building on the property where the release occurred, the source of contamination, or the location of an on-site monitoring well. Although this assessment identifies OHM sites near the source of your drinking water, the risks to the source posed by each site may be different. The kind of contaminant and the local geology may have an effect on whether the site poses an actual or potential threat to the source.

The DEP's Chapter 21E program relies on licensed site professionals (LSPs) to oversee cleanups at most sites, while the DEP's Bureau of Waste Site Cleanup (BWSC) program retains oversight at the most serious sites. This privatized program obliges potentially responsible parties and LSPs to comply with DEP regulations (the Massachusetts Contingency Plan – MCP), which require that sites within drinking water source protection areas be cleaned up to drinking water standards.

For more information about the state's OHM site cleanup process to which these sites are subject and how this complements the drinking water protection program, please visit the BWSC web page at <a href="http://www.state.ma.us/dep/bwsc">http://www.state.ma.us/dep/bwsc</a>. You may obtain site -specific information two ways: by using the BWSC Searchable Sites database at <a href="http://www.state.ma.us/dep/bwsc/sitelist.htm">http://www.state.ma.us/dep/bwsc/sitelist.htm</a>, or you may visit the DEP regional office and review the site file. These files contain more detailed information, including cleanup status, site history, contamination levels, maps, correspondence and investigation reports, however you must call the regional office in order to schedule an appointment to view the file.

The table below contains the list of Tier Classified oil and/or Hazardous Material Release Sites that are located within your drinking water source protection area.

**Table 1**: Bureau of Waste Site Cleanup Tier Classified Oil and/or Hazardous Material Release Sites (Chapter 21E Sites) - Listed by Release Tracking Number (RTN)

RTN	Release Site Address	Town	Contaminant Type
2-00206	120 MAIN STREET	GRAFTON	Oil

For more location information, please see the attached map. The map lists the release sites by RTN.