

# Massachusetts Department of Environmental Protection Source Water Assessment and Protection (SWAP) Report for

# **Hanover Water Department**

#### What is SWAP?

The Source Water Assessment and Protection (SWAP) program, established under the federal Safe Drinking Water Act, requires every state to:

- inventory land uses within the recharge areas of all public water supply sources;
- assess the suscepti bility of drinking water sources to contamination from these land uses; and
- publicize the results to provide support for improved protection.

# Susceptibility and Water Quality

Susceptibility is a measure of a water supply's potential to become contaminated due to land uses and activities within its recharge area.

A source's susceptibility to contamination does *not* imply poor water quality.

Water suppliers protect drinking water by monitoring for more than 100 chemicals, disinfecting, filtering, or treating water supplies, and using source protection measures to ensure that safe water is delivered to the tap.

Actual water quality is best reflected by the results of regular water tests. To learn more about your water quality, refer to your water supplier's annual Consumer Confidence Reports.

# **Table 1: Public Water System Information**

PWS Name	Hanover Water Department				
PWS Address	40 Pond Street				
City/Town	Hanover, Massachusetts				
PWS ID Number	4122000				
Local Contact	Douglas N. Billings				
Phone Number	(781) 826-3189				

# Introduction

We are all concerned about the quality of the water we drink. Drinking water wells may be threatened by many potential contaminant sources, including storm runoff, road salting, and improper disposal of hazardous materials. Citizens and local officials can work together to better protect these drinking water sources.

# **Purpose of this report:**

This report is a planning tool to support local and state efforts to improve water supply protection. By identifying land uses within water supply protection areas that may be potential sources of contamination, the assessment helps focus protection efforts on appropriate Best Management Practices (BMPs) and drinking water source protection measures.

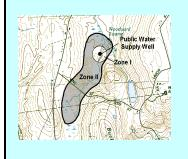
Refer to Table 3 for Recommendations to address potential sources of contamination. Department of Environmental Protection (DEP) staff are available to provide information about funding and other resources that may be available to your community.

# This report includes the following sections:

- 1. Description of the Water System
- 2. Land Uses within Protection Areas
- 3. Source Water Protection Conclusions and Recommendations
- 4. Appendices

# What is a Protection Area?

A well's water supply protection area is the land around the well where protection activities should be focused. Each well has a Zone I protective radius and a Zone II protection area.



# Glossary

**Aquifer:** An underground waterbearing layer of permeable material that will yield water in a usable quantity to a well.

**Hydrogeologic Barrier:** An underground layer of impermeable material (i.e. clay) that resists penetration by water.

**Recharge Area:** The surface area that contributes water to a well.

**Zone 1:** The area closest to a well; a 100 to 400 foot radius proporti onal to the well's pumping rate. This area should be owned or controlled by the water supplier and limited to water supply activities.

Zone II: The primary recharge area for the aquifer. This area is defined by hydrogeologic studies that must be approved by DEP. Refer to the attached map to determine the land within your Zone II.

# Section 1: Description of the Water System

Zone II #: 207 Susceptibility: High

Well Names	Source IDs
Philip C. Beal Well #1	4122000-09G
Philip C. Beal Well #2	4122000-10G

Zone II #: 255 Susceptibility: High

Well Names	Source IDs
Pond Street Well #1	4122000-01G
Pond Street Well #2	4122000-05G
Pond Street Well #3	4122000-08G

Zone II #: 280 Susceptibility: High

Well Names	Source IDs
Hanover Street Well #1	4122000-03G
Hanover Street Well #2	4122000-04G

Zone II #: 281 Susceptibility: Moderate

Well Names	Source IDs
Broadway Well #1	4122000-06G
Broadway Well #2	4122000-07G

Hanover Water Department receives its water from nine groundwater wells located in four Zone II recharge areas (see above table). The wells are located in the town of Hanover, however the Zone IIs extend into the neighboring communities of Norwell and Penbroke. Each well has a Zone I of 400 feet. The wells are located in an aquifer with a high vulnerability to contamination due to the absence of hydrogeologic barriers (i.e. clay) that can prevent contaminant migration. Please refer to the attached map to view the boundaries of the Zone Is and Zone IIs.

Disinfectant is added at Pond Street Wells, Hanover Street Wells and Beal Wells. Pond Street and Beal Street Wells are filtered to remove small particles, and organisms such as sediment, iron and manganese. Additionally, all of the wells are treated for corrosion control through potassium hydroxide addition. For current information on monitoring results and treatment, please contact the Public Water System contact person listed above in Table 1 for a copy of the most recent Consumer Confidence Report. Drinking water monitoring reporting data are also available on the web at http://www.epa.gov/safewater/ccr1.html.

# Section 2: Land Uses in the Protection Areas

A mixture of forest and residential land uses dominates the Zone IIs for Hanover with smaller areas of commercial land uses (refer to attached map for details). Land uses and activities that are potential sources of contamination are listed in Table 2, with further detail provided in the Table of Regulated Facilities and Table of Underground Storage Tanks in Appendix A.

# **Key Land Uses and Protection Issues include:**

- 1. Zone I Issues
- 2. Residential land uses
- 3. Transportation corridors
- 4. Hazardous materials storage and use
- 5. Oil or hazardous material contamination sites
- 6. Comprehensive wellhead protection planning

The overall ranking of susceptibility to contamination for the system is high, based on the presence of at least one high threat land use within the water supply protection areas, as seen in Table 2.

1. Zone I Issues – The Zone I for each of the wells is a 400 foot radius around the wellhead. Massachusetts drinking water regulations (310 CMR 22.00 Drinking Water) requires public water suppliers to own the Zone I, or control the Zone I through a conservation restriction. The nine Zone Is for the wells are owned or controlled by the public water system. Only water supply activities are allowed in the Zone I. However, many public water supplies were developed prior to the Department's regulations and contain non water supply activities such as homes and public roads. The following non water supply activities occur in the Zone Is of the system wells:

**Pond Street Well #1 4122000-01G** – Parking for approximately six Water Department vehicles occurs within the Zone I.

#### **Zone I Recommendations:**

- ✓ To the extent possible, remove all non water supply activities from the Zone Is to comply with DEP's Zone I requirements.
- ✓ Use BMPs for the storage, use, and disposal of hazardous materials such as water supply chemicals and maintenance chemicals.
- ✓ Do not use or store pesticides, fertilizers or road salt within the Zone I.
- ✓ Keep any new non water supply activities out of the Zone I.

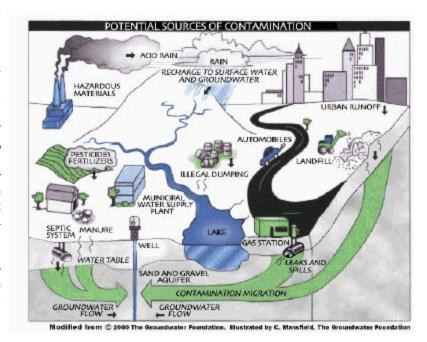
# Benefits of Source Protection

Source Protection helps protect public health and is also good for fiscal fitness:

- Protects drinking water quality at the source
- Reduces monitoring costs through the DEP Waiver Program
- Treatment can be reduced or avoided entirely, saving treatment costs
- Prevents costly contamination clean-up
- Preventing contamination saves costs on water purchases, and expensive new source development

Contact your regional DEP office for more information on Source Protection and the Waiver Program.

- 2. Residential Land Uses Residential land uses are common throughout the Zone IIs. None of the areas have public sewers, and so all use septic systems. If managed improperly, activities associated with residential areas can contribute to drinking water contamination. Common potential sources of contamination include:
- Septic Systems Improper disposal of household hazardous chemicals to septic systems is a potential source of contamination to the groundwater because septic systems lead to the ground. If septic systems fail or are not properly maintained they can be a potential source of microbial contamination.
- Household Hazar dous Materials -Hazardous materials may include automotive wastes, paints, solvents,



- pesticides, fertilizers, and other substances. Improper use, storage, and disposal of chemical products used in homes are potential sources of contamination.
- **Heating Oil Storage** If managed improperly, Underground and Aboveground Storage Tanks (UST and AST) can be potential sources of contamination due to leaks or spills of the fuel oil they store.
- Stormwater Catch basins transport stormwater from roadways and adjacent properties to the ground. As flowing stormwater travels, it picks up debris and contaminants from streets and lawns. Common potential contaminants include lawn chemicals, pet waste, and contaminants from automotive leaks, maintenance, washing, or accidents.

## **Residential Land Use Recommendations:**

- ✓ Educate residents on best management practices (BMPs) for protecting water supplies. Distribute the fact sheet "Residents Protect Drinking Water" available in Appendix C and on www.mass.gov/dep/brp/dws/protect.htm, which provides BMPs for common residential issues.
- Work with planners to control new residential developments in the water supply protection areas.
- ✓ Promote BMPs for stormwater management and pollution controls. Visit DEP's web site for additional information and assistance at http://www.state.ma.us/dep/brp/wm/nonpoint.htm.
- **3. Transportation Corridors -** Route 3 runs through the Zone II for the Pond Street Wells. Local roads are common throughout the Zone IIs. Roadway construction, maintenance, and typical highway use can all be potential sources of contamination. Accidents can lead to spills of gasoline and other potentially dangerous transported chemicals. Roadways are frequent sites for illegal dumping of hazardous or other potentially harmful wastes. De-icing salt, automotive chemicals and other debris on roads are picked up by stormwater and wash in to catchbasins.

# **Transportation Corridor Recommendations:**

✓ Wherever possible, ensure that drains discharge stormwater outside of the

# Zone I.

- ✓ Identify stormwater drains and the drainage system along transportation corridors. If maps aren't yet available, work with town officials to investigate mapping options such as the upcoming Phase II Stormwater Rule requiring some communities to complete stormwater mapping.
- ✓ Work with local emergency response teams to ensure that any spills within the Zone II can be effectively contained. Review storm drainage maps with emergency response teams.
- ✓ Work with the Town and State to best manage stormwater in the Zone II. Best management practices include street sweeping, vegetative swales, and regular catch basin inspection, cleaning and maintenance.
- **4. Hazardous Materials Storage and Use** Small areas of the Zone IIs are used for commercial land uses. Activities associated with commercial and industrial land use are often the

 $(Continued\,on\,page\,7)$ 

#### What are "BMPs?"

Best Management Practices (BMPs) are measures that are used to protect and improve surface water and groundwater quality. BMPs can be <u>structural</u>, such as oil & grease trap catch basins, <u>nonstructural</u>, such as hazardous waste collection days or <u>managerial</u>, such as employee training on proper disposal procedures.

# For More Information

Contact I sabel Collins in DEP's Lakeville Office at (508) 942-2726 for more information and assistance on improving current protection measures.

Copies of this report have been provided to the public water supplier, board of health, and the town.

# **Source Protection Decreases Risk**

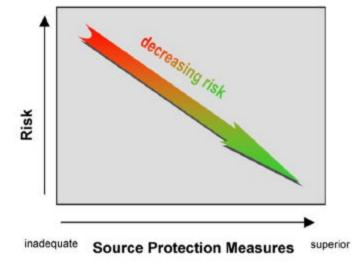


Figure 2: Risk of contamination decreases as source protection increases. This is true for public water systems of any susceptibility ranking, whether High, Moderate, or Low.

## Potential Source of Contamination vs. Actual Contamination

The activities listed in Table 2 are those that typically use, produce, or store contaminants of concern, which, <u>if managed improperly</u>, are potential sources of contamination (PSC).

It is important to understand that a release may never occur from the potential source of contamination provided facilities are using best management practices (BMPs). If BMPs are in place, the actual risk may be lower than the threat ranking identified in Table 2. Many potential sources of contamination are regulated at the federal, state and/or local levels, to further reduce the risk.

# Table 2: Land Use in the Protection Areas (Zones I and II)

For more information, refer to Appendix A: Regulated Facilities within the Water Supply Protection Area

Activities	Quantity	Threat*	Zone II#	Potential Source of Contamination				
Commercial								
Body Shops	5	Н	#255 & #280	Vehicle paints, solvents, and primer products: improper management				
Gas Stations	2	Н	#207	Automotive fluids and fuels: spills, leaks, or improper handling or storage				
Service Stations/ Auto Repair Shops	5	Н	#255 & #280	Automotive fluids and solvents: spills, leaks, or improper handling				
Dry Cleaners	1	Н	#255	Solvents and wastes: spills, leaks, or improper handling				
Medical Facilities	4	М	#280	Biological, chemical, and radioactive wastes: spills, leaks, or improper handling or storage (1 Veterinarian and 3 Dental Offices)				
Industrial								
Fuel Oil Distributors	1	Н	#255	Fuel oil: spills, leaks, or improper handling or storage				
Residential								
Fuel Oil Storage (at residences)	Numerous	M	All	Fuel oil: spills, leaks, or improper handling				
Lawn Care / Gardening	Numerous	M	All	Pesticides: over-application or improper storage and disposal				
Septic Systems / Cesspools	Numerous	M	All	Hazardous chemicals: microbial contaminants, and improper disposal				

<sup>\*</sup>See Notes for Table 2 on page 6.

# Table 2 Continued: Land Use in the Protection Areas (Zones I and II)

For more information, refer to Appendix A: Regulated Facilities within the Water Supply Protection Area

Activities	Quantity	Threat*	Zone II#	Potential Source of Contamination				
Miscellaneous								
Fishing/Boating	1	L	#207	Fuel and other chemical spills, microbial contaminants				
Oil or Hazardous Material Sites	1		#255	Tier Classified Oil or Hazardous Materials Sites are not ranked due to their site-specific character. Individual sites are identified in Appendix B.				
Small quantity hazardous waste generators	Few	М	All	Hazardous materials and waste: spills, leaks, or improper handling or storage				
Stormwater Drains/ Retention Basins	Numerous	L	All	Debris, pet waste, and chemicals in stormwater from roads, parking lots, and lawns				
Transportation Corridors	Numerous	М	All	Fuels and other hazardous materials: accidental leaks or spills; pesticides: over-application or improper handling				
Underground Storage Tanks	3	Н	#207 & #255	Stored materials: spills, leaks, or improper handling				
Very Small Quantity Hazardous Waste Generator	Few	L	All	Hazardous materials and waste: spills, leaks, or improper handling or storage				
Water Treatment Sludge Lagoon	3	М	#207, #255 & #281	Sludge and wastewater: improper management				

### **Notes For Table 2:**

- 1. When specific potential contaminants are not known, typical potential contaminants or activities for that type of land use are listed. Facilities within the watershed may not contain all of these potential contaminant sources, may contain other potential contaminant sources, or may use Best Management Practices to prevent contaminants from reaching drinking water supplies.
- 2. For more information on regulated facilities, refer to Appendix B: Regulated Facilities within the Water Supply Protection Area information about these potential sources of contamination.
- 3. For information about Oil or Hazardous Materials Sites in your protection areas, refer to Appendix C: Tier Classified Oil and/or Hazardous Material Sites.
- \* THREAT RANKING The rankings (high, moderate or low) represent the relative threat of each land use compared to other PSCs. The ranking of a particular PSC is based on a number of factors, including: the type and quantity of chemicals typically used or generated by the PSC; the characteristics of the contaminants (such as toxicity, environmental fate and transport); and the behavior and mo bility of the pollutants in soils and groundwater.

#### (Continued from page 4)

greatest concern when evaluating water supply protection. Many small businesses and industries use hazardous materials, produce hazardous waste products, and/or store large quantities of hazardous materials in UST/AST. If hazardous materials are improperly stored, used, or disposed, they become potential sources of contamination. Hazardous materials should <u>never</u> be disposed of to a septic system or floor drain leading directly to the ground.

## **Hazardous Materials Storage and Use Recommendations:**

- ✓ Educate local businesses on best management practices for protecting water supplies. Distribute the fact sheet "Businesses Protect Drinking Water" available in Appendix C and on www.mass.gov/dep/brp/dws/protect.htm, which provides BMP's for common business issues.
- ✓ Work with local businesses to register those facilities that are unregistered generators of hazardous waste or waste oil. Partnerships between businesses, water suppliers, and communities enhance successful public drinking water protection practices.
- ✓ Educate local businesses on Massachusetts floordrain requirements. See brochure "Industrial Floor Drains" for more information.
- **5. Presence of Oil or Hazardous Material Contamination Sites** The Zone II for the Pond Street Wells contains one DEP Tier Classified Oil and/or Hazardous Material Release Site indicated on the map as Release Tracking Number 4-0001341. Refer to the attached map and Appendix B for more information.

# Oil or Hazardous Material Contamination Sites Recommendation:

- ✓ Monitor progress on any ongoing remedial action conducted for the known oil or contamination sites.
- **6. Protection Planning** Currently, Hanover has not submitted all of the information required for review of whether local controls meet DEP's Wellhead Protection regulations 310 CMR 22.21(2). Protection planning protects drinking water by managing the land area that supplies water to a well. A Wellhead Protection Plan coordinates community efforts, identifies protection strategies, establishes a timeframe for implementation, and provides a forum for public participation. There are resources available to help communities develop a plan for protecting drinking water supply wells.

# Top 5 Reasons to Develop a Local Wellhead Protection Plan

- Reduces Risk to Human Health
- Cost Effective! Reduces or Eliminates Costs Associated With:
- Increased groundwater monitoring and treatment
- Water supply clean up and remediation
- Replacing a water supply
- Purchasing water
- Supports municipal bylaws, making them less likely to be challenged
- Ensures clean drinking water supplies for future generations
- **6** Enhances real estate values clean drinking water is a local amenity. A community known for its great drinking water in a place people want to live and businesses want to locate.



# **Protection Planning Recommendations:**

- Establish a protection team, and use the team to implement the goals of the Wellhead Protection Plan for Hanover.
- ✓ Coordinate efforts with local officials to compare local wellhead protection controls with current MA Wellhead Protection Regulations 310 CMR 22.21 (2). If they do not meet the current regulations, adopt controls that meet 310 CMR 22.21(2). For more information on DEP land use controls see http://mass.gov/dep/brp/dws/protect.htm.
- ✓ If local controls do not regulate floordrains, be sure to include floordrain controls that meet 310 CMR 22.21(2).
- ✓ Work with town boards to review and provide recommendations on proposed development within your water supply protection areas. To obtain information on build-out analyses for the town, see the Executive Office of Environmental Affairs' community preservation web site, http://commpres.env.state.ma.us/.

Other land uses and activities within the Zone II include auto repair shops, gas stations, and fuel oil distributors. Refer to Table 2 and Appendix A for more information about these land uses.

(Continued on page 9)

**Table 3: Current Protection and Recommendations** 

<b>Protection Measures</b>	Status	Recommendations		
Zone I				
Does the Public Water Supplier (PWS) own or control the entire Zone I?  YES		Follow Best Management Practices (BMP's) that focus of good housekeeping, spill prevention, and operational practices to reduce the use and release of hazardous materials.		
Is the Zone I posted with "Public Drinking Water Supply" Signs?	YES	Additional economical signs are available from the Northeast Rural Water Association (802) 660-4988.		
Is Zone I regularly inspected?	YES	Continue daily inspections of drinking water protection areas.		
Are water supply-related activities the only activities within the Zone I?	YES	In the future don't allow any non-water supply activities in Zone Is.		
Municipal Controls (Zoning Bylaws, He	alth Regula	tions, and General Bylaws)		
Does the municipality have Wellhead Protection Controls that meet 310 CMR 22.21(2)?	NO	Hanover's "Aquifer Protection District" bylaw has not been reviewed to determine whether it meets DEP's requirements for wellhead protection. Refer to www.state. ma.us/dep/brp/dws/ for model bylaws and health regulations, and current regulations.		
Do neighboring communities protect the Zone II areas extending into their communities?	YES	Continue to work with neighboring municipalities to protect current and future water supplies within your towns.		
Planning				
Does the PWS have a Wellhead Protection Plan?	YES	Update plan as needed. Resources are available at "Developing a Local Wellhead Protection Plan" available at: www.state.ma.us/dep/brp/dws/.		
Does the PWS have a formal "Emergency Response Plan" to deal with spills or other emergencies?	NO	Develop a joint emergency response plan with fire department, Board of Health, DPW, and local and state emergency officials. Coordinate emergency response drills with local teams.		
Does the municipality have a wellhead protection committee?	NO	Establish committee; include representatives from citizens' groups, neighboring communities, and the business community.		
Does the Board of Health conduct inspections of commercial and industrial activities?	YES	For more guidance see "Hazardous Materials Management: A Community's Guide" at www.state.ma.us/ dep/brp/dws/files/hazmat.doc		
Does the PWS provide wellhead protection education?	NO	Provide source protection education to residents, schools and business owners within your Zone IIs.		

(Continued from page 7)

Identifying potential sources of contamination is an important initial step in protecting your drinking water sources. Further local investigation will provide more in-depth information and may identify new land uses and activities that are potential sources of contamination. Once potential sources of contamination are identified, specific recommendations like those below should be used to better protect your water supply.

# Section 3: Source Water Protection Conclusions and Recommendations

## **Current Land Uses and Source Protection:**

As with many water supply protection areas, the system Zone IIs contain potential sources of contamination. However, source protection measures reduce the risk of actual contamination, as illustrated in Figure 2. The water supplier is commended for taking an active role in promoting source protection measures in the Water Supply Protection Areas through:

- Coordination with Norwell to include local protection of the Zone II for the Pond Street Wells.
- Conducting daily inspections of the Zone Is.
- Gaining ownership or control of all the Zone I protection areas.
- Posting all of the Zone Is with "Public Drinking Water Supply Recharge Area" signs.

## **Source Protection Recommendations:**

To better protect the sources for the future:

- ✓ Establish a protection team to implement Hanover's Wellhead Protection Plan.
- ✓ Continue daily Zone I inspections, and when feasible, remove any non-water supply activities.
- ✓ Educate residents on ways they can help you to protect drinking water sources.
- ✓ Develop a formal "Emergency Response Plan".
- ✓ Work with emergency response teams to ensure that they are aware of the stormwater drainage in your Zone II and to cooperate on responding to spills or accidents.
- ✓ Partner with local businesses to ensure the proper storage, handling, and disposal of hazardous materials.
- ✓ Monitor progress on any ongoing remedial action conducted for the known oil or contamination sites.

#### Conclusions:

These recommendations are only part of your ongoing local drinking water source protection. Additional source protection recommendations are listed in Table 3, the Key Issues above and Appendix C.

DEP staff, informational documents, and resources are available to help you build on this SWAP report as you continue to improve drinking water protection in your community. Grants and loans are available through the Drinking Water State Revolving Loan Fund, the Clean Water State Revolving Fund, and other sources. For more information on grants and loans, visit the Bureau of Resource Protection's Municipal Services web site at: http://mass.gov/dep/brp/mf/mfpubs. htm.

#### What is a Zone III?

A Zone III (the secondary recharge area) is the land beyond the Zone II from which surface and ground water drain to the Zone II and is often coincident with a watershed boundary.

The Zone III is defined as a secondary recharge area for one or both of the following reasons:

- The low permeability of underground water bearing materials in this area significantly reduces the rate of groundwater and potential contaminant flow into the Zone II.
- 2. The groundwater in this area discharges to a surface water feature such as a river, rather than discharging directly into the aquifer.

The land uses within the Zone III are assessed only for sources that are shown to be groundwater under the direct influence of surface water.

# **Additional Documents:**

To help with source protection efforts, more information is available by request or online at mass.gov/dep/brp/dws including:

- 1. Water Supply Protection Guidance Materials such as model regulations, Best Management Practice information, and general water supply protection information.
- 2. MA DEP SWAP Strategy
- 3. Land Use Pollution Potential Matrix
- 4. Draft Land/Associated Contaminants Matrix

The assessment and protection recommendations in this SWAP report are provided as a tool to encourage community discussion, support ongoing source protection efforts, and help set local drinking water protection priorities. Citizens and community officials should use this SWAP report to spur discussion of local drinking water protection measures. The water supplier should supplement this SWAP report with local information on potential sources of contamination and land uses. Local information should be maintained and updated periodically to reflect land use changes in the Zone II. Use this information to set priorities, target inspections, focus education efforts, and to develop a long-term drinking water source protection plan.

# **Section 4: Appendices**

- A. Regulated Facilities within the Water Supply Protection Area
- B. Table of Tier Classified Oil and/or Hazardous Material Sites within the Water Supply Protection Areas
- C. Additional Documents on Source Protection

# DEP Permitted Facilities:

DEP Facility Number	Facility Name	Street Address	Town	Permitted Activity	Activity Class
31127	DEPENDABLE SEWING MACHINE SERVICE	819 WASHINGTON ST	_	Generator of Hazardous Waste	Very Small Quantity Generator of Hazardous Waste
34834	DEPENDABLE LAUNDERERS & CLEANERS	1376 WASHINGTON ST	HANOVER	Generator of Hazardous Waste	Small Quantity Generator
37818	AUTO ZONE #5115	880 WASHINGTON ST	HANOVER	Generator of Hazardous Waste	Large Quantity Generator of Hazardous Waste
38040	HANOVER BOARD OF HEALTH	118 ROCKLAND ST	_	Generator of Hazardous Waste	Large Quantity Generator of Hazardous Waste
39331	HANOVER LANDFILL	ROCKLAND ST/RTE 139	HANOVER	Sanitary Landfill	Landfill
39333	HANOVER TRANSFER & RECYCLING	ROCKLAND ST	HANOVER	Transfer Station	Transfer Station for Hazardous Material
39333	HANOVER TRANSFER STATION	HANOVER TRANSFER STATION	HANOVER	Generator of Hazardous Waste	Small Quantity Generator of Waste Oil or PCBs
39333	HANOVER TRANSFER STATION	HANOVER TRANSFER STATION	HANOVER	Generator of Hazardous Waste	Small Quantity Generator
131311	MCGEE PONTIAC TOYOTA	860 WASHINGTON ST	_	Generator of Hazardous Waste	Large Quantity Generator of Hazardous Waste
131311	MCGEE PONTIAC TOYOTA	860 WASHINGTON ST	HANOVER	Generator of Hazardous Waste	Small Quantity Generator
132315	NORTH RIVER AUTO SERVICE	309 COLUMBIA RD	HANOVER	Fuel Dispenser	Fuel Dispenser
132315	NORTH RIVER AUTO SERVICE	309 COLUMBIA RD	_	Generator of Hazardous Waste	Small Quantity Generator
132870	HANOVER WATER TREATMENT PLANT	40 POND ST	HANOVER	Surface Water Facility (BRP)	Surface Water Discharge
133324	FISHER AIR FASTENERS	785R WASHINGTON ST	HANOVER	Generator of Hazardous Waste	Very Small Quantity Generator of Hazardous Waste
186605	TOMS SERVICE STATION	209 COLUMBIA RD	HANOVER	Fuel Dispenser	Fuel Dispenser
186605	TOMS SERVICE STA	103 COLUMBIA RD	HANOVER	Generator of	Very Small Quantity Generator of

# **DEP Permitted Facilities:**

DEP Facility Number	Facility Name	Street Address	Town	Permitted Activity	Activity Class
				Hazardous Waste	Hazardous Waste
308655	CVS INC	35 COLUMBIA RD	I	Generator of Hazardous Waste	Small Quantity Generator
373970	BAGNELL AUTO SUPPLY	228 COLUMBIA RD	I		Small Quantity Generator of Waste Oil or PCBs

**DEP Permitted Facilities:** 

# **Underground Storage Tanks:**

Facility Name	Address	Town	Tank Material	Tank Type	Tank Leak Detection	Capacity (gal)	Contents
ALVIN HOLLIS & CO ID #78212	819 WASHINGTON ST	HANOVER	Steel	1 Wall	Inventory Record- Keeping	10000	Fuel Oil
			Steel	1 Wall	Inventory Record- Keeping	10000	Fuel Oil
			Steel	1 Wall	Inventory Record- Keeping	10000	Fuel Oil
			Steel	1 Wall	Inventory Record- Keeping	10000	Fuel Oil
NORTH RIVER AUTO SERVICE ID #30115	309 COLUMBIARD	HANOVER	Cathodic	2 Walls	Interstitial Monitoring	15000	Gasoline
			Cathodic	2 Walls	Interstitial Monitoring	8000	Gasoline
			Reinforced	2 Walls	Interstitial Monitoring	500	Waste Oil
TOM'S AUTO SERVICE ID #13344	209 COLUMBIA RD	HANOVER	Composite	2 Walls	Interstitial Monitoring	10000	Gasoline
			Composite	2 Walls	Interstitial Monitoring	8000	Gasoline
			Composite	2 Walls	Interstitial Monitoring	6000	Gasoline
			Steel	1 Wall		250	Waste Oil
VERIZON MASSACHUSETTS #511106 ID #13336	319 COLUMBIA RD	HANOVER	Reinforced	2 Walls	Interstitial Monitoring	1000	Diesel

For more information on underground storage tanks, visit the Massachusetts Department of Fire Services web site: http://www.state.ma.us/dfs/ust/ustHome.htm

Note: This appendix includes only those facilities within the water supply protection area(s) that meet state reporting requirements and report to the appropriate agencies. Additional facilities may be located within the water supply protection area(s) that should be considered in local drinking water source protection planning.

# APPENDIX B – Table of Tier Classified Oil and/or Hazardous Material Sites within the Water Supply Protection Areas

DEP's datalayer depicting oil and/or hazardous material (OHM) sites is a statewide point data set that contains the approximate location of known sources of contamination that have been both reported and classified under Chapter 21E of the Massachusetts General Laws. Location types presented in the layer include the approximate center of the site, the center of the building on the property where the release occurred, the source of contamination, or the location of an on-site monitoring well. Although this assessment identifies OHM sites near the source of your drinking water, the risks to the source posed by each site may be different. The kind of contaminant and the local geology may have an effect on whether the site poses an actual or potential threat to the source.

The DEP's Chapter 21E program relies on licensed site professionals (LSPs) to oversee cleanups at most sites, while the DEP's Bureau of Waste Site Cleanup (BWSC) program retains oversight at the most serious sites. This privatized program obliges potentially responsible parties and LSPs to comply with DEP regulations (the Massachusetts Contingency Plan – MCP), which require that sites within drinking water source protection areas be cleaned up to drinking water standards.

For more information about the state's OHM site cleanup process to which these sites are subject and how this complements the drinking water protection program, please visit the BWSC web page at <a href="http://www.state.ma.us/dep/bwsc">http://www.state.ma.us/dep/bwsc</a>. You may obtain site - specific information two ways: by using the BWSC Searchable Sites database at <a href="http://www.state.ma.us/dep/bwsc/sitelist.htm">http://www.state.ma.us/dep/bwsc/sitelist.htm</a>, or you may visit the DEP regional office and review the site file. These files contain more detailed information, including cleanup status, site history, contamination levels, maps, correspondence and investigation reports, however you must call the regional office in order to schedule an appointment to view the file.

The table below contains the list of Tier Classified oil and/or Hazardous Material Release Sites that are located within your drinking water source protection area.

**Table 1**: Bureau of Waste Site Cleanup Tier Classified Oil and/or Hazardous Material Release Sites (Chapter 21E Sites) - Listed by Release Tracking Number (RTN)

RTN	Release Site Address	Town	Contaminant Type	
4-0001341	MARTINIZING DRY CLEANERS	Hanover	Hazardous Material	

For more location information, please see the attached map. The map lists the release sites by RTN.

<sup>\*</sup> Site recently classified, not reflected in current GIS map.