


Highway Administrator's Report

Jonathan L. Gulliver May 2019



Tobin Bridge / Chelsea Curves Update





- Extended work zone NB
- Work zone SB
- Crews are working 24/7
- Progressing as scheduled
- Monitoring traffic
- Extensive public outreach campaign - ongoing



Charles River Dam Road Safety Improvements



Current Conditions

- No dedicated bike facilities
- People are biking in travel lanes and on the sidewalks
- Sidewalks on both sides
- 6 vehicular travel lanes
- No defined turn lane into Museum of Science

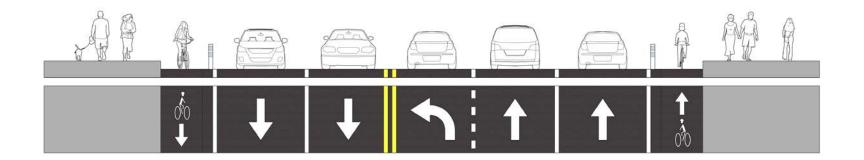


Charles River Dam Road Safety Improvements



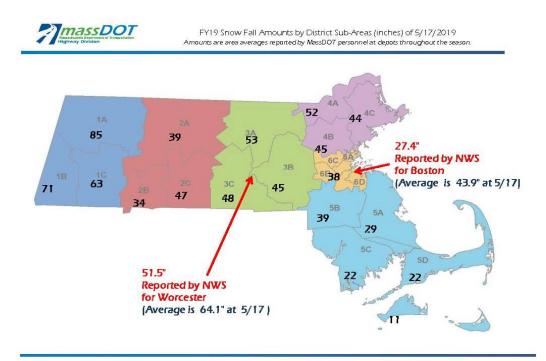
Design Overview

- Adds continuous bike lanes, separated where feasible
- Maintains existing sidewalks
- Removes 1 travel lane (5 total vehicle travel lanes)
- Provides 2 travel lanes in each direction
- Project Expected to start in July





Snow and Ice – Year End Update?



<u>Overview</u>

- 21 Statewide Events
- 391,847 tons of salt
- 1,782,597 gallons of liquid deicer
- 522,000 hours worked (MassDOT & Contracted)

<u>Cost</u>

- \$118,523,164 Budget
- \$90,038,212 Spent to Date
- \$24,431,295 Materials
- \$640,800 Equipment & Repairs