



Phase 2.2 Project Area: Image captured from the Charles River Magazine Beach Improvements Phase 2.2 Grassy Beach | Cambridge

Design and Engineering Landscape Architecure Section Joseph Silviera PLA

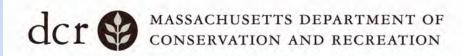


Governor Maura Healey

Lieutenant Governor Kim Driscoll

Energy and Environmental Secretary **Rebecca Tepper**

Department of Conservation and Recreation Commissioner Brian Arrigo



DCR MISSION

To protect, promote and enhance our common wealth of natural, cultural and recreational resources for the well-being of all.

and the second se



Meeting Logistics

- Two ways to ask questions during the meeting
 - Use chat feature
 - Raise your hand using the Zoom function, and you will be given permissions to unmute and speak.
- Please note that this pre-construction meeting will be recorded; the recording will be a public record.



Ødcr Site Locus Map Magazine Beach Improvements Phase 2.2 Grassy Beach | Cambridge Massachusetts

Legend





Magazine Beach: Phase 2.2 Limit of Work



Overall Park Aerial & Phase 2.2 Limit of Work

Magazine Beach Improvements Phase 2.2 Grassy Beach | Cambridge





Rendered Image: Phase 2.1 Powder Magazine Improvements



Rendered Image: Phase 2.2 Grassy Beach Improvements

Magazine Beach Design History Overview 2003 - Today

1. 2003 Masterplan project included 3 phases (1A, 1B, and Phase 2) Phase 1A &1B located west of Memorial Drive & Magazine St. intersection **1A** scope included: Improvements to Charles River park edge Completed: 2009 **1B** scope included: Recreational field improvments Completed: 2009

2. 2014 / 2015 Phase 2 design development starts: includes remainder of the site to the west and includes 3 phases (2.1, 2.2 & 2.3) **2.1** scope included: 1818 Powder Magazine and site improvements Completed: 2021

CURRENT PHASE 2.2:

improvements associated with the grassy lawn Status: Anticipated Early Fall 2025 Construction Start **2.3** Potential Future Scope when funding is available: Parking lot (between the Riverside Boat Club and the pool) Renovation

2.2 Scope includes: Observation deck & dock installation and site 3. 2018 Project: Canoe / kayake launch & overlook (adjacent to ballfield)

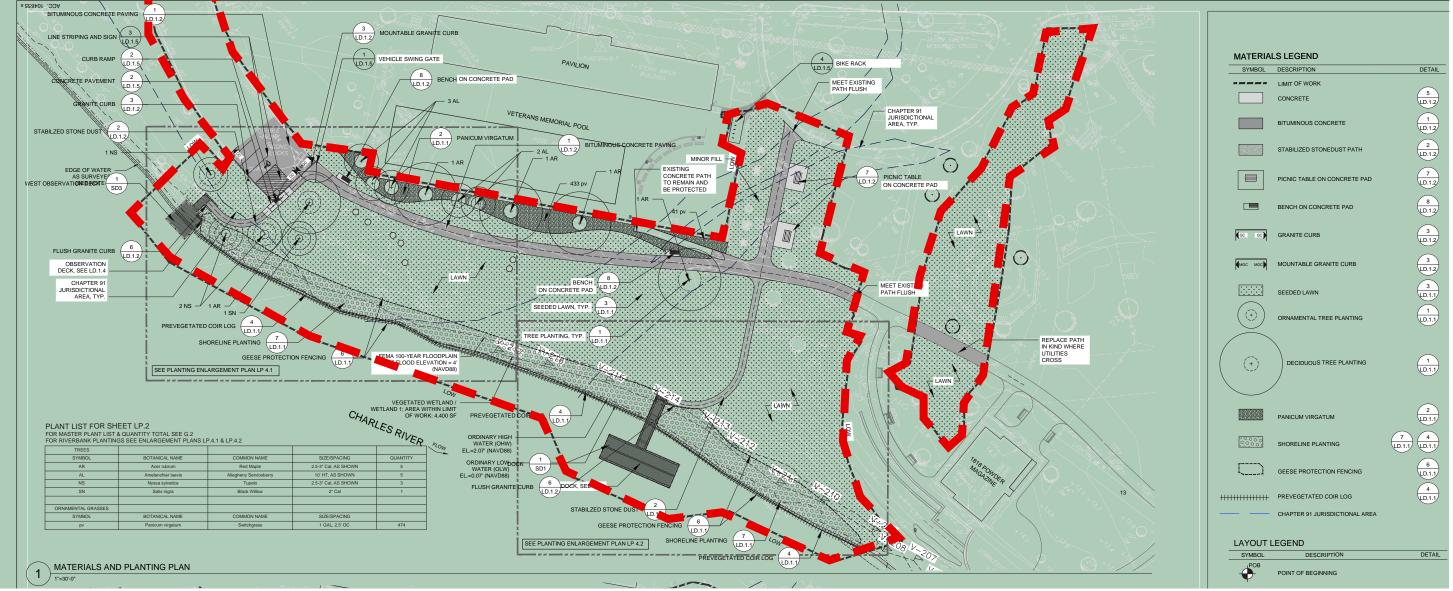


Design History Overview: 2003 - Today

Magazine Beach Improvements Phase 2.2 Grassy Beach | Cambridge

Project Cost \$2,138,000.00

Phase 2.2 Limit of Work: area of the Charles River Reservation bounded by Veterans' Pool to the east, Power House to the south, the Charles River to the west and the Magazine Beach Parking area to the north.



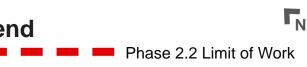
Phase 2.2 Scope: next phase of implementation of the master plan, including a river observation deck, a river dock, shoreline restoration, a "grassy beach" between Veterans' Pool and the river, accessible paths, benches, plantings, Powder Magazine utility undergrounding, and improvements to the eastern end of the parking lot.

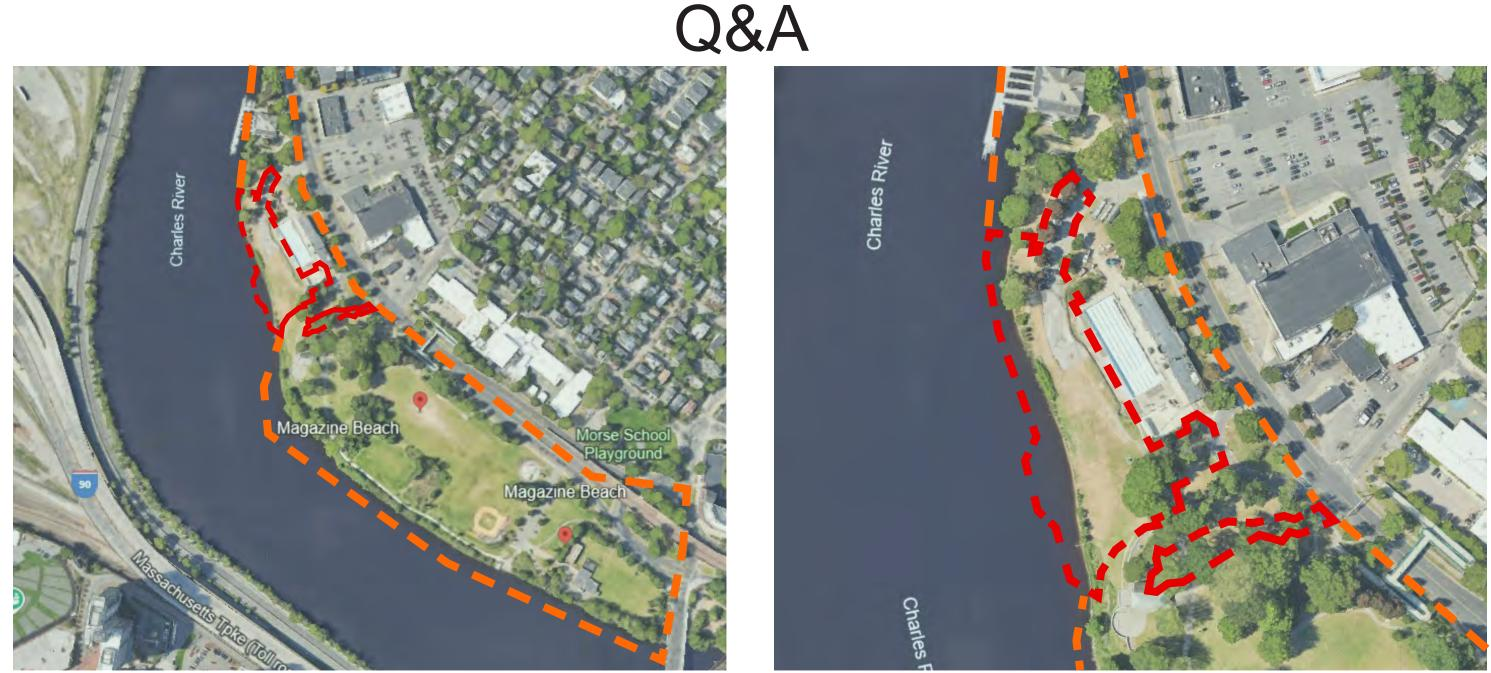




Massachusetts

Magazine Beach Improvements Phase 2.2 Grassy Beach | Cambridge





Magazine Beach: Overall Park Aerial

Magazine Beach: Phase 2.2 Limit of Work



Overall Park Aerial& Phase 2.2 Limit of Work

Magazine Beach Improvements Phase 2.2 Grassy Beach | Cambridge





Additional Information

- Recording, chat and tonight's slide deck will be available at:
 - www.mass.gov/dcr/past-public-meetings
- If you have comments on this project:
 - Submit online: www.mass.gov/dcr/public-comment
 - Deadline: Wednesday, May 21st, 2025

Please note: the contents of comments submitted to DCR, including your name, town and zip code, will be posted on DCR's website. Additional contact information provided, notably email address, will only be used for outreach on future updates to the subject project or property.

• If you wish to subscribe to a DCR general information or projectrelated listserv: contact DCR's Office of Community Relations via email at <u>mass.parks@mass.gov</u>