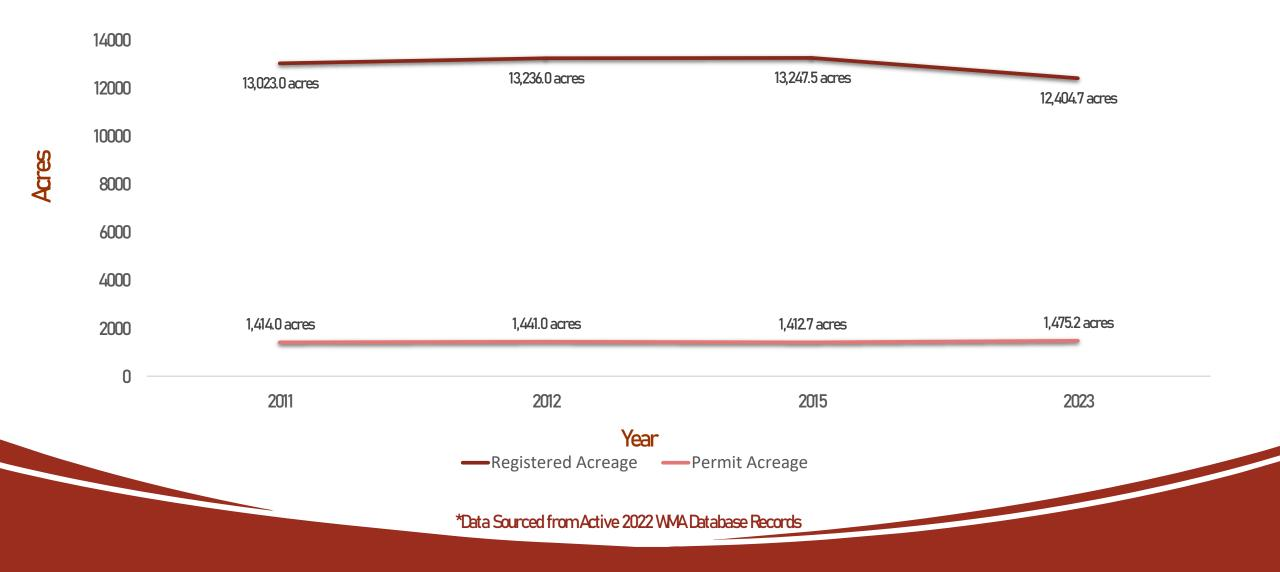
MassDEP WMA Cranberry Bogs

WMA Cranberry Program Acreage Review

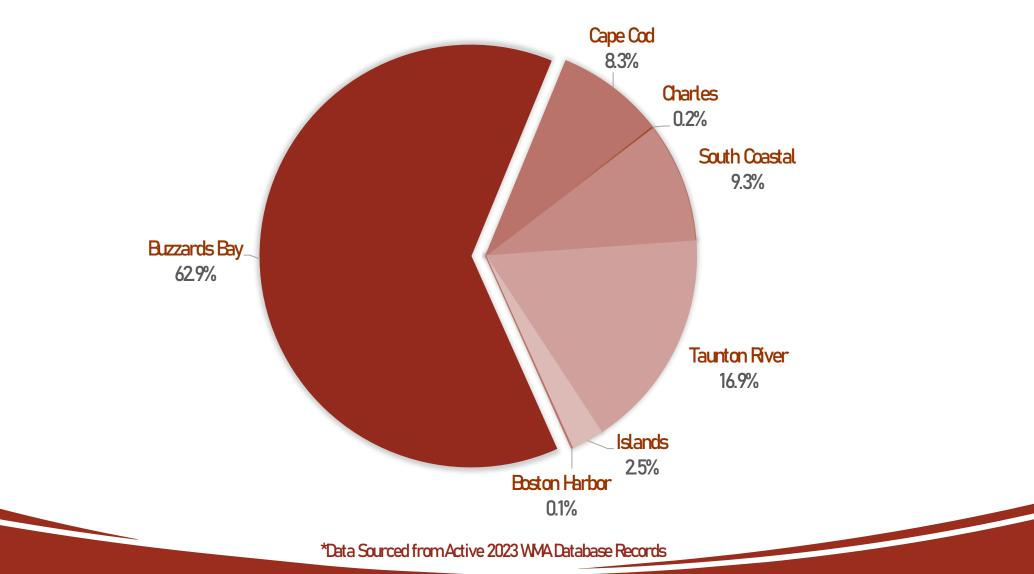
Presented by Branden Costa

Wetland Agricultural Analyst Bureau of Water Resources

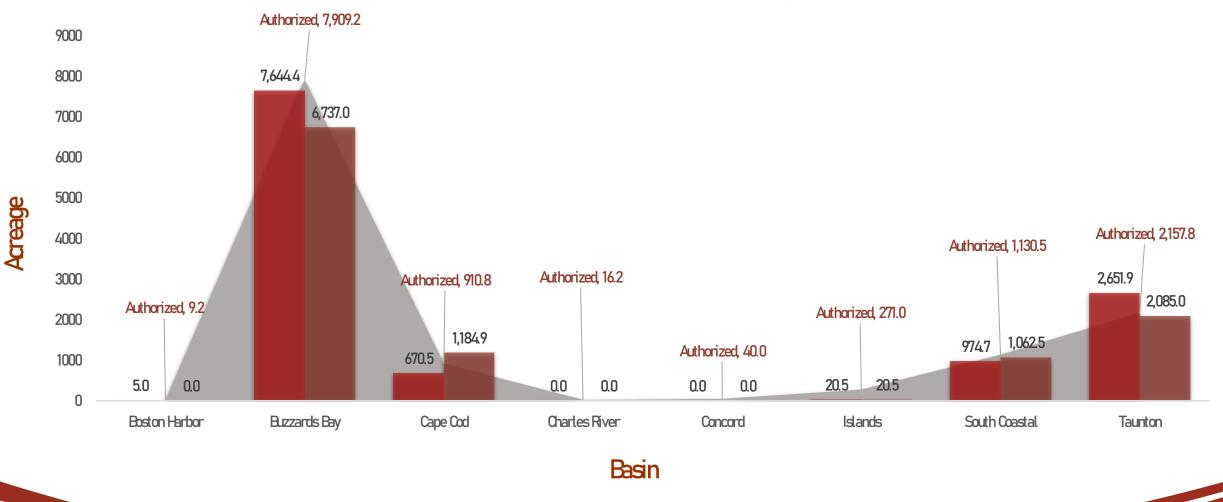
Registered Vs. Permitted Acreage (2011 – 2023)



2023 Cranberry Bog Acreage Percentage by Basin



2021-2022 Total Reported Acreage by Basin



■ Authorized ■ 2022 Reported Acreage ■ 2021 Reported Acreage

*Data Sourced from Active 2022 WMA Database Records

WMA Cranberry **Program Contact** Information

Branden Costa

Environmental Analyst Bureau of Water Resources - SERO (781) 719-7967

BrandenCosta2@mass.gov

Contact for:

- Transfers of Water Withdrawal Rights
- Annual Reporting
- 10-Year Renewals
- **Cranberry Bog GIS Layer**
- Withdrawal Sources GIS Layer

Nassde

WMA Cranberry Bogs