Town of Boxford Community Resilience Building Workshop

Community Resilience Building Workshop Summary of Findings April 2019





Prepared for the Town of Boxford Prepared by Harriman

OVERVIEW

Governor Charlie Baker signed Executive Order 569 (EO 569) *Establishing an Integrated Climate Change Strategy for the Commonwealth* in September 2016. EO 569 included components for the Secretary of Energy and Environmental Affairs and the Secretary of Public Safety to "establish a framework for each City and Town in the Commonwealth to assess its vulnerability to climate change and extreme weather events, and to identify adaptation options for its assets" and "provide technical assistance to Cities and Towns to complete vulnerability assessments, identify adaptation strategies, and begin implementation of these strategies." The Massachusetts Executive Office of Energy and Environmental Affairs (EEA) subsequently developed the Municipal Vulnerability Preparedness (MVP) program, designed to provide support for municipalities to begin the process of planning for climate change resiliency and implementing priority projects.

COMMUNITY NEED

Boxford is experiencing increasingly more unpredictable and severe weather that can potentially cause damage to the community. In recognition of the need to plan for future climate change and extreme weather events, Boxford applied for, and was awarded, a \$15,000 grant from the MVP program to complete an assessment and develop a resiliency plan using the Community Resilience Building (CRB) Framework (www.communityresiliencebuilding.com). The Town retained Harriman, an urban planning, architecture, and engineering firm with State-certified MVP providers, to conduct the planning and workshop facilitation during the CRB process.

PREPARATION FOR WORKSHOPS

A Core Group was established for this planning process:

- Alan Benson, Town Administrator
- Pat Canonica, Planning Board
- John Dold, Superintendent/Town Engineer
- Bob Hazelwood, Emergency Management Director/Permanent Building Committee
- Ross Povenmire, Land Use Director

The Core Group and Harriman held a kick-off meeting during the initial stages of the planning process to discuss previous planning efforts, characterize preliminary hazards and areas of concern, and begin to develop a list of key stakeholders to invite to participate in the CRB workshops. Discussions also included logistics of the workshops, including the invitation process and format of the half-day workshops.

To prepare workshop materials, the Core Group and Harriman reviewed various resources and publications, including:

- *Massachusetts State Hazard Mitigation and Climate Adaptation Plan* (2018), Massachusetts Emergency Management Authority and the Executive Office of Energy and Environmental Affairs
- State of the Climate (2018), National Oceanic and Atmospheric Administration (NOAA)
- Town of Boxford Facility Master Plan (2018), Harriman
- *NOAA Technical Report NESDIS 149-MA* (2017), North Carolina Institute for Climate Studies
- *Massachusetts Climate Change Projections* (2017), Massachusetts Executive Office of Energy and Environmental Affairs
- Merrimack Valley Region Multi-Hazard Mitigation Plan Update (2015), Merrimack Valley Planning Commission
- Boxford Master Plan (2008), Town of Boxford
- Open Space and Recreation Plan (2008), Town of Boxford

The Core Group and Harriman developed base maps using data provided by the Merrimack Valley Planning Commission regarding Boxford's critical facilities, water and wetland resources, and Federal Emergency Management Authority (FEMA) flood zones.

Ross Povenmire, Boxford's Land Use Director, distributed email invitations and preparatory information, including background information about the MVP program and the base maps to the identified stakeholders. The distributed preparatory information can be found in *Appendix A*. A public notice regarding the location and timing of the workshops was posted on the Town's website, in addition to distributing emailed invitations.

WORKSHOP PROCESS

Half-day workshops were held on Tuesday, December 4, 2018, and Thursday, December 13, 2018 in Meeting Room 1 at Boxford Town Hall. The agendas and presentations for each workshop are included in *Appendix B*. The goals of the workshops were to:

- Define top local natural and climate-related hazards of concern;
- Identify existing and future strengths and vulnerabilities;
- Develop prioritized actions for the community;
- Identify immediate opportunities to collaboratively advance actions to increase resilience.

Workshop I

Workshop 1 focused on identifying the Town's top hazards and determining if identified community features were strengths, vulnerabilities, or both given potential effects of the

identified hazards. The workshop on December 4 began with a formal welcome by Selectman Barbara Jessel. Harriman presented an overview of the workshop's agenda, introduced the Core Group and facilitators, and described the MVP program and the CRB workshop process. The presentation also reviewed recent climate events within the United States, climate projections for Massachusetts, and climate projections and potential impacts on Boxford. Finally, the presentation concluded with previously identified hazards in Boxford and introduced the small group exercises.

The workshop participants then divided into three small groups for focused discussions. The Core Group and Harriman determined the composition of each group prior to the workshop to ensure each group was composed of a mixture of stakeholders. Participants were

asked to characterize their top four priority hazards in Boxford and identify community vulnerabilities and strengths of Boxford's infrastructural, societal, and environmental features. Each group filled in the corresponding portion of the CRB Risk Matrix after identifying the priority hazards and community features.



WORKSHOP 1

Each group was also asked to identify and map the community vulnerabilities and strengths using the base maps (see *Appendix C* for the results). Facilitators were provided the following sample questions related to hazard characterization and community features from the CRB Workshop Guide:

- Hazards
 - o What hazards have impacted Boxford in the past/currently/future?
 - What effects will these hazards/changes have on Boxford in the future (5, 10, 25, years)?
 - o What is exposed to hazards and climate threats?
- Infrastructure
 - o What infrastructure is vulnerable to hazards? (transportation, schools, dams, churches, grocery stores, gas stations, etc.)
 - What infrastructure should be added to the map? (equipment storage locations, bridges on main streets/evacuation route, heating/cooling/emergency shelter center)
- Societal
 - o Are there any areas with vulnerable populations? (elderly, disabled, youth, special needs, etc.)

- What are the strengths and vulnerabilities of people in your community? (active civic groups, full-time police/fire/emergency services, strong communication for emergency information, etc.)
- Environmental
 - o What natural resources are important to Boxford?
 - o Are there any areas with vulnerable plants or animals?
 - o Are there any areas with Title V concerns?

Workshop participants reunited in a large group and a representative of each small group reported a brief summary of their group's discussion, top priority hazards, and community vulnerabilities and strengths.

Workshop 2

Workshop 2 focused on building upon the findings of Workshop 1 to develop action steps the Town can take to be more resilient to the projected impacts of climate change. The workshop on December 13 began with a review of Workshop 1's findings of the small groups and an overview of Workshop 2. Workshop participants then divided into the same three small groups used in Workshop 1. Participants were asked to briefly review the top four priority hazards and community vulnerabilities and strengths in Boxford from Workshop 1, identify actions to address community vulnerabilities and reinforce strengths, and prioritize actions and identify timeframe for each action. Each group filled in the corresponding portion of the CRB Risk Matrix after discussing priority of actions and associated timeframes.

Workshop participants reunited in a large group while facilitators compiled the listing of each group's top actions. During a lunch break, each participant was given four sticky dots and asked to place a dot next to their top priority action items. Facilitators then concluded the workshop with the results of the overall priority action items and described next steps for the MVP process and the community.



WORKSHOP 2 CREDIT: K. GRUBBS, IPSWICH RIVER WATERSHED ASSOCIATION

PUBLIC LISTENING SESSION

The findings from the workshops was presented to the public at a listening session on April 22, 2019 at a meeting of the Board of Selectmen. Meeting attendees included many of the members of the Core Team. A draft copy of this report was made available on the town's website prior to the listening session. A public notice regarding the location and timing of the listening session was also posted on the Town's website and sent electronically to all CRB Workshop invitees, members of relevant town boards and commissions, and Board of Selectmen. A copy of the public notice is included in *Appendix E* along with a summary of the questions received.

TOP HAZARDS AND VULNERABLE AREAS

When scientists talked about global warming in the 1990s, they focused on the average annual global temperature and sea level rise. Scientists now have more data, better computational models, and better observations to record and analyze what affects people most. Wildfires, hurricanes and associated extreme rainfalls, flooding, drought, and heat waves have all worsened due to climate change, in addition to the global temperature and sea level rise.

Public health is also being affected; the Centers for Disease Control and Prevention (CDC) has found that illnesses from mosquito, tick, and flea bites more than tripled in the United States from 2004-2016. New disease vectors are possible from newly invasive species, such as the Asian longhorned tick – the first invasive tick in the United States in approximately 80 years).

The presentation during Workshop 1 reviewed recent climate events within the United States, climate impacts within Massachusetts, and climate projections and potential impacts on Boxford. For example, data for Massachusetts from *NOAA Technical Report NESDIS 149-MA* (2017) show average annual temperatures increased almost 3°F between 1900-2014 and the number of days when the maximum temperature was above 90°F has been consistently above average since the 1990s. The report also noted that all precipitation metrics (e.g., observed extreme precipitation events) have been highest during the most recent decade of data (2005–2014).

Data from the Massachusetts Executive Office of Energy and Environmental Affairs' clearinghouse of climate science maps, data, documents (resilientMA.org) was also presented during Workshop 1. ResilientMA provides climate projections from the Northeast Climate Adaptation Science Center. Downscaled to the level of major watershed basins, these projections provide a more focused look at what specific municipalities may experience in the future. The Ipswich Basin is composed of 20 municipalities, including the majority of Boxford. Some key projections for the Ipswich Basin include:

- Average, maximum, and minimum temperatures are expected to increase
- Seasonally, maximum summer and fall temperatures are expected to see the highest projected increase
- Days with daily maximum temperatures over 90°F are expected to increase
- Days with daily minimum temperatures below 32°F are expected to decrease
- Precipitation will be more variable
- "Extreme" precipitation events are likely to occur more frequently

Workshop 1 also reviewed the following previously identified hazards:

- Floods, winter storms, power loss from storms, major storms (hurricane), drought, dam failure (Boxford's high and moderate risk hazards as identified in the *Merrimack Valley Region Multi-Hazard Mitigation Plan Update*)
- Average and extreme temperatures (cold and/or heat), invasive species, landslide, wildfire, other severe weather (wind, thunderstorm) (Natural hazards related to climate change as identified in the *Massachusetts State Hazard Mitigation and Climate Adaptation Plan*)

TOP HAZARDS

Each small group identified their top four priority hazards in Boxford within the context provided by the information regarding climate change impacts and previously characterized hazards. Hazards identified during this exercise were:

- Flooding (3 groups)
- Drought (3 groups)
- Major storms/Winter storms (3 groups)
- Invasive species (1 group)
- Wind (1 group)
- Wildfire (1 group)

AREAS OF CONCERN

The impacts of hazards are anticipated to be experienced throughout Boxford. The following were identified by the workshop participants as specific areas and facilities of concern:

- **Vulnerable Populations** The elderly (both current and proposed care facilities and residents living at home), those with disabilities, people in isolated residences, and people living alone
- **Environmental** Silvermine Road (Natural Heritage area for endangered turtles), Fish Brook, Lockwood Dam, Bald Hill and Boxford State Forest (limited access for fire fighting)
- **Facilities** Schools (Masconomet Regional High and Middle schools, Spofford Pond Elementary School), Council on Aging (high water table)

- **Transportation** Glendale Road and Main Street (access), Main Street (flooding in heavy rains between Bennett Road and Mortimer Road), Wildmeadow Road (access and flooding issues)
- Infrastructure Culverts (Stiles Pond Dam, Baldpate ponds), natural gas lines along bridges (Towne Road, Middleton Road, Lockwood Lane), dams (Stiles Pond Dam, Lockwood Dam, Lowe Pond Dam, Four Mile Pond Dam), private wells

CURRENT CONCERNS AND CHALLENGES PRESENTED BY HAZARDS AND CLIMATE CHANGE

The Commonwealth experienced 22 coastal and inland flood-related disaster declaration events between 1954 and 2017; Essex County, which includes Boxford, had the most (18 flood-related disaster declarations).

Boxford has faced multiple challenges related to the impacts from natural hazards in recent years. For example, heavy snow and wind from several winter storms in March 2018 caused power outages lasting multiple days in many areas of Boxford and the region. Fallen trees from a windstorm in October 2017 downed power lines that provide 90% of the town's power and completely or partially blocked 23 roads to traffic. Boxford experienced a severe drought in 2016-2017 that hydrologically stressed the area's rivers, streams, and the water supply of many residents with private wells. A winter storm in 2010 resulted in a loss of power for over many of the town's homes for several days. A storm in March 2010 caused the closure of 10 roads and flooding of many homes. The flooding in May 2006, the "Mother's Day Flood," saw 12 to 17 inches of rain in the region over three days, causing significant flooding of homes and roadways.

The Massachusetts Department of Conservation and Recreation provided data from the Federal Emergency Management Agen-



DAMAGE FROM MARCH 2018 STORM. CREDIT: W. WATERS, WICKED LOCAL



DAMAGE FROM OCTOBER 2017 STORM. CREDIT: W. WATERS, WICKED LOCAL



DAMAGE FROM MOTHER'S DAY FLOOD, MAY 2006. CREDIT: TOWN OF BOXFORD

cy's (FEMA's) National Flood Insurance Program showing 19 policies for single-family homes valued at \$5,655,000 in Boxford. Many of the policies are for structures in B/C/X flood zones, rather than higher hazard A/AE zones. There is one policy with a repetitive loss claim located within the B/C/X flood zone.

Workshop participants generally agreed Boxford is experiencing more frequent and intense storms that occur throughout the year. The impacts from flooding and natural hazards that result in fallen trees were mentioned as a concern in all three small groups. The Town has worked to identify dams of concern and completed structural work on improperly sized road-stream crossings to reduce flood-prone areas. However, as discussed during the workshops, additional repairs or replacement are needed in vulnerable areas. Increasing the amount of open space that can act as stormwater/floodwater storage is another appropriate strategy.

Boxford Town staff have also worked with National Grid regarding the company's tree trimming program. Feedback from workshop discussions indicate improved communication and partnership between the Town and National Grid would help address service interruption resulting from storm damages.

SPECIFIC CATEGORIES OF CONCERNS AND CHALLENGES

The small groups discussed specific infrastructural, societal, and environmental concerns and challenges during the workshop. Some of the specific concerns were characterized as vulnerabilities, though some were considered both vulnerabilities and strengths depending on the hazard or impact. A full listing of vulnerabilities is found in the CRB risk matrices in *Appendix D*.

Infrastructural

Dams

Dams, both beaver dams and man-made dams, were generally characterized as vulnerabilities, with some specific dams noted by one small group. Beaver dams may cause unexpected flooding in unpredictable locations due the nature of their creation. Beavers are active throughout town, and many dams are only discovered after flooding or anecdotally. Many man-made dams need repair and capacity improvement to address the threat to nearby and downstream homes and structures. The Great Marsh Barriers Assessment also noted removal may address current obstacles for some aquatic species. Many dams within Boxford, however, are privately owned, requiring communication and cooperation between the Town, neighbors, and dam owners.

Private Wells, Septic Systems

Boxford does not have a municipal water system or centralized sewage treatment facility; private wells and septic systems are pervasive. Private wells as a home's water supply are vulnerable to power disruption and the potential for a dry well during drought conditions. Septic systems may potentially fail due to flooding or a potentially increased water table in the future. The private wells and septic systems were also viewed as a strength, as discussed in following section. Private wells do draw from the same watershed and episodic droughts may create problems for water supply by both reducing the amount of surface water storage and the recharge rate of the groundwater. The Ipswich watershed serves 350,000 homes and businesses with new growth putting additional stress on water supply. Strategies to conserve the use of water and to allow water to infiltrate back into the watershed, such as on-site stormwater management, low impact development, and other green infrastructure techniques, are important for the overall health of the water supply.

Transportation/Road Access

Participants expressed concern regarding the vulnerability of the road network. Many culverts are incorrectly sized or operate improperly, causing the roads to be prone to overtopping and possible washouts. One group noted that the *Great Marsh Barriers Assessment* (2018) determined that six out of the top 35 highest priority road-stream crossing structures were in Boxford. It was also noted that the ability to access many areas of town or roadways accessing nearby areas was highly affected by downed power lines or roadway flooding. Many roads become impassable following storms which limits the number of access points to homes and neighborhoods, further isolating areas from emergency services. Accessibility along fire pond roads was also noted as a public safety concern.

Electric Distribution System

Small groups noted that most electric utility infrastructure is on above ground transmission lines and poles. These lines are easily and frequently affected by falling trees during wind and winter storms. The majority of solar energy systems attached to the grid shut down during a power loss so as not to feed electricity back into the system in case of a downed wire. Participants in the workshops discussed equipping solar energy systems, both private and municipal, with batteries to allow those systems to continue producing electricity during an outrage. Batteries would allow the storage and use of power during an outage while preventing the backflow of electricity into the grid.

Societal

Isolated Population

Many homes within Boxford have limited access points, as noted in the concerns regarding road access, mentioned above. Participants mentioned the challenge of communicating

information with the secluded homes throughout town and noted that household income may influence the vulnerability to the impacts of various hazards. The isolated population was also viewed as a strength, as discussed in the following section.

Elderly Population

Workshop participants discussed that the ability to provide the special care and assistance requirements of elderly residents may be affected due to the impacts of extreme weather. Communication issues, lack of access to transportation, and a widely dispersed population (found throughout town in private homes and care facilities) were concerning to participants.

Environmental

Disease-bearing Insects

Small groups discussed concerns regarding increases in the population of mosquitos and ticks due to the warmer and wetter conditions and fewer periods of cold weather. The town has already experienced a significant increase in ticks and associated diseases. As the climate shifts, the same pests may carry new types of disease. For example, mosquitos may carry Zika or West Nile Virus. There is also concern regarding new pests and the diseases associated with them.

Trees

Each group noted that trees throughout Boxford can pose a hazard when the town experiences extreme weather. Fallen trees, especially pine trees, frequently make roads impassable, pose a danger to built structures like homes, and can bring down power lines. There was some concern expressed regarding a changing climate and the impact on the spe-

cies of trees within the town, die-off due to drought, and new pests and associated diseases. The presence of trees throughout Boxford, however, was also viewed as a strength, as discussed in the following section.



HIGHLAND ROAD DRAINAGE PIPE REPLACEMENT. CREDIT: TOWN OF BOXFORD

CURRENT STRENGTHS AND ASSETS

Workshop participants identified strengths and assets within Boxford that help the community mitigate or be more resilient to the impacts of hazards related to climate change and extreme weather events. Some of the strengths were also characterized as vulnerabilities, which were noted in the previous section, depending on the hazard or impact. A full listing of strengths and assets is found in the CRB risk matrices in *Appendix D*.

- **Municipal Infrastructure and Town Operations** The Town has reduced its vulnerability to flooding by updating its zoning bylaw to minimize development in high hazard areas. The Town has also implemented a capital investment program in infrastructure capacity, including culvert replacements and repairs and other ongoing maintenance and repair. Boxford's Emergency Operations Center is not located within a floodplain and the Emergency Operations Center and emergency shelters all have emergency generators available. Boxford's Director of Communication attends monthly regional communications meetings to garner up-to-date information from his peers and sits on a state level advisory board. Participants in the workshop, however, were concerned about best practices in terms of outreach to and education of residents and businesses, helping them to understand current and future risks and what they could do in an emergency.
- **Private Wells, Septic Systems** Private water supply wells are found throughout town and maintain safe drinking water for residents. The dispersed nature of the wells reduces broad vulnerability from contamination. Septic systems are a sustainable approach to the town's sewage and are easier to modify to increase sustainability than centralized

systems that may involve more widespread inconvenience from disruption of service or additional infrastructure needs (e.g., paving operations, system maintenance).

• Emergency Response Systems – Boxford has a robust emergency communication system, Reverse 911, providing timely warnings to the public about pending hazards. The Boxford Communications Department, in conjunction with the Council on Aging, elicits and maintains in the cell phone numbers of all residents who will provide one to be used with the communications department Reverse 911 dialing program. In



CREDIT: TOWN OF BOXFORD

addition, the Town's website provides hazard preparedness tips, techniques, and links to Massachusetts Emergency Management Agency (MEMA) and FEMA websites.

• **Isolated Population** – The community's isolated population, also identified as a concern, creates a small-town identity that facilitates communication and cooperation. Boxford has a history of active resident volunteerism on numerous local committees and addressing significant community needs. The engaged residents can convey information from the Town to the public and assist neighbors when needed.

• **Trees** – Boxford's extensive trees provide many benefits to the community, including cooling from its tree canopy, rainwater retention, air filtration, and wildlife habitat. The town's identity as a rural community is also reinforced by the presence of the many trees. The Town has worked with National Grid on tree clearing to remove vulnerable trees near electrical infrastructure.

TOP RECOMMENDATIONS TO IMPROVE RESILIENCE

Workshop 2 focused on developing and prioritizing actions to reduce vulnerabilities and enhance strengths for the infrastructural, societal, and environmental features identified in Workshop 1. The participants were instructed to consider the following when determining the priority of a given action:

- Funding availability and terms
- Agreement on outstanding impacts from recent hazard events
- Necessity for advancing longer-term outcomes
- Contribution towards meeting existing local/regional planning objectives

A full listing of actions, prioritization, and associated time frames is found in the CRB risk matrices in *Appendix D*. Each small group identified their top four priority actions, which were compiled for the large group to "vote" on their overall top priority action items. The top four actions receiving the most votes are listed as the highest priority, below.

HIGHEST PRIORITY

- Establish a tree/vegetation maintenance program (1/3/5 year cycle); increase coordination between the Town and National Grid; bury power lines, where feasible.
- Identify and fix roads/culverts/bridges that prevent access in emergencies.
- Support/create robust municipal infrastructure: power supply and people.
- Educate the community by identifying impacts to the environment, vulnerabilities, and volunteers.

HIGH PRIORITY

- Increase open space preservation for flood storage capacity.
- Create a tree/vegetation management program.
- Exempt pine trees from Scenic Road Act (from town land) to remove.
- Assess culverts, dams, aging infrastructure for repairs or replacement requirements.
- Evaluate culverts and create dam management plans to address transportation-related flooding issues.
- Replace and continue to replace culverts to increase water flow (e.g., Endicott Street/ Washington Street); prioritize by age and capacity.

- Rebuild and maintain fire pond access roads, trails; increase communication with adjacent properties regarding maintenance.
- Prioritize debris clearance and maintenance of access during and following hazardous situations along roads near shelters (e.g., south of Fish Brook).
- Re-establish the Streams Committee within Boxford.
- Continue to maintain the Reverse 911 program and conduct outreach to increase awareness of the program and participation by members of vulnerable populations and the greater community. Vulnerable populations include the elderly, those with disabilities, and/or people living alone.
- Conduct public outreach regarding awareness and communication of hazards through multiple methods (e.g., currently established mailings like census or tax rolls, Town website, social media).
- Identify volunteers, especially with specific expertise (e.g., medical training), that can provide assistance during emergency situations.
- Evaluate the capacity of existing emergency shelter volunteers.
- Identify and train additional volunteers for emergency shelters.
- Continue to support Town staff's participation in educational and regional/state coordination opportunities to discuss best practices from other communities in terms of outreach to the public about what to do in emergencies and the risks from the impacts of climate change and evaluate the applicability of those best practices for Boxford.
- Install batteries in solar municipal infrastructure to capture and store solar energy.
- Develop program where the Town can provide and distribute temporary generators to the vulnerable population.
- Create a "neighbor helping neighbor" program.
- Explore creation or participation in a battery rental program where small handheld batteries are available to those with limited resources for use during the loss of power to charge phones, computers, lanterns, or other chargeable devices. Such devices could be available at shelters.
- Conduct cell tower power outage mitigation (e.g., batteries, generator, solar, generator track).
- Develop and conduct education program for the community regarding the risks of hazards and the resources available to the community.
- Conduct education with regional partners regarding dams and their removal or maintenance, water conservation, and invasive species.
- Conduct education regarding the impacts of spraying for insects.
- Develop a system to opt-in for spraying for insects.
- Require potential development to provide information regarding hazard mitigation plans for water wells, generators, sewage handling, and water quality.

MODERATE PRIORITY

• Streamline the ability of residents to report debris in dams and culverts so that the DPW can continue to coordinate its clearing efforts throughout town.

- Replace the culvert at Endicott Street/Washington Street.
- Develop a field-deployed siphon to temporarily direct water flow over a blocked culvert. For example, an old fire hose with a mechanism to fill the hose and then release the water past a blocked culvert to prevent flooding from culvert blockage. It could be housed in the Department of Public Works building and loaded on a pickup truck for deployment by a single person.
- Conduct education regarding chemical composition for septic owners, especially for upstream and older systems.
- Develop a network of homes with generators and water supply to support clusters of private homes in emergencies.
- Explore the potential for small power systems (e.g., solar, wind) throughout town.
- Evaluate existing shelters for capacity as both warming and cooling centers, resources for distribution of food and supplies, and ability to provide power to recharge small devices during an emergency. Consider whether additional locations are necessary to supplement the existing shelters, including Masconomet Regional High School, which is in a flood plain.
- Hire an additional licensed driver for the Council on Aging.
- Identify bus drivers available during emergency events.
- Work with the State to minimize salt runoff from Interstate 95.
- Create cluster zoning and floodplain regulations to discourage development in hazard-prone areas.
- Explore communication of hazardous conditions (e.g., ice) through programmable speed signs.
- Continue beaver deceiver deployment to discourage damming of waterways.
- Investigate the effectiveness of tick tubes and their distribution.

LOWER PRIORITY

- Explore green and natural solutions to flooding on private properties.
- Encourage homeowners not to dam waterbodies.

- Explore MEMA/FEMA/EPA grants for infrastructure improvements related to limiting vulnerability to private homes (flooding, wildfire, power loss).
- Replace fire ponds with tanks.
- Investigate the need to update Boxford's bylaws to allow public water from outside of the town.
- Work with Boxford Trails Association/Boxford Open Land Trust (BTA/BOLT) to continue to encourage access and awareness of trails and protected habitats in Boxford.

ACKNOWLEDGMENTS

Thank you to the Core Group members for planning and facilitating the MVP process:

- Alan Benson, Town Administrator
- Pat Canonica, Planning Board
- John Dold, Superintendent/Town Engineer
- Bob Hazelwood, Emergency Management Director/Permanent Building Committee
- Ross Povenmire, Land Use Director
- Katie Moore, Facilitator MVP Provider, Harriman
- Emily Keys Innes, Facilitator MVP Provider, Harriman
- Will Gatchell, Facilitator, Harriman

Special thanks to the Boxford community members and organizations who contributed their time and expertise during the workshops to make this a comprehensive document:

NAME	ORGANIZATION
Alan Benson*	Town of Boxford
Zillie Bhuju	Masconomet School District
Pam Blaquiere*	Town of Boxford
Pat Canonica*	Boxford Planning Board
Kathryn Castonguay	Spofford Pond School
Steve Clifford*	Boxford School Department
Joseph Cosgrove*	Merrimack Valley Planning Commission
John Dold*	Boxford Department of Public Works
Ron Dole	Town of Boxford
Joy Duperault*	Massachusetts Department of Conservation and Recreation
Brian Geiger*	Boxford Fire Department
Jeanette Glesmann*	Boxford Library
Bob Gore*	Boxford Planning Board
Warren Gould*	Town of Boxford

NAME	ORGANIZATION
Jessica Grigg*	BTA/BOLT, Inc.
Natasha Grigg*	Boxford Conservation Commission
Kristen Grubbs*	Ipswich River Watershed Association
Faith Hassell*	National Grid
Robert Hazelwood*	Town of Boxford
Susan Inman*	Town of Boxford
Barbara Jessel*	Boxford Board of Selectmen
Vanessa Johnson	Essex County Greenbelt
Holly Langer*	Boxford Planning Board
Kendell Longo*	Town of Boxford
Gary Martin*	Boxford Sustainability Committee
Mark Mitsch*	Boxford Planning Board
Bridgette Ndikum-Nyada	Federal Emergency Management Agency
Ross Povenmire*	Town of Boxford
James Riter*	Boxford Police Department
Richard Shaw*	Town of Boxford
Melissa Surrette*	Federal Emergency Management Agency
Brad Sweet*	Boxford Cable TV
Jeff Zukowski*	Massachusetts Emergency Management Agency
Katie Moore*	Harriman – MVP Provider
Emily Keys Innes*	Harriman – MVP Provider
Will Gatchell*	Harriman

Note: An asterisk (*) indicates the individual attended one or both CRB workshops.

RECOMMENDED CITATION

Town of Boxford. (2019). Community Resilience Building Workshop Summary of Findings. Harriman. Boxford, Massachusetts. APPENDIX A: PREPARATORY INFORMATION

What is the Municipal Vulnerability Preparedness (MVP) Program

Governor Charlie Baker signed Executive Order 569 in 20016, instructing the Secretary of Energy and Environmental Affairs and the Secretary of Public Safety to "coordinate efforts across the Commonwealth to strengthen the resilience of our communities, prepare for the impacts of climate change, and to prepare for and mitigate damage from extreme weather events," including establishing a framework for municipalities to complete climate change vulnerability assessments and resiliency action plans.

The Commonwealth's Municipal Vulnerability Preparedness (MVP) grant program provides funding to municipalities to conduct vulnerability assessments and develop action-oriented resiliency plans.

Why the Town is Participating

Increasingly more unpredictable and severe weather is occurring that can potentially cause more damage to the Boxford community.

Upon completion of the MVP grant program, Boxford can achieve "MVP" designation from the Commonwealth – a designation that gives the Town access to further funding to implement resilient actions.

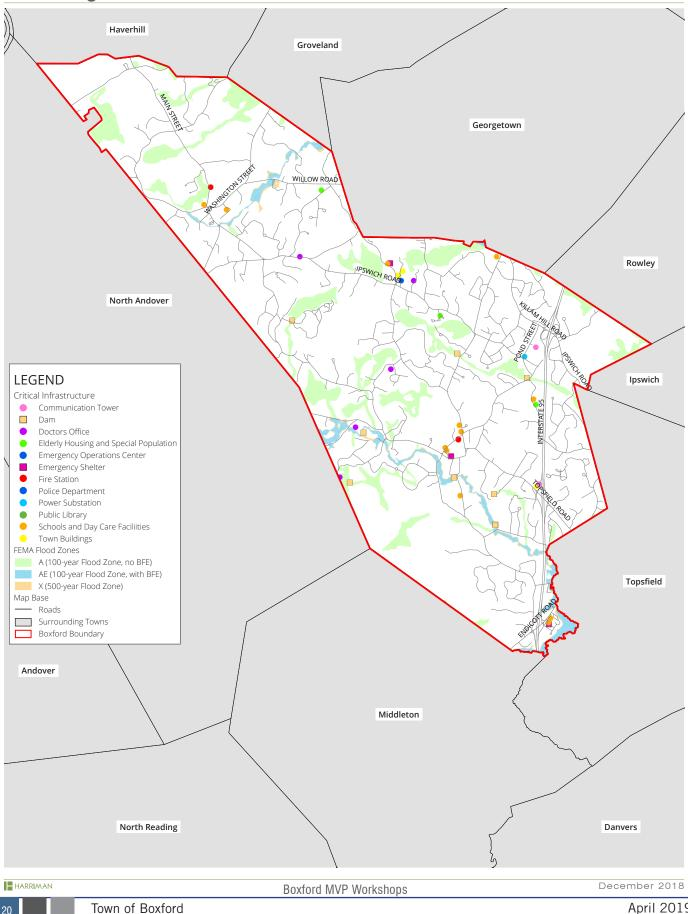
Process

The Town of Boxford is assembling a committee of stakeholders to attend two half-day workshops to collectively identify hazards and plan mitigation strategies.

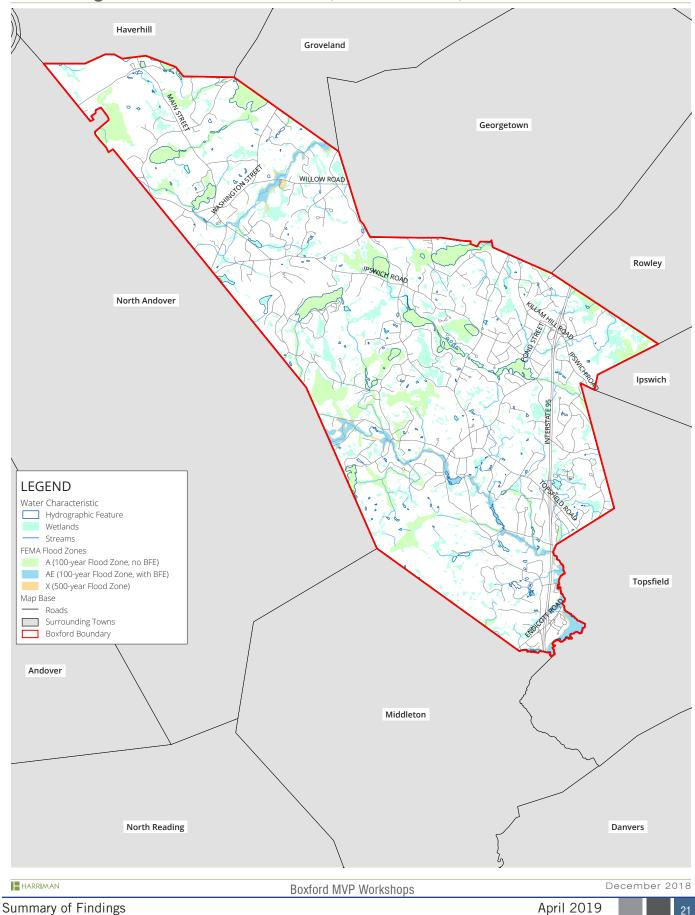
Following the two workshops, the consultant (Harriman) will develop a summary of findings report for submission to the State.

A public meeting will be held (anticipated for February 2019) to discuss the hazards and plan mitigation strategies identified through the workshops.

Existing Conditions: Critical Facilities and FEMA Zones



Existing Conditions: Water, Wetlands, and FEMA Zones



APPENDIX B: WORKSHOP AGENDAS AND PRESENTATIONS

22



Municipal Vulnerability Preparedness (MVP) Workshop #1 Agenda December 4, 2018 8:30 Registration 9:00 Welcome and Introductions 9:10 MVP Overview, Workshop Process, Overview of Climate Change 9:45 Small Team Exercise Introduction Small Team Discussion 9:50 Introductions, identify person for report out • Characterize the hazards ٠ Identify Boxford's vulnerabilities and strengths for Infrastructure, Societal, and • **Environmental Profiles** 10:30 Break 10:45 Continue Small Team Discussion 11:15 Small Team: Report Outs 11:30 Wrap up and Introduce Workshop #2 33 JEWELL COURT, SUITE 101 PORTSMOUTH, NH 03801

170 MILK STREET, SUITE 5 BOSTON, MA 02109-3438

603.626.1242

617.426.5050


46 HARRIMAN DRIVE

AUBURN, ME 04210 207.784.5100

123 MIDDLE STREET PORTLAND, ME 04101 207.775.0053

www.harriman.com

Summary of Findings



Boxford Municipal Vulnerability Preparedness (MVP) Workshop

H

December 4, 2018

2

Introductions

- MVP Core Group
 Alan Benson, Town Administrator
 - Pat Canonica, Planning Board
- John Dold, Superintendent/Town Engineer
- Bob Hazelwood, Emergency Management Director/Permanent Building Committee
 - Ross Povenmire, Land Use Director
- Harriman MVP Facilitators
 - Katie Moore, Urban Planner
- Emily Keys Innes, Associate and Senior Urban Planner
 - Will Gatchell, Associate and Senior Architect

December 4, 2018

Municipal Vulnerability Preparedness (MVP) Program Overview

What is the MVP Program?

- A component of MA Executive Order 569 (2016)
- Grant funding for technical support to
 - Complete vulnerability assessments
- Develop action-oriented resiliency plans

Why is the Town Participating?

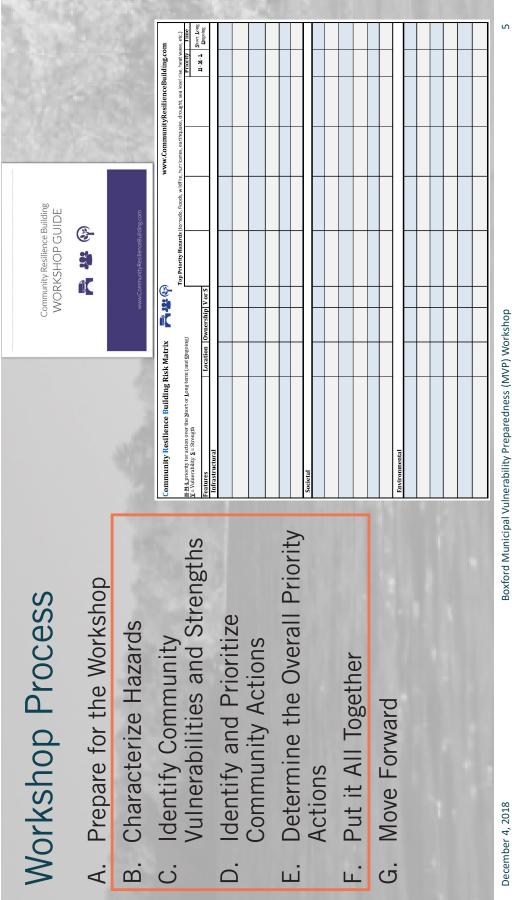
- Increasingly more unpredictable and severe weather is occurring
 - Completion qualifies Boxford for access to further grant funding

December 4, 2018

April 2019

Boxford Municipal Vulnerability Preparedness (MVP) Workshop

4



	Top 4 Hazards (tormado, flodds wildlite, huricanes, snow/tee, dought, sea level rise, hear wave, etc.) Principy Trans Coastal Flooding Inland Flooding and Rain Events Ice and Show Wind Li-3k-1 givent Joing 0.028040		lorkshop 6
azards	Community Resilience Building Workshop Risk Matrix <u>H M L</u> priority for action over the Short or <u>Lore</u> term (and <u>Orgonics</u>) <u>Y</u> - followedding <u>Y</u> - Strength Features <u>Location</u> <u>Ownership V or</u> -		Boxford Municipal Vulnerability Preparedness (MVP) Workshop
B. Characterize H	 Identify past, current, and future hazards (large team) Determine top- priority hazards (small teams) 	(Workshop 1)	December 4, 2018

C. Identify Community Vulnerability and Strengths

Image: marked black Image: marked black Imag	OM Ownership VorS ic Town V ide Town/State V ide Private V ide State/Town V ide State/Town V ide Town/State V ide State/Town V ide Town S ide Town S ic Town S	 Infrastructural 	Community Resilience Building Workshop Risk Matrix	shop Risk M	latrix						
		-+	$\underline{H} \cdot \underline{M} \cdot \underline{L}$ priority for action over the Short or Long term (and $\underline{Y} = V$ ulmerability $S = S$ trength	d Ongoing)		Top 4	Hazards (tornado, floods, v astal Flooding Inla	midfire, hurricanes, snov nd Flooding and	v/ice, drought, sea level	ise, heat wave, etc.) Wind	Time
Total Total Total </th <th>Total Total Total <t< th=""><th>cial</th><th>Features Infrastructural</th><th>Location</th><th>0wnership</th><th></th><th>R/Storm Surge</th><th>Rain Events</th><th></th><th></th><th>Ingoing</th></t<></th>	Total Total <t< th=""><th>cial</th><th>Features Infrastructural</th><th>Location</th><th>0wnership</th><th></th><th>R/Storm Surge</th><th>Rain Events</th><th></th><th></th><th>Ingoing</th></t<>	cial	Features Infrastructural	Location	0wnership		R/Storm Surge	Rain Events			Ingoing
Contrain Rates. Rats Tom value Tom value Tom value Tom value Musing Homes/Ratery Care Facilities Multiple Private Preventers Associations/Neighberhoods Tom value Private Preventers Associations/Neighberhoods Tom value Private Pattery and State Pridges Multiple CuAr/Tom Pattery and State Pridges Multiple Private Pattery and State Pridges Multiple Private Pattery and State Pridges Tom value Private Pattery and State Pridges Multiple Private Pattery and State Pridges Multiple Private Pattery and State Pridges Tom value Private Pattery and State Pridges Tom value Private Pattery and State Pridges Tom value Private Pattery and State Pringes State Private Pattery Rater State Private Private Patter State State Private Patter Private State Private Patter Private State Private Patter Private State Private Patter Private State Private Patter </th <th>Control Rottes : Rad\$ Tom vide Tom vide Tom vide Natiging Homes/Elderby Care Facilities Mithip Private Percical Distribution System Tom vide Private Percical Distribution System Mithip Cu8/Trom Date (inland and coastil) Mithip Cu8/Trom Percical Distribution System Mithip Private Partery and State Pridges Mithip Private Partery and State Pridges Mithip Private Partery and State Pridges Nonvide Private Partery and State Pringes State Private Private Partery and State Private State Private Private Partery Attact State Private State Private Private State Private State Private Private State Private State Private Private State Private Private</th> <th>letuanov</th> <th>Town Campus</th> <th>Specific</th> <th>Town</th> <th>Λ</th> <th></th> <th></th> <th></th> <th></th> <th></th>	Control Rottes : Rad\$ Tom vide Tom vide Tom vide Natiging Homes/Elderby Care Facilities Mithip Private Percical Distribution System Tom vide Private Percical Distribution System Mithip Cu8/Trom Date (inland and coastil) Mithip Cu8/Trom Percical Distribution System Mithip Private Partery and State Pridges Mithip Private Partery and State Pridges Mithip Private Partery and State Pridges Nonvide Private Partery and State Pringes State Private Private Partery and State Private State Private Private Partery Attact State Private State Private Private State Private State Private Private State Private State Private Private State Private Private	letuanov	Town Campus	Specific	Town	Λ					
Musing Homes/Holey Care FacilitieMultiplePrivateHomeorners Associations/NeighborhoodsTown-widePrivateHomeorners Associations/NeighborhoodsTown-widePrivateHomeorners Associations/NeighborhoodsMultiplePrivateHomeorners Associations/NeighborhoodsMultiplePrivateHomeorners Associations/NeighborhoodsMultiplePrivateHomeorners Associations/NeighborhoodsMultiplePrivateHomeorners Associations/NeighborhoodsTown-widePrivateHomeorners AssociationsTown-widePrivateSeptic SystemsTown-wideStar/TownMultipleNutersectionsTown-widePrivateMater Varer Teraunut FacilitySpecificTownMultipleSpecificTownPrivateMultipleSpecificTownTownMultipleSpecificTownPrivateMater Nater Teraunut FacilitySpecificTownMultipleSpecificTownTownMultipleSpecificTownTownMultipleSpecificTownTownMultipleSpecificTownTownMultipleSpecificTownTownMultipleSpecificTownTownMultipleSpecificTownTownMultipleSpecificTownTownMultipleSpecificTownTownMultipleSpecificTownTownMultipleSpecificTown <t< td=""><td>Musing Homes/Elderby Care FacilitiesMultiplePrivateHomeorners Associations/NeighborhoodsTown-voideProvi/PrivateElectrical Distribution SystemMultipleCuR/TromDans (faland and coastal)MultiplePrivateDans (faland and coastal)Town-voidePrivateDans (faland and coastal)SpecificTownDans (faland and coastal)SpecificTownDans (faland and and coastal)SpecificTownDans (faland and co</td><th>I UIII II EI I LAI</th><td>Evacuation Routes - Roads</td><td>Town-wide</td><td>Town/State</td><td>v</td><td></td><td></td><td></td><td></td><td></td></t<>	Musing Homes/Elderby Care FacilitiesMultiplePrivateHomeorners Associations/NeighborhoodsTown-voideProvi/PrivateElectrical Distribution SystemMultipleCuR/TromDans (faland and coastal)MultiplePrivateDans (faland and coastal)Town-voidePrivateDans (faland and coastal)SpecificTownDans (faland and coastal)SpecificTownDans (faland and and coastal)SpecificTownDans (faland and co	I UIII II EI I LAI	Evacuation Routes - Roads	Town-wide	Town/State	v					
Concorrents Associations; NeighborthoodsToro voideToro voideTowy VertionalElectrical Distribution \$\$ \$\$ \$\$ \$\$ \$\$ \$\$ \$\$ \$\$ \$\$ \$\$ \$\$ \$\$ \$\$	Ioneoverses Associations, NeighborhoodsToro voideTownvide		Nursing Homes/Elderly Care Facilities	Multiple	Private	v					
Identical Discritation SystemMultipleCuRV/TormDans (inland and coasta))MultiplePrivateDans (inland and coasta))MultiplePrivateLalway and State BridgesMultiplePrivateSeptic SystemsTorm-videPrivateSeptic SystemsTorm-videPrivateState Nater IntrastructureSpecificPrivateWarves and Shore InfrastructureSpecificTorm-videMultipleSpecificSpecificTormMathewes Unitaria Lurge District (power generations)SpecificTormUnitaries District (power generations)SpecificTormUnitaries District (power generations)SpecificTormUnitaries District (power generations)SpecificTormUnitaries District (power generations)SpecificTormDistrict (power generations)SpecificTormDistrict (power generations)SpecificTormDistrict (power generations)SpecificTorm	Identical Discritation SystemMultipleCultivitationDans (inland and coasta))MultiplePrivateDans (inland and coasta))MultiplePrivateRaltway and State BridgesMultiplePrivateSeptic SystemsToom-videPrivateSeptic SystemsToom-videPrivateState Nateer IntrastructureSpecificPrivateWarree and Shore InfrastructureSpecificToom-videMultipleSpecificSpecificToomMathewe ConterSpecificToomDaine Substrict (power generations)SpecificToomBrianes District (power gene		Homeowners Associations/Neighborhoods	Town-wide	Town/Private	V					
Danse (inland and coasta)MultiplePrivateRahway and State BräggesMultipleAntrak/StateRepriseSeptice SystemsToom videPrivateSeptice SystemsToom videPrivatePrivateState Roadst/utersectionsToom videState/ToomPrivateWarter Treument FacilitySpecificToomPrivateWarter Treument FacilitySpecificToomPrivateKow Ambulance CenterSpecificToomPrivateDationes District (power generators)SpecificToomPrivateBraines District (power generators)SpecificToomPrivate	Danse (inland and coastal)MultiplePrivateRahway and State BräggesMultipleAntrak/StateRepresentationTorm.vidleAntrak/StateSeptice SystemsTorm.vidlePrivateState Roadst/intersectionsTorm.vidlePrivateWater Vauerer Treument FacilitySporieTorm.vidleWater Vauerer Treument FacilitySporieTorm.vidleMultipleSporieSporieTorm.vidleMathu Hance CenterSporieTorm.vidleDraing Regulations (trantaria large to steel)SporieTormBraines District (power generators)SpecificTormBraines District (power generators)SpecificTorm	chon 1)	Electrical Distribution System	Multiple	CL&P/Town	v					
Mutuble Amtrak/State Town-wide Private Town-wide State/Town Town-wide State/Town Shore Town-State Shore Town Shore Town	Mutable Amtrak/State Town-wide Private Town-wide Private Town-wide State/Town Town-wide Town-State Shore Town Shore Town		Dams (inland and coastal)	Multiple	Private	v					
Iownwide Private Townwide State/Town Townwide State/Town Shore TownState Shore TownState Shorefic Town Shorefic Town Shorefic Town Shorefic Town Shorefic Town Shorefic Town	Townwide Private Townwide State/Town Townwide State/Town Sherific Town		Railway and State Bridges	Multiple	Amtrak/State	v					
Townwide State/Town Shore TownSate Shore TownSate Shorfic Town Specific Town Specific Town Specific Town Specific Town	Townwide State/Town Shore TownSate Shore TownSate Shorfic Town Specific Town Specific Town Specific Town		Septic Systems	Town-wide	Private	V					
Shore Towr.Shre Specific Town Specific Town Specific Town Specific Town	Shore Towr.Shre Specific Town Specific Town Specific Town Specific Town		State Roads/Intersections	Town-wide	State/Town	v					
Specific Town Specific Town Specific Town Specific Town/Private	Specific Town Specific Town Specific Town Specific Town/Private		Wharves and Shore infrastructure	Shore	Town-State- Private	v					
tsire) Specific Town tsire) Multiple Town Specific Town Specific Town	tsire) Specific Town tsire) Multiple Town Specific Town		Waste Water Treatment Facility	Specific	Тоwп	v					
tsire) Multiple Town Specific Town/Private	tsire) Multiple Town Specific Town/Private		New Amb ulance Center	Specific	Town	s					
Specific Tewn/Private	Specific Tewn/Private		Zouing Regulations (maintain large lot size)	Multiple	Тоwп	s					
			Business District (power generators)	Specific	Town/Private	s					

Boxford Municipal Vulnerability Preparedness (MVP) Workshop

Summary of Findings

D. Identify and Prioritize Community Actions

- Actions and Next Steps CommityRe
- Prioritization

ine Joing

• Timeframe for Action

(Workshop 2)

Community Resilience Building Workshop Risk Matrix	op Risk M	atrix							
				Top 4 Hazards (tornado, floods, wildfire, hurricanes, snow/ice, drought, sea level rise, heat wave, etc.)	hurricanes, snow/ice, drough	t, sea level rise	e, heat wave, etc.)		
$\underline{H}-\underline{M}-\underline{L}$ priority for action over the Short or Long term (and $\underline{0}$ ngoing) \underline{V} = Vulnerability \underline{S} = Strength	Ongoing)				Inland Flooding and Ice and Snow	wou	Wind		Tim Short L
Features	Location	Ownership V or S	V or S	PLK/Storm Surge	kain Events	_		1-12-11	Qugoi
Infrastructural			1						
Town Campus	Specific	Town	v	Verify risk from flooding events, identify alternative locations during peak flooding. Verify maintenance plan annually	ative locations annually			Н	s
Evacuation Routes - Roads	Town-wide	Town/State	v	Install highly visible signage for evacuation routes. Develop and implement communication program	tes; Develop and implement com	munication prog	meri	н	s
Nursing Homes/Elderly Care Facilities	Multiple	Private	v	Improve power generation, Review building codes and soning for existing and future facilities	des and zoning for existing and f	ture facilities		Н	s
Homeowners Associations/Neighborhoods	Town-wide	Town/Private	v	Engege Neighborhood Associations and develop cooperative response plan with Town. Advance "Neighbor helping Neighbor" Program: Develop com preheaste seeighborhood based emergency plans	o cooperative response plan with sighborhood-based emergency p	Town: Advance ans	"Neighbor helping	Н	s
Electrical Distribution System	Multiple	CL&P/Town	v	Within floodplain area, establish plan to address protection and long-term relocation of equipment		mers; Maintain ing)	Upgrade transformers, Maintain power line protection zone (tree trimming)	н	1-0
Dams (inland and coastal)	Multiple	Private	v	Prevent possibility of catastrophic dam failure, i dentify and remove dams to minimize downstream flooding due to failure	identify and remove dam≋to mi	aimize		Н	-
Railway and State Bridges	Multiple	Amtrak/State	v	Improve communications between parties, Expand green/gray infrastructure and improve bridge structures, Assess vulserability and priorities infrastructure improvement list	and green/gray infrastructure at ovement list	id improve bridg	ge structures; Assess	W	s
Septic Systems	Town-wide	Private	v	Assess opportunities for community systems or alternative treatment technology. Upgrade regulations to reduce contamination in water ways	alternative educe			W	Т
State Roads/Intersections	Town-wide	State/Town	v	Coordinate with DOT, volunteers, public works to improve response, Need signage to warm of flooding risk in critical intersections	to improve response, Need sign:	ge to		W	-
Wharves and Shore Infrastructure	Shore	Town-State- Private	v	Establish community dialogue regarding refatining/relocating infrastructure, Advance comprehensive shoreline management plan	ing/relocating ne			ц	s
Waste Water Treatment Facility	Specific	Town	v	Conduct alternative siting feasibility study; Relocate to low Tisk area within next 25 years.	scate to low			ŋ	1
New Ambulance Center	Specific	Town	s	Continue to support services in budges, Add additional staff and vehicle in next annual cycle	ditional staff and vehicle in next :	unual cycle			Ongoli
Zouing Regulations (maintain large lot size)	Multiple	Town	s	Oursent building codes control development in risky areas, Consider additional zoning incentives (TDRs) to reduce	risky areas; Consider additional	coning in centive:	s (TDRs) to reduce		Ongoi

- -

December 4, 2018

April 2019

Boxford Municipal Vulnerability Preparedness (MVP) Workshop

Town/Private

Specific

ess District (power generators)

∞

oing

Overview of Climate Change

- Climate change: A change in the state of the climate that can be identified by statistical changes of its properties that persist for an extended period, whether due to natural variability or as a result of human activity.
- Natural hazard: Natural events that threaten lives, property, and other assets. Often, natural hazards can be predicted. They tend to occur repeatedly in the same geographical locations because they are related to weather patterns or physical characteristics of an area. •
- Risk: The potential for an unwanted outcome resulting from a hazard event, as determined by its likelihood and associated consequences. •
- Vulnerability: The propensity or predisposition to be adversely affected

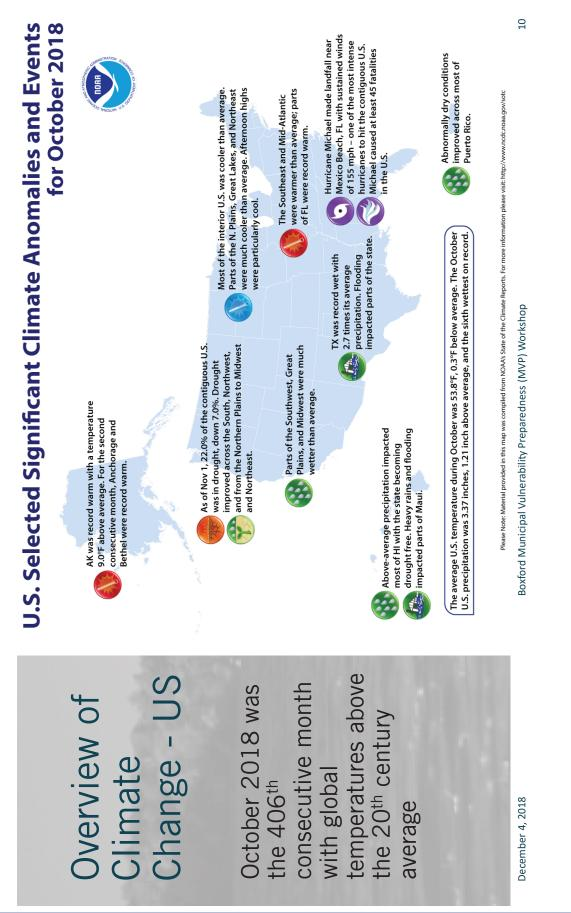
Definitions from the Massachusetts State Hazard Mitigation and Climate Adaptation Plan, 2018

December 4, 2018


ი

A <u>hazard</u> is the sun. The <u>risk</u> is sunburn.

The <u>vulnerability</u> includes the length of <u>exposure</u> to the sun, how <u>sensitive</u> the skin is to it.



Overview of Clima	1ate Change - MA
MA Executive Office of clearinghouse of climat	 MA Executive Office of Energy and Environmental Affairs created a clearinghouse of climate science maps, data, documents (resilientMA.org)
 Projections from Northeast Clima (e.g., temperature, precipitation) 	Projections from Northeast Climate Adaptation Science Center (e.g., temperature, precipitation)
 Based on the latest climat Project Phase 5 (CMIP5) – Assessment Report (2013) 	Based on the latest climate models included in the Coupled Model Intercomparison Project Phase 5 (CMIP5) – whose projections were summarized in the IPCC Fifth Assessment Report (2013)
 "Downscaled" to majo 	"Downscaled" to major watershed basin (Boxford is in the Ipswich Basin)
Temperature projection	 Temperature projections are more certain than precipitation
December 4, 2018	Boxford Municipal Vulnerability Preparedness (MVP) Workshop





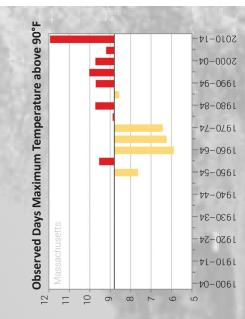
- Average annual temperatures increased almost 3°F between 1900-2014
- Number of days maximum temperature was above 90°F has been consistently above average since the 1990s
- All precipitation metrics have been highest during the most recent decade of data (2005–2014)

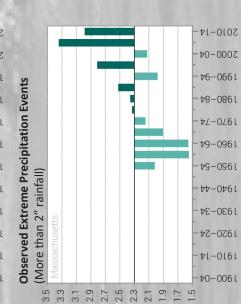
Source: NOAA Technical Report NESDIS 149-MA, 2017

December 4, 2018

Boxford Municipal Vulnerability Preparedness (MVP) Workshop


12








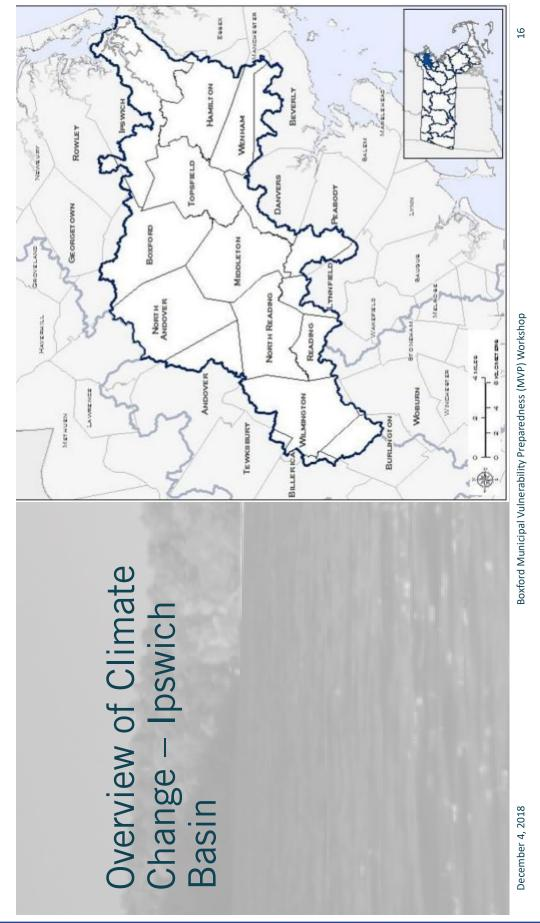
Boxford Municipal Vulnerability Preparedness (MVP) Workshop



April 2019



April 2019



	e ighest	se	ease						17
h Basin	Average, maximum, and minimum temperatures are expected to increaseSeasonally, maximum summer and fall temperatures are expected to see the highest projected increase	temperatures over 90°F are expected to increase	temperatures below 32°F are expected to decrease	Baseline (1971-2000) Mid-century (2050s) End of Century (2090s)	+ 3.6 to 10.8°F	12 to 69 more days	23 to 65 fewer days		
te Change – Ipswich Basin	eratures are exp mperatures are ex	over 90°F are e	below 32°F are	Mid-century (2050s)	+ 2.7 to 6.2°F	8 to 31 more days	18 to 42 fewer days		reparedness (MVP) Workshop
ate Chang	minimum temp immer and fall ter			Baseline (1971-2000)	49.5°F	7 days	130 days		Boxford Municipal Vulnerability Preparedness (MVP) Workshop
Overview of Clima	rage, maximum, and Seasonally, maximum su projected increase	Days with daily maximum	Days with daily minimum		Average annual temperature (°F)	Annual days max temperature >90°F	Annual days min temperature <32°F	Source: resilient MA, 2018	
Overvie	 Average, Seasor project 	Days with	Days with				1.		December 4, 2018

Overview of Climate Change – Ipswich Basin

- Number of days receiving precipitation over 1" are variable, fluctuating between loss and gain of days
- Annual and seasonal projections for total precipitation are also variable
- Annual and seasonal projections for consecutive dry days, or for a given period, are variable throughout the 21st century.

April 2019

Boxford Municipal Vulnerability Preparedness (MVP) Workshop

Hazard Characterization

- Merrimack Valley Region Multi-Hazard Mitigation Plan Update (November 2015)
- High and moderate risk: floods, winter storms, power loss from storms, major storms (hurricane), drought, dam failure
- Other hazards of concern?
- Average and extreme temperatures (cold and/or heat)
- Invasive species
 Landslide

Wildfire
 From Massachusetts State Hazard Mitigation and
Climate Adaptation Plan)

Other severe weather (wind,

thunderstorm)

December 4, 2018

Small Teams – 3 Groups

- Team introductions: Name, organization/department
- 2. Identify a spokesperson and a scribe (not the facilitator)
- Characterize the top 4 priority hazards in Boxford ന ന
- 4. Identify community vulnerabilities and strengths
- "Features" in each category of infrastructure, society, and environment.
 - List of key assets and infrastructure applicable to each category
- Describe location for each asset and infrastructure
- Identify ownership
- Identify each "Feature" as a vulnerability or strength.

December 4, 2018

Boxford Municipal Vulnerability Preparedness (MVP) Workshop

20



Next Steps

Workshop #2 December 13, 8:30-noon Meeting Room #1, Town Hall

- Develop and prioritize actions and clearly delineated next steps
- Identify opportunities to advance actions that further reduce the impact of hazards and increase resilience across and within Boxford

April 2019



Municipal Vulnerability Preparedness (MVP) Workshop #2 Agenda

December 13, 2018

- 8:30 Registration
- 9:00 Welcome, Introductions, Workshop #1 Findings, and Workshop #2 Overview
- 9:20 Small Team Exercise Introduction
- 9:25 Small Team Discussion
 - Introductions, identify person for report out
 - Review hazards, vulnerabilities, and strengths identified in Workshop #1
 - Identify actions to address Boxford's vulnerabilities and reinforce strengths for Infrastructure, Societal, and Environmental Profiles
 - Prioritize actions
- 10:30 Break
- 10:45 Continue Small Team Discussion
 - 11:00 Small Team: Report Outs
 - 11:20 Determine Overall Priorities

11:45 Wrap up and Next Steps

33 JEWELL COURT, SUITE 101 PORTSMOUTH, NH 03801 603.626.1242

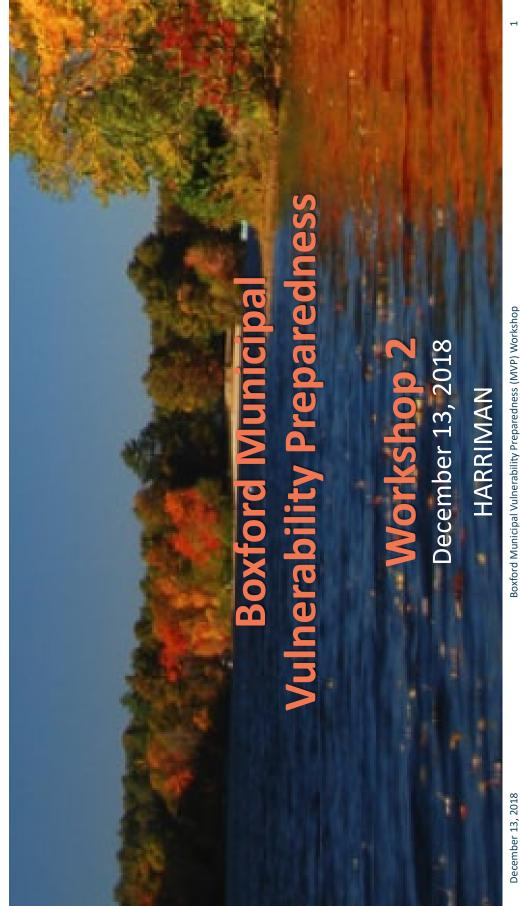
46 HARRIMAN DRIVE AUBURN, ME 04210 207.784.5100

123 MIDDLE STREET PORTLAND, ME 04101

207.775.0053

170 MILK STREET, SUITE 5 BOSTON, MA 02109-3438 617.426.5050

www.harriman.com



April 2019

-

		and its Findings, Overview of Workshop 2			tify people for scribe and report out	l strengths identified in Workshop 1	to address Boxford's vulnerabilities and reinforce strengths e, Societal, and Environmental Profiles							
Workshop Agenda	Welcome and Introductions	Review Workshop 1 and its Findings,	Small Team Exercise Introduction	Small Team Discussion	Introductions within the team, identify people for scribe and report out	Review hazards, vulnerabilities, and strengths identified in Workshop 1	Identify actions to address Boxford's vulnerabilities and for Infrastructure, Societal, and Environmental Profiles	Prioritize actions	Break	10:45 Continue Small Team Discussion	11:00 Small Team: Report Outs	Determine Overall Priorities	11:45 Wrap up and Next Steps	
Worl	9:00	9:10	9:20	9:25					10:30	10:45	11:00	11:20	11:45	

Review Workshop 1

What is the MVP Program?

- A component of MA Executive Order 569 (2016)
- Grant funding for technical support to
 - Complete vulnerability assessments
- Develop action-oriented resiliency plans

Why is the Town Participating?

- Increasingly more unpredictable and severe weather is occurring
 - Completion qualifies Boxford for access to further grant funding

December 13, 2018

Boxford Municipal Vulnerability Preparedness (MVP) Workshop

m

>	Workshop Process	Community Resilience Building WORKSHOP GUIDE	
Ą.	Prepare for the Workshop	÷	
В	Characterize Hazards	www.CommunityResilienceBuilding.com	
с ^і	Identify Community Vulnerabilities and Strengths	testilience Building Risk Matrix 👼 😃 🖗 Top Priority Hazards (tornado, foods, widfre, Strength Location Domership V or 5	www.CommunityResillenceBuilding.com huricanes.enthquake.dought.sea level vace.etc.] <u>H-14-1</u> <u>Sort.forg</u>
Ū.	Identify and Prioritize Community Actions		
ய்	Determine the Overall Priority Actions	Societal	
ц.	Put it All Together		
G.	Move Forward	Environmental	
Decem	December 13, 2018 Boxford Municipal Vu	Boxford Municipal Vulnerability Preparedness (MVP) Workshop	4

Summary of Findings

D. Identify and Prioritize Community Actions

- Actions and Next Steps Community Resilience Building Workshop Risk Matrix
- Prioritization
- Timeframe for Action

$\underline{H} - \underline{M} - \underline{L}$ priority for action over the Short or Long term (and Orgoing)	(Ongoing)				0	Trans for some former	Priority	Time
$\underline{\mathbf{V}} = \mathbf{V}$ ulnerability $\underline{\mathbf{S}} = \mathbf{S}$ trength				Coastal Flooding Inland Flooding and SLR /Storm Surge Rain Events	Ice and Snow	Wind	H - M - L	Short Long
Features	Location	Ownership V or S	V or S	-0				0 ngoing
Infrastructural			1					
Town Campus	Specific	Town	v	Verify risk from flooding events, identify alternative locations during peak flooding. Verify maintenance plan annually			Н	s
Evacuation Routes - Roads	Town-wide	Town/State	Λ	Install highly visible signage for evacuation routes. Develop and implement communication program	implement communication	. program	Н	s
Nursing Homes/Elderly Care Facilities	Multiple	Private	Λ	Improve power generation, Review building codes and koning for existing and future facilities	r existing and future facilit	les	H	s
Homeowners Associations/Neighborhoods	Town-wide	Town/Private	v	Барде Neightorhood Associations and develop cooperative response plan with Towm. Advance "Neightor helping Neightor" Program: Develop com prefersive selghtorthood/based emergency plans	oonse plan with Town: Adv d emergency plans	ance "Neighbor helping	н	s
Electrical Distribution System	Multiple	CL&P/Town	>	Within floodplain area, establish plan to address protection U	Upgrade transformers; Mair zone (tree trimming)	Upgrade transformers; Maintain power line protection zone (tree trimming)	H	1-0
Dams (inland and coastal)	Multiple	Private	v	Prevent possibility of catastrophic dam failure; identify and remove dam s to minimise downstream flooding due to failure	≫e damsto minimize		H	-
Railway and State Bridges	Multiple	Amtrak/State	v	Improve communications between parties, Expand green/gray infrastructure and improve bridge structures, Assess vulnerability and priorities infrastructure improvement list	ifrastructure and improve	bridge structures; Assess	W	s
Septic Systems	Town-wide	Private	v	Assess opportunities for community systems or ahernative treatment technology. Upgrade regulations to reduce contamination in water ways			W	-
State Roads/Intersections	Town-wide	State/Town	v	Coordinate with DOT, volunteers, public works to improve response, Need signage to warm of flooding risk in critical intersections	nse, Need signage to		W	1
Wharves and Shore Infrastructure	Shore	Town-State- Private	v	Establish community dialogue regarding retaining/relocating infrastructure, Advance comprehensive shoreline management plan			r	s
Waste Water Treatment Facility	Specific	Томп	v	Conduct alternative sitting feasibility study: Relocate to low risk area within next 25 years.			Т	ŗ
New Ambulance Center	Specific	Town	s	Continue to support services in budges, Add additional staff and vehicle in next annual cycle	rehicle in next annual cycle			Ongoing
Zoning Regulations (maintain large lot size)	Multiple	Тоwп	s	Current building codes control development in risky areas, Consider additional a coing incentives (TDR4) to reduce risk to reademust units	ider additional zoning ince	ntives (TDRs) to reduce		Ongoing
Business District (power generators)	Specific	Town/Private	s	Downtown business district with power generators in place, Prioritize pharmacy and gas stations	oritize pharmacy and gas st	ations		Ongoing

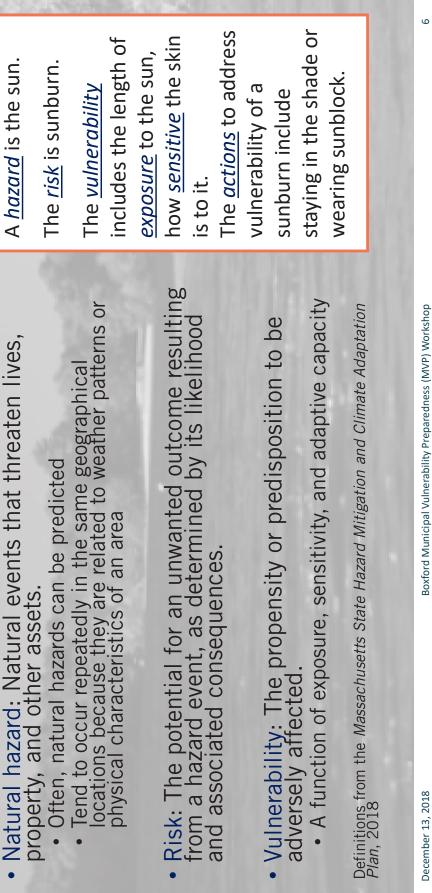
Boxford Municipal Vulnerability Preparedness (MVP) Workshop

December 13, 2018

April 2019

ഹ

	24				
1				1	




Review of Terminology

Overview of Climate Data - MA

- Summarized by the MA Executive Office of Energy and Environmental Affairs
 - resilientMA.org clearinghouse of climate science maps, data, documents
 - "Downscaled" to major watershed basin (Boxford is in the Ipswich Basin)
- Temperature projections
- Average, maximum, and minimum temperatures are expected to increase
- Days with daily maximum temperatures over 90°F are expected to increase
- Precipitation projections
- · Precipitation will be more variable
- "Extreme" precipitation events are likely to occur more often

April 2019

Boxford Municipal Vulnerability Preparedness (MVP) Workshop



Hazards in Boxford

Infrastructural Feature	Vulnerability and/or Strength (V and/or S)
Lack of access (Roads, Forests)	>
Power outages (utilities, communication)	>
Centralized shelter	>
Municipal infrastructure (repeaters, generators)	S
Roads south of Fish Brook	>
Masco	>
Dams	>
Private wells	>
Electric distribution	>
Transportation (roads, culverts, bridges)	V/S
Natural gas distribution	V/S
Stormwater	>
December 13, 2018 Boxford Municipal Vulnerability Preparedness (MVP) Workshop	s (MVP) Workshop

April 2019

Ч

ſ

2

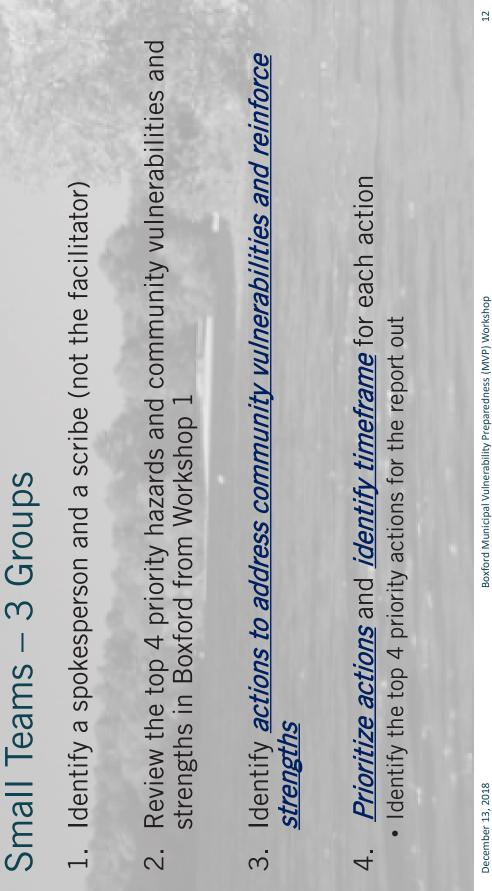
Vulnerabilities and Strengths in Boxford

Strength (V and/or S)
V/S
V/S
>
>
>
V/S
V/S
V/S
V/S
S

Boxford Municipal Vulnerability Preparedness (MVP) Workshop

10

December 13, 2018



rgencyonsExample TironsExample Tird terms• Current prd terms• Current prling• Ensuring eare updateare updateshort-term• Elevating abridge arebridge are	Jrgency	Prioritization ConsiderationsExample Timeframes• Funding availability and terms• Current projects to reduce flooding is an <i>ongoing (O)</i> action• Agreement on outstanding impacts from recent hazard events• Current projects to reduce flooding is an <i>ongoing (O)</i> action• Necessity for advancing• Example Timeframes flooding is an <i>ongoing (O)</i> action are updated annually is a <i>short-term (S)</i> action	Ionger-term outcomes • Elevating a road or replacing a coad or replacing a coad or replacing a coad or replacing a bridge are long-term (L) actions bridge are long-term (L) actions bridge are long-term (L) actions contribution towards meeting existing local/regional planning objectives • Elevating a road or replacing a bridge are long-term (L) actions
---	---------	---	---

April 2019





Summary of Findings

- Review the top actions identified by all of the small groups
- Place your dots next to the actions you feel are the highest priority for Boxford

December 13, 2018


Boxford Municipal Vulnerability Preparedness (MVP) Workshop

62

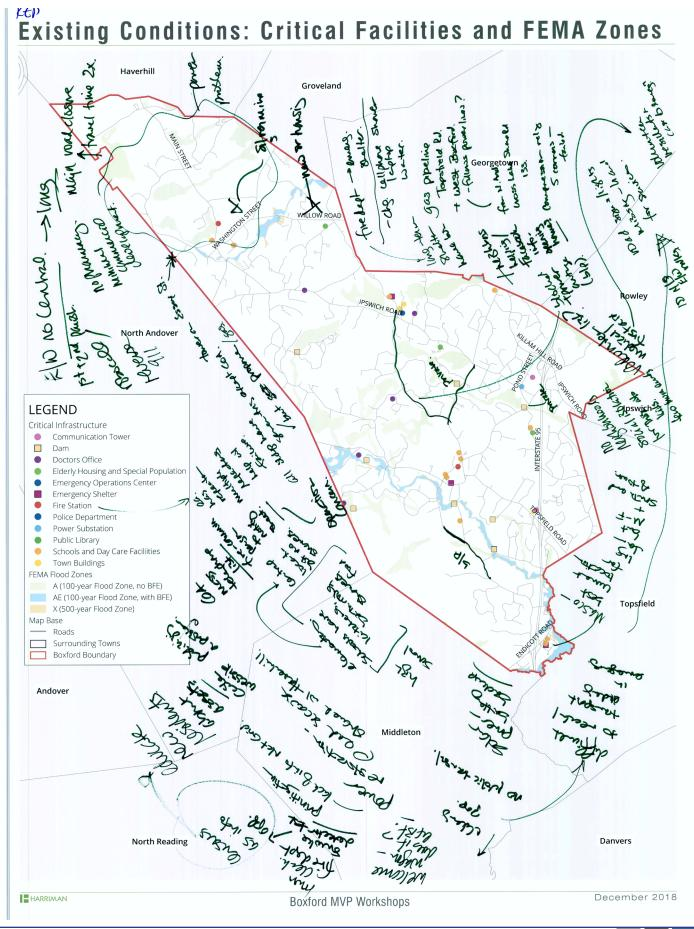
Next Steps

- Develop Master Risk Matrix and MVP Findings Report
 - MVP Listening Session
- Become an MVP Community
- Pursue funding for priorities and projects
- Monitor and update goals

December 13, 2018

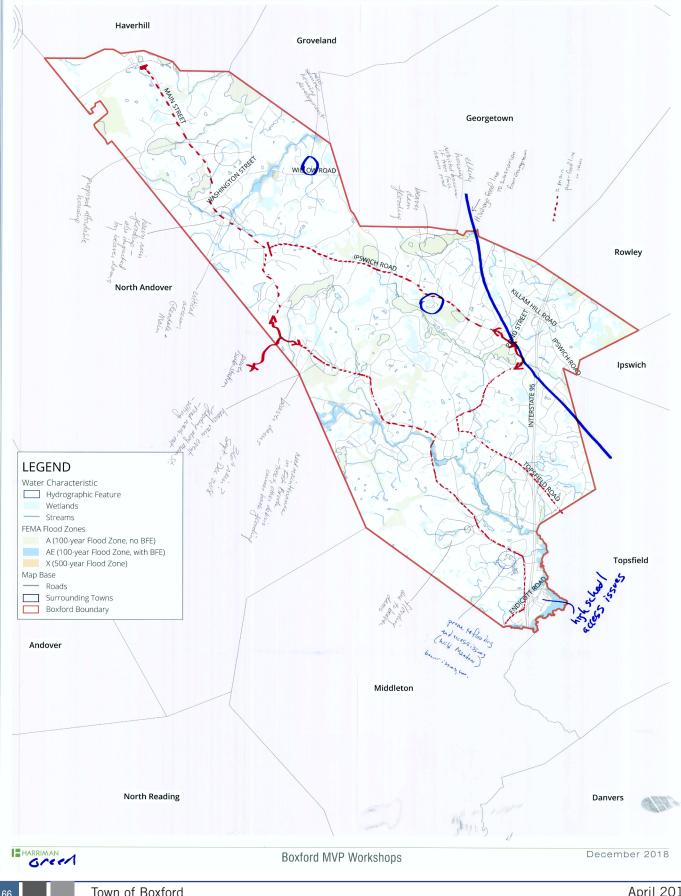


APPENDIX C: COMMUNITY RESILIENCE BUILDING WORKSHOP PARTICIPATORY MAPPING

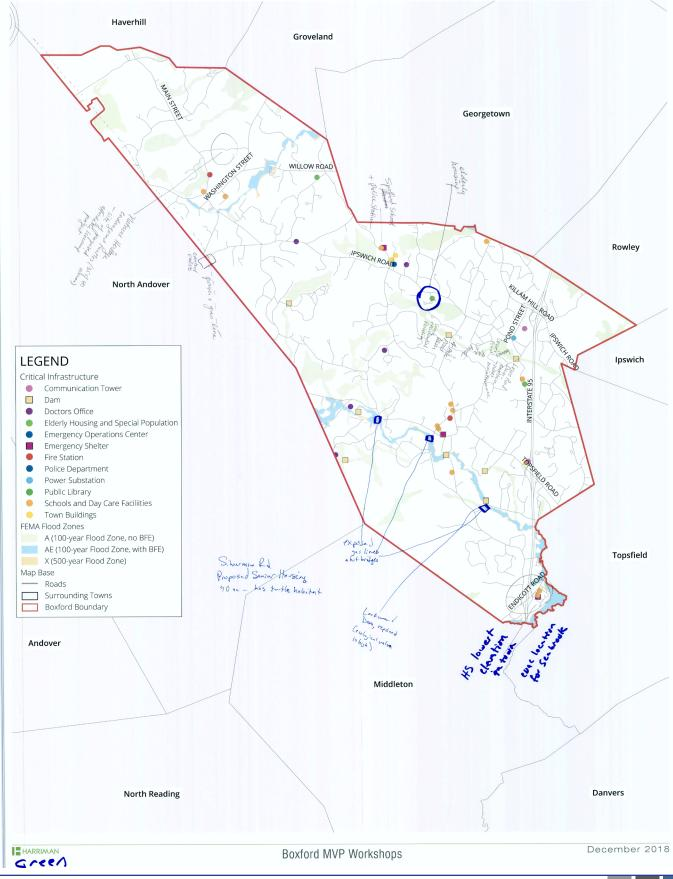


Summary of Findings

Existing Conditions: Water, Wetlands, and FEMA Zones

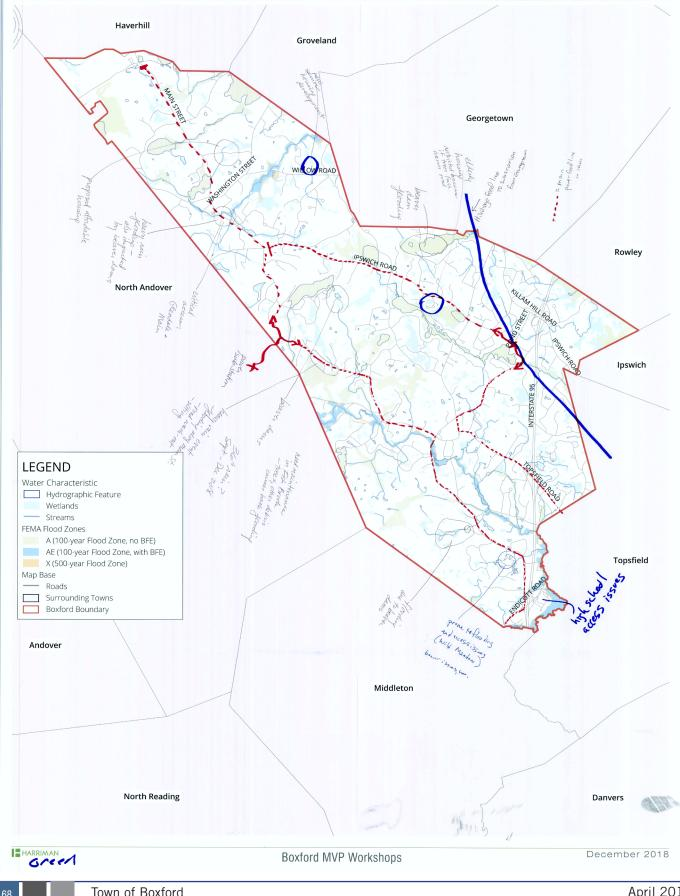


Existing Conditions: Critical Facilities and FEMA Zones

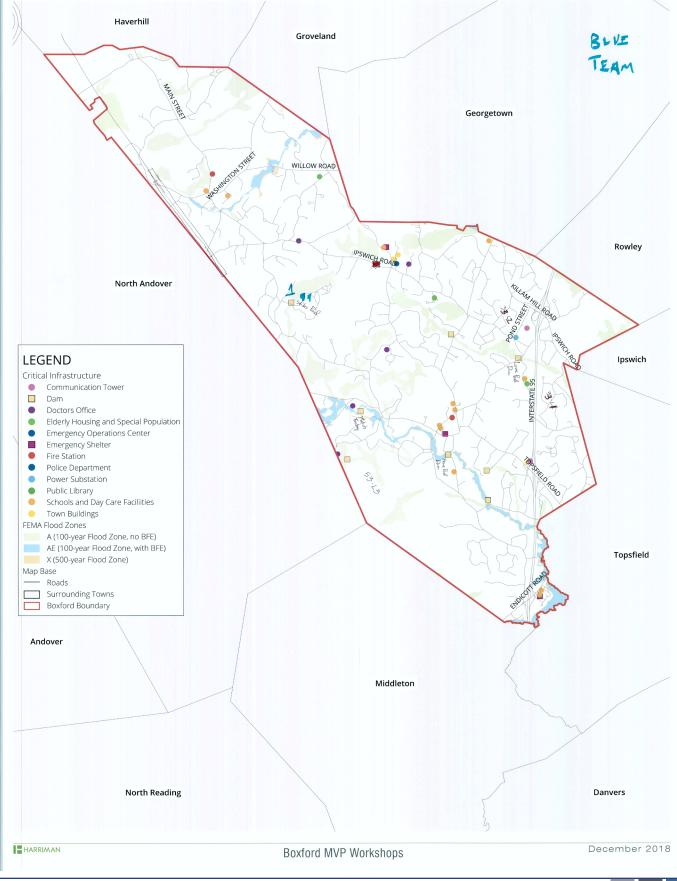


Summary of Findings

Existing Conditions: Water, Wetlands, and FEMA Zones

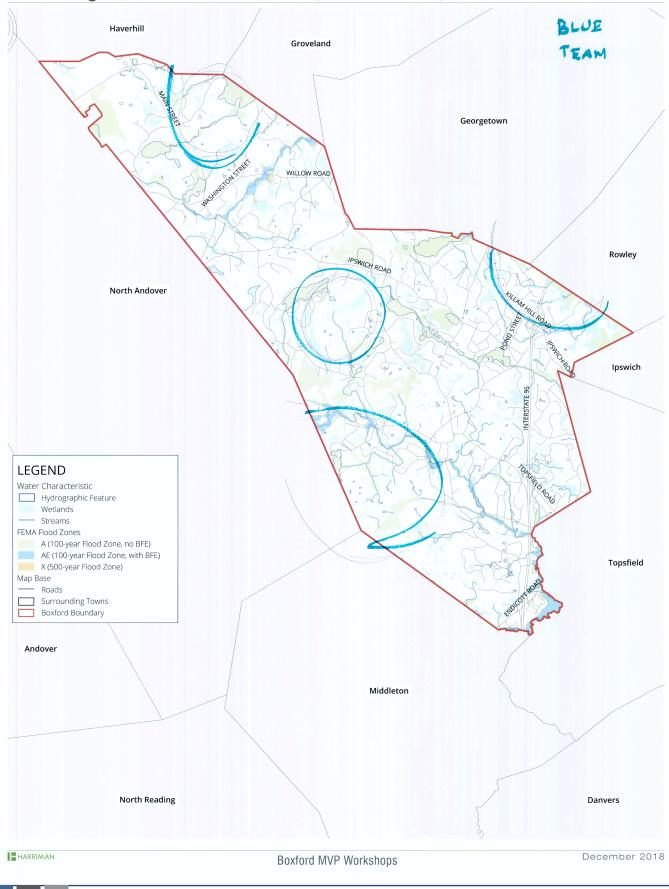


Existing Conditions: Critical Facilities and FEMA Zones



Summary of Findings

Existing Conditions: Water, Wetlands, and FEMA Zones



APPENDIX D: BOXFORD COMMUNITY RESILIENCE BUILDING WORKSHOP MATRICES AND TOP PRIORITY ACTIONS

	Community Resilience Building Risk Matrix 🛛 🛃			www.Commun	www.CommunityResilienceBuilding.org	uilding.o	50 50
		Top Priority Hazard	Fop Priority Hazards (tornado, floods, wildfire, hurricanes, earthquake, drought, sea level rise, heat wave, etc.)	e, hurricanes, earthqua	ake, drought, sea level	rise, heat wa	/e, etc.)
$\underline{\mathbf{H}} - \underline{\mathbf{M}} - \underline{\mathbf{L}}$ priority for action over the <u>Short</u> or <u>L</u> ong term (and <u>O</u> ngoing) $\underline{\mathbf{V}} = \mathbf{V}$ ulnerability $\underline{\mathbf{S}} = $ Strength	<u>O</u> ngoing)	FLODING	MAJOC	Deavent/	144ASIVE		Time Short Long
Features Locat	Location Ownership V or S	_	STORMS	HEAT	SECIES	<u>л-ш</u> -п	<u>O</u> ngoing
Infrastructural							
Lich of Access (Rids Breash)	ي الإن	1. 1.D HAL STOLD.	"ACTION PLAN	F'N PROBLEMS (1	(ILUNERT BRIDGE)		J C
	111/		TURE MANT			+	05-
+ OWER CUTAS (MI former)	pnvate	PIALUATE : LOCK	LIONS + FACILITIES	LEOL SHELFER			
Contralized Shelfer	vina		CONTROL	1		N	
MUNICIPAL INFRA (repeaters genduction)	ma (Sparke (EATTRE)				¥.	15
Dans	Javale	TIN ID + BIALUATE	(aldition)			_	
Physics service twells	ARNAG	SN					
	-	A RCHACE A	ENCO I				
COMMINICATION asome we mades.	1 sileud	V 7 Thursday	S EVALUATION OF	MPACT			
	14 21 PHIC + /	- RESOLUTION	5	Otha Communities			
Antipalis in a manual the light	ě	V/9 -15 WIMANA	people homes said with	the much to the	a a a b	-	\bigcirc
Lack at R. Shir Trai B.L		V Add'I COA Bruis		~		×	5
Inact of Moustoner Burlies Storls		V server your driver volice		Y			
Voluntee - Juven		V/S Staff sultur		1		M H	05
		TTAINED /	٧6-	1		-	•
Clar water	and have	NEAD THAT AND STA	-4%			W	7 6
For Bonds-chu Flood	Haby	5/1		Raplace wil tark		1	L O
AA	15 th	V cluster zchille	P Could A Dark.	(Una		V	P
D-3a.se. Jee	11	V TENCAT	and annual	N17 14.001	Cpt. 14 - 14 Spr.		S
1	Nat	N/S MESS	4626	(trainsome	Camps in 84046	+	Sub
Harrist for + Paun	potr.						

	Green Team									
	Community Resilience Building Risk Matrix	kisk Matri					www.Commur	www.CommunityResilienceBuilding.org	uilding.	Drg
	H M I weight for action arothe Chart or Long to	iond Duci m	124		Top Priority Hazards (tornado, floods, wildfire, hurricanes, earthquake, drought, sea level rise, heat wave, etc.)	tornado, floods, wildfir	e, hurricanes, earthqua	ake, drought, sea level	rise, heat w	ave, etc.)
	\mathbf{n} - \mathbf{n} - \mathbf{n} -priority tot action over the 2 not tot 2 ong certin (and 2 ingoing) $\mathbf{V} = \mathbf{V}$ uhnerability $\mathbf{S} = \mathbf{S}$ trength	וווו (מווע ע ווצטו	(g)		Drowht/Fire Wind (SE)	(NIN) (SE)	WINTLY Storms/	Floods	Priority H - M - L	I IMe Short Long
å	Features	Location	Location Ownership V or S		2 / 1 / 2		<u>ب</u> ۲		<u> - п</u> - п	<u>O</u> ngoing
Il re de	S Infrastructural			s/v	Communication - heighters Meindenmaa-Stale			Mainhur na -State	Ŧ	S
April 0	Reads South of Fish Book 4		town)	>		providine actess NGrig-cled. Delig-DAU	inc.commerchim d-cleal. Delvis-DPW			
	Min Street and New losuich (151 Bracks	L	town)	>				clear debris (trees, ele) Mildarre - Carcon	+	Carlono
Srowell State	Marka (lourshara)	SE Bantari	Allow Sistick VS	* *	7			End mut / hund by the St.	W	\sim
N	aid Dams	4 mil Pont	2) touroure	>	under of sought there of a street	outsiden townerster	regional part	urs Streems commune Alon maintenne	Ħ	C
Kenny	· Uulls	thoughout	Private	>	communication of water States Public adjundent - consurrable		buork w/adute re: salt an podentral communication at i	45 Proventing	J/w	0
Powe Shall	her Culurts	Color - Parts	Public	√/>				reparaut	ų	0
	Societal	the work of	New	2		himmed home adapted	(Satur (Salar, a l'a la),	work w/N.Crither not	in they ward t	Q
2. 1. 1.	Area galle	SERNA	A pristed and	*						
ne.	[4-mile Villige (Sr. Housing) when		private	s/v		(
		Litter Sul	prinche		•	ryuna intolokuning far raw	with a service s	4	Ŧ	0
	Silve mine BL 22 Aner					•				Ð
	Isolated populations	throughout	Anute	2		communication update listings	أدارهم		+	0
	Communication System	throughout		\$ 5/1	and reighter hulpher marcher	Swyran (man) my bus o	2 m Pa		H	0
	Environmental									
		throughout Lake shore reason	- pulliphermen V 5	5 1	the primine braintern	herdwoods encouraged NGN'd, community edu	eri puindunne		Ħ	0
	Bowers		publicy when	51 N	•			bour derive	W	0
				>	yick huter - effectiveness?				W	7
	a limitadas Aprentos	N. M. M.		٧IS	Continue	i chrownogencies to t	albin Contrad - had	والمعناو	٦	O
	HARRIMAN			BOX	BOXFORD MVP WORKSHOPS	S			DECE	DECEMBER 2018

73

www.CommunityResilienceBuilding.org	(tornado, floods, wildfire, hurricanes, earthquake, drought, sea level rise, heat wa	VERY LOW RUCK	Jr and H 1/3/54		~	WERE DEPENDENT OUR LENG ARIE ARIES TO CATION REDUCTION FOR THE FORMER AND THE PARENT AND THE PAR	Web	CULYER JARASTAWETURE			HW24	E OUTREACH	H Comment						RA- OUTTREES PARTENTIELY BAUCATION		
guilaing	/el rise, heat w Priority H - M - L		I	T	- 5			Ŧ			-1		Ħ					-			
5	ke, drought, sea le									MEMA	FPA								ENUCATION		
	urricanes, earthqua	ENY LOW RUK-										/							EMINELY C		
	rado, floods, wildfire, h			ULVENTS) DAM	IN NONT. STAFF	HURN STATIC.	LES ALANCE BRIDGES	LYERTS / DAMY			97E.A	EACH							TREFS		
	HIGH INTENSITY	STORM EVENUS	TREE/VEG. But	1		20 20 30 30 30 30 30 30 30 30 30 30 30 30 30	Ċ.	2 2	_	NETWORK OF	Entration Murch W	VIO DATAGASE & OUTRY							ADH DANER - CUT		
	£		₽₹ >		< / >	×//>	S	>		< s >	$\sqrt{ s }$	0 (S) V	N	S	S		>	>	× >	>	
	ß	Ownership V or S	CINORID	TOWN (Town	Private/	NUGRID	Town		Private	Private	Town	Town	Pegima//	Regional/		toun I state	н	•	2	
	m (and <u>O</u> ngoin	Location	Everywhere	Breyerher		-	Ipswich I main	evenywhere		everywhere	Various lucations	subset Various	west least.	South cast	Central		town de	tour de	1 tourse	townde	
Innt wow Summa sousies furning	H-M-L priority for action over the <u>S</u> hort or <u>L</u> ong term (and <u>O</u> ngoing) $\underline{V} = V$ ulnerability $\underline{S} = S$ trength		ELECTRIC DISTRIBUTION	T PUL ROADS, CULVERTS,		PRIVATE LEUS, SEPTIC SISTEMS	TAT DISTRIBUTION	STORM WATER BASILS OFFEATING ENVIRONMENT	-2-3-12 	HOMEN WILLERARII IN		ELDERLY POPULATION	Emergency Response Systems/time	MASCO Regional SCHOOL	Health outbreak (mi-townse)	Environmental	Notal	Mosquites	cgetations (coundin	Moths (winter + gypsy)	

Top Priority Actions

	TOTAL	
TOP PRIORITY ACTIONS		
Tree mymer TOB Nat Gaile by 31/54 41 ayole	6	-
Den seister Elverten Utiter Concernation wurden Instatur Epern - ogenz	3	
Seek great of Normal Introduct grate	3	
Curvet Privated by agris produce Upgander Committy	MM	
Harriman		
TOP PRIORITY ACTIONS		
Education/ Educate Community By D'ING Construction/ Educate MAACTS TO ENVIRONMENT/ Environment Equation Community Output Community Environment Equation Community Output Community	8	-
Part almost PLEVENT FUTULE POWER Tree Must. Burg por lines TREE MAIN / JURY POWER LINES.	6	_
Lack of Accesy Gods/culvers/ ID+ FIX POINTS THAT bridges Exerting + 92 PREVENT ACCESS IN	10	
Municipal Infrastrute SUPPORT E ROBUST MUNICIPAL Concentra:/Schart. Biblic:::::::::::::::::::::::::::::::::::	9	_
Harriman		
TOP PRIORITY ACTIONS		
	4	
Cell Terver Power Butuge Mitigation (katheries, gewonder, seler, gewonder, track)	2	
Redace (continue) cultor to to increase water Aleur.	3	
Rémild fre access reads, trails		
	2	
HARRIMAN		
	2 Dece	embe

Summary of Findings

APPENDIX E: PUBLIC LISTENING SESSION NOTICE



TOWN OF BOXFORD Municipal Vulnerability Core Group 7A Spofford Road Boxford, Massachusetts 01921 Phone: (978) 887-6000 Fax: (978) 887-0758

NOTICE OF PUBLIC LISTENING SESSION – CLIMATE CHANGE

The Boxford Municipal Vulnerability Core Group and the Boxford Board of Selectmen will hold a Public Listening Session to consider comments and discussion on the draft Climate Change Action Plan for Boxford arising out Municipal Vulnerability Planning Workshops conducted in February 2019.

Said hearing will be held on Monday, April 22, 2019 at 7:00 PM in the Boxford Town Hall, Meeting Room #1, 7A Spofford Road, Boxford, MA 01921. Complete information is available for inspection during regular business hours at the Town Clerk's office as well as the Planning Office at 7A Spofford Road, Boxford, MA, Tel. 978-887-6000.

For the Core Group, Ross Povenmire

Posted on Tuesday, March 19, 2019 at 1:55pm by Robin Phelan, Town Clerk



BOARD OF SELECTMEN MONDAY, APRIL 22, 2019 Boxford Town Hall, 7A Spofford Road, Meeting Room #1, Boxford, MA 01921

- This meeting is audio and video recorded
- Posted on April 18, 2019 at 5:00pm by Susan L. Inman, Assistant Town Administrator

7:00PM ANNOUNCEMENTS

Announcements

7:03PM MEETING WITH NATIONAL GRID

- Pole Hearing for Pond Street
- Street Cut on Pond Street
- Any and all other business to come before National Grid and the Board not anticipated at the time of the posting of this agenda.

7:15PM CLIMATE CHANGE ACTION PLAN - LISTENING SESSION

- Posting Notice Listening Session on Climate Change
- Summary Presentation

7:45PM MEETING WITH DEPARTMENT OF PUBLIC WORKS DIRECTOR, John C. Dold, present

- Recognition of DPW Director by Trout Unlimited
- Signing of Arbor Day Proclamation for May 23rd
- Kelsey Road Heavy Commercial Vehicle Exclusion Study
- Any and all other business to come before the DPW Director and the Board not anticipated at the time of the posting of this agenda

8:15PM CLOSE CLIMATE CHANGE LISTENING SESSION

8:16PM REPORT OF THE TOWN ADMINISTRATOR

- Consider request for Sign Approval for Park Program
- Any other business to come before the Town Administrator and the Board of Selectmen not anticipated at the time of the posting of this agenda

8:30PM ROUTINES

- Correspondence
- Appointments
- Items for Signature
- Approval of Minutes

Sign School and Non School Warrants

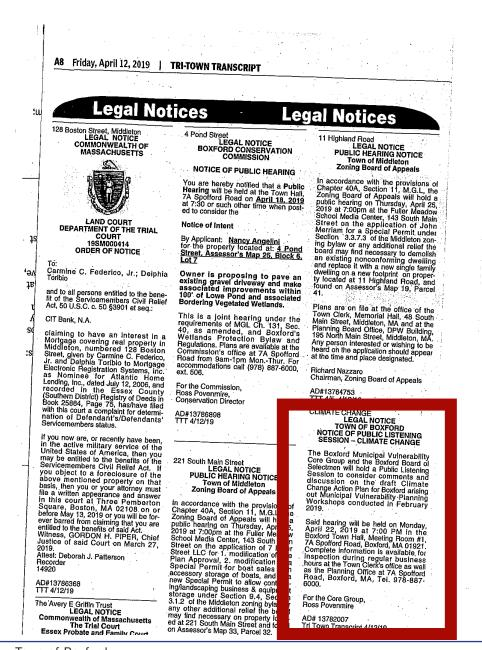
8:45PM EXECUTIVE SESSION

Strategy on Negotiations - Non-Represented Personnel

9:00PM ADJOURN

ALL TIMES ARE APPROXIMATE - AGENDA ITEMS MAY BE DISCUSSED EARLIER OR LATER THAN SCHEDULED ON THIS AGENDA. ITEMS MAY ALSO BE TAKEN OUT OF ORDER AT THE SOLE DISCRETION OF THE CHAIR

NEXT MEETING: May 6th, 2019, 7PM



Town of Boxford

SUMMARY OF COMMENTS/QUESTIONS

Q: How many people attended the workshops?

A: (Ross Povenmire) About 30 people each time.

Q: Did you work directly with the emergency preparedness committee?

A: (Ross Povenmire) Lt. Robert Hazelwood was involved from the initial stages as a member of the Core Group and throughout the workshops and document review as a part of the Emergency Preparedness committee. The intent of this MVP program is to secure further grant funding, so identified action items will be matched with applicable grants.

Q: Are many towns doing this?

A: (Ross Povenmire) Boxford and Ipswich are currently undergoing the process. There may be others starting that I'm not aware of.

A: (Karen Sawyer Conard, Executive Director of Merrimack Valley Planning Commission) Ms. Conard held up an image from the state's MVP Program website and indicated that over a third of communities appeared to have participated. She noted that Boxford was one of eight communities in the MVPC area that have participated, and that, to date, every community that has gone through the MVP process has received the "MVP Climate Community" designation.

